

Shropshire Local Plan Review

Consultation on Preferred Sites

November 2018 to January 2019 Anna Jones Senior Policy Officer

Overview



- Why are we doing a Local Plan Review?
- Timeframes and review process
- Proposed strategy for Shropshire
- Scope of current consultation
- Overview of evidence base documents
- Cross-subsidy policy
- Place Plan Area characteristics
- Proposed development strategies for Minsterley and Pontesbury
- What happens next?

- Shropshire
- Current Local Plan (Core Strategy & SAMDev Plan) provides growth to 2026, the Local Plan review will extend this to 2036
- Review is a statutory duty
- Conform with national planning policy
- Maintain a five year housing land supply & help retain local management of planning decisions

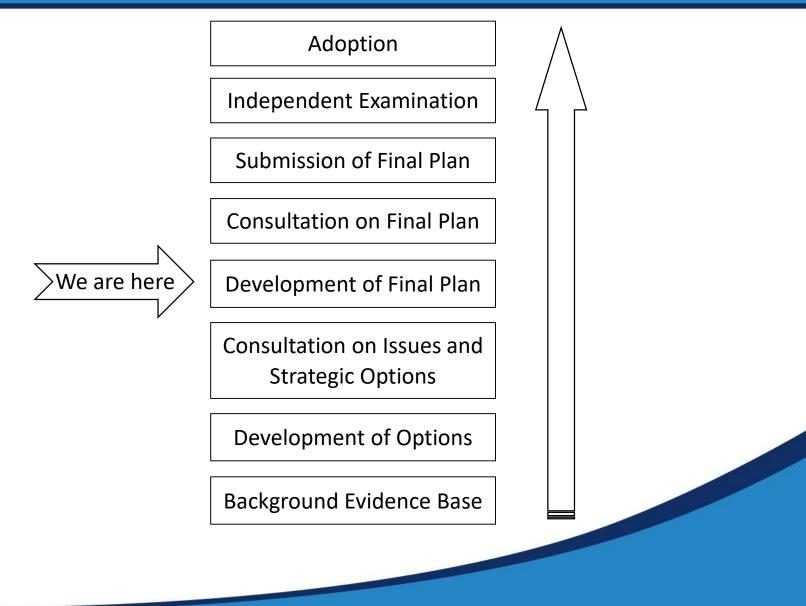
Timeframe



- Currently in the Pre-Submission consultation stages (January 2017 – October 2019)
- 'Final Plan' expected late 2019
- Independent Examination expected during 2020
- Adoption expected early 2021

Review Process





Proposed Growth - Shropshire



Key Proposals (Consulted on in October - December 2017):

- Housing growth of 28,750 dwellings (average delivery rate of 1,430 per year)
- Existing housing completions, commitments and allocations amount to around 18,500 dwellings, so the net additional housing now required is around 10,250 dwellings
- Balanced employment growth to deliver around 300 hectares of employment (around 223 hectares already committed)
- 'Urban Focused' distribution of development

Proposed Growth - Shropshire

- Shropshire
- An 'Urban Focused' distribution of development:
 - Shrewsbury around 30%
 - Principal Centres around 24.5%
 - Key Centres around 18%
 - Rural Areas around 27.5%
- Development at strategic sites such as Ironbridge Power Station and Clive Barracks, and potential new Garden Village settlements in strategic locations

Scope of Current Consultation

- Preferred hierarchy of settlements:
 - Shrewsbury
 - Principal Centres
 - Key Centres
 - Community Hubs
 - Community Clusters
- Preferred development guidelines and proposed development boundaries for Shrewsbury, Principal and Key Centres and each proposed Community Hub
- Preferred sites to deliver the preferred scale and distribution of housing and employment growth during the period to 2036
- Outlines a housing policy direction to improve the delivery of local affordable housing needs (cross-subsidy)

Shropshire

Including:

- Full Objectively Assessed Housing Need (FOAHN)
- Strategic Land Availability Assessment (SLAA)
- Site Assessments
- Hierarchy of Settlements
- Productivity Growth Forecast
- Landscape and Visual Impact Assessment
- Greenbelt Assessment / Review
- Strategic Flood Risk Assessment

Cross-Subsidy Exception Sites

- Shropshire
- Delivering affordable housing is challenged by:
 - Land availability
 - Funding / economics of development
 - Public perception
 - Willingness of landowner
- Cross-subsidy is a mechanism to deliver more affordable housing, by allowing an element of low cost or open market on exception sites
- Potential delivery by Registered Providers, community led schemes, small scale developers, local housing company

Minsterley and Pontesbury Place Plan Area



- Minsterley and Pontesbury currently a joint Key Centre - proposed as individual Community Hubs in Settlement Hierarchy
- Numerous smaller settlements (e.g. Cruckton, Plealey, Asterley, Habberley) - none are Community Cluster settlements and countryside policies apply.
- Settlements can opt-in as Community Clusters
- Hanwood Community Hub adjoins the Place Plan area. Development to serve Hanwood was previously addressed by a SAMDev site allocation in Pontesbury Parish. No additional allocations for Hanwood are currently proposed.

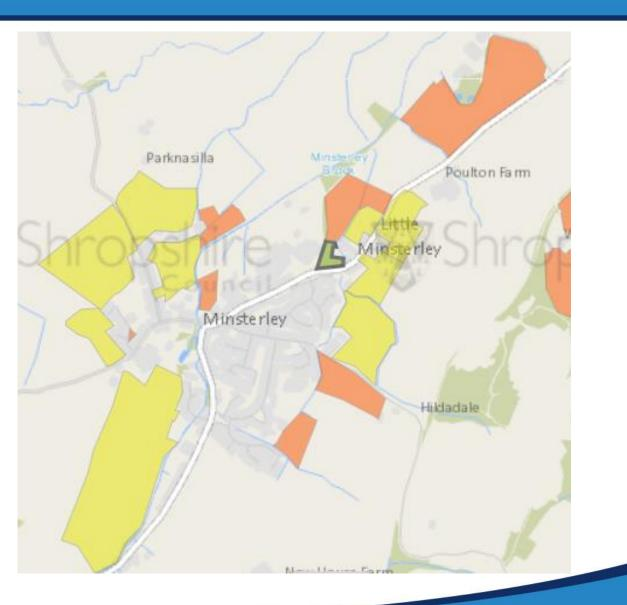
Residential Requirements	Number of Dwellings
Preferred dwelling guideline 2016-2036	155
Dwellings completed in 2016-17	24
Dwellings committed as at 31 st March 2017	89
Remaining dwelling requirement to be identified	42
Dwellings to be allocated	20
Balance/Windfall allowance*	22

Shropshire

*Local Plan policies will allow flexibility for appropriate windfall, rural exception and cross-subsidy development.

Minsterley Promoted Sites

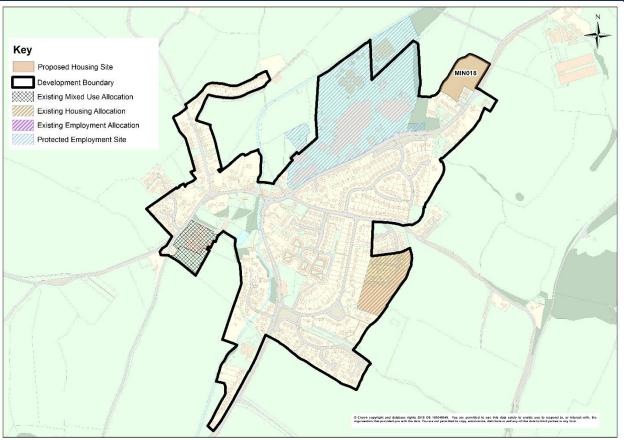




Legend



Minsterley – Preferred Strategy



MIN018- Land off A488, identified as preferred site

Shropshire

- Approximate capacity 20 dwellings on 1.1.ha
- Development and access restricted to land outside area of flood risk
- Traffic calming & pedestrian access improvements required

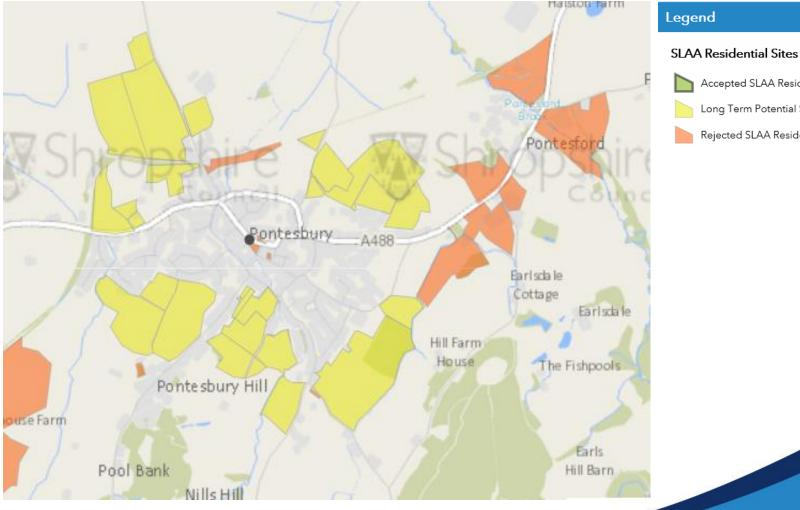


hropshire

*Local Plan policies will allow flexibility for appropriate windfall, rural exception and cross-subsidy development.

Pontesbury Promoted Sites

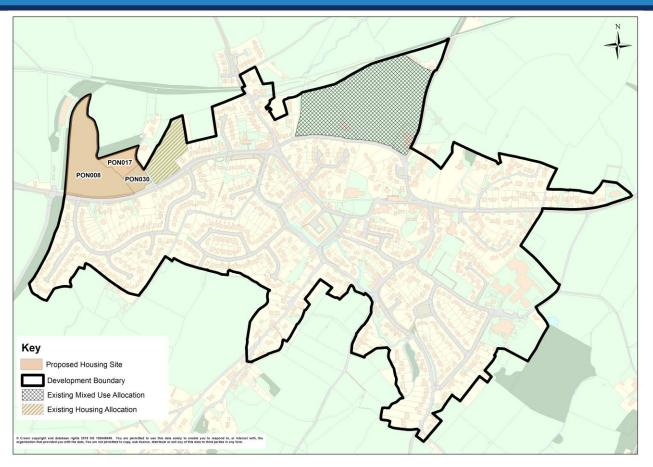
Shropshire



Accepted SLAA Residential Sites

- Long Term Potential SLAA Residential Sites
- **Rejected SLAA Residential Sites**

Pontesbury – Preferred Strategy



PON008,PON017 & PON030 Minsterley Road, identified as preferred site Approximate capacity 40 dwellings on 2.7.ha

hropshire

- Design and layout to reflect flood risk, topography, trees, hedgerows, ecological interest as informed by relevant studies
- Improved site access required with consideration to potential to deliver roundabout

Strategic Sites

- Shropshire
- In addition to planned growth in existing towns, several new planned settlements have been proposed as part of the Local Plan Review at:
 - Ironbridge Power Station
 - Clive Barracks, Tern Hill
 - North of RAF Cosford at M54 junction 3
- Potential to deliver additional strategic employment and housing growth as planned communities or 'Garden Villages', including e.g. new health and education infrastructure
- Separate consultation on these proposals in late Spring 2019

Consultation

Shropshire

- Cabinet agreed the document for consultation on 7th November 2018
- Consultation to run between 29th November 2018 and 31st January 2019
- Various Place Plan Area meetings Shrewsbury South Rural Meeting to be held 7pm on 24th January 2018 at The Guildhall, Frankwell, Shrewsbury
- Full consultation document and questionnaire, together with Place Plan Area specific document and sub-questionnaires available on the Shropshire Council website <u>https://shropshire.gov.uk/get-involved/local-plan-</u> review-preferred-sites-consultation/



- Consultation on 'strategic sites' (e.g. Ironbridge Power Station) late Spring 2019;
- Formal consultation on full draft late 2019;
- Outstanding objections will be considered by an independent planning inspector as part of the formal 'Examination' of the Plan during 2020

End of presentation



Q & A