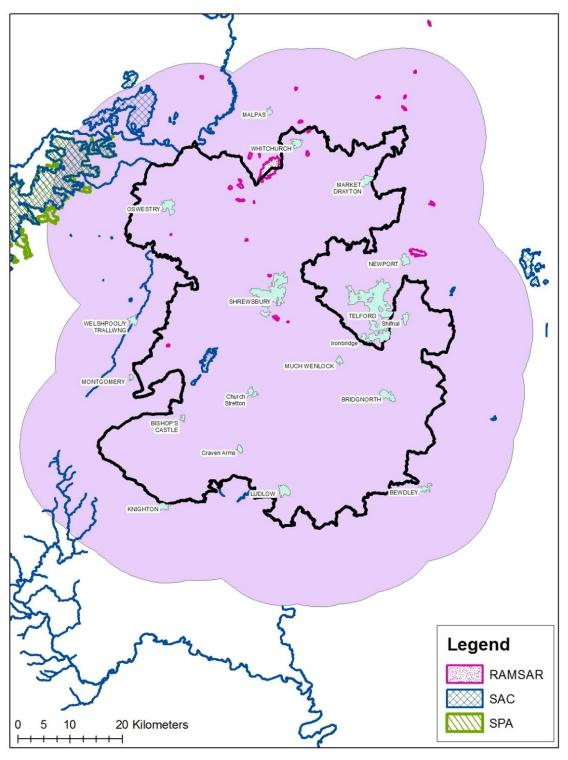
Appendix 1: Maps of international sites considered in this report

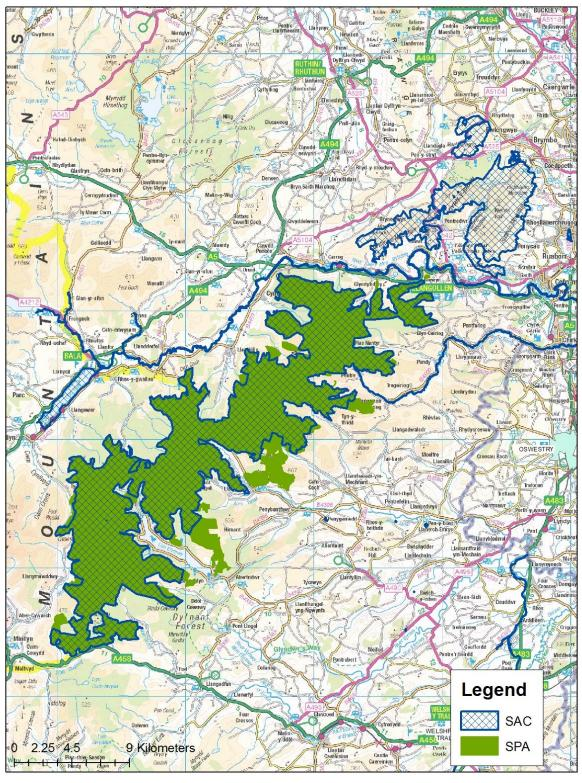
Map 1 International sites and 15km buffer around Shropshire County boundary




Internationally Designated Sites within 15km of Shropshire



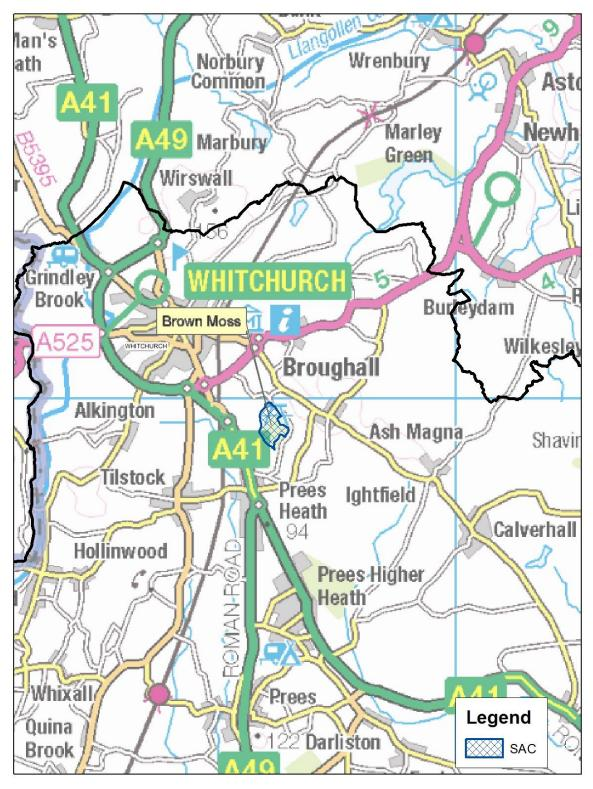
Map 2 Berwyn SPA and Berwyn and South Clwyd Mountain SAC



Berwyn SPA and Berwyn and South Clwyd Mountains SAC



Map 3 Brown Moss SAC

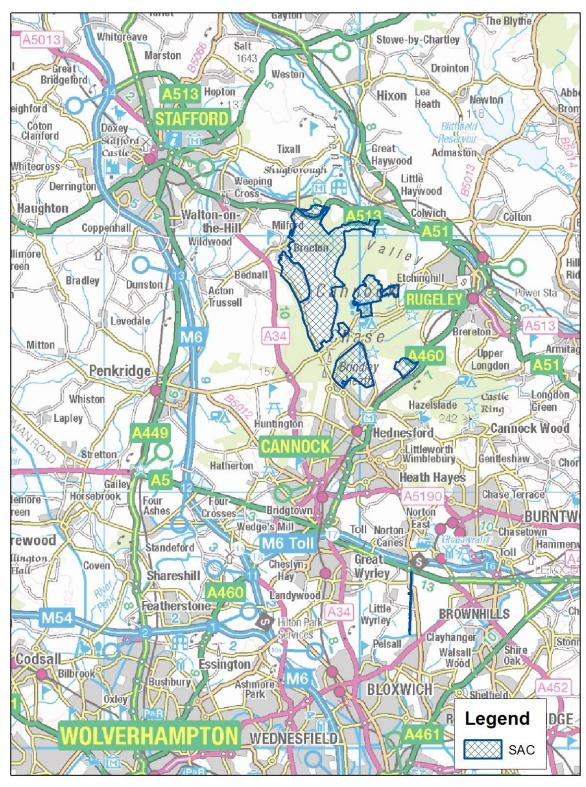


Brown Moss SAC




0 0.5 1 2 Kilometers

Map 4 Cannock Chase SAC

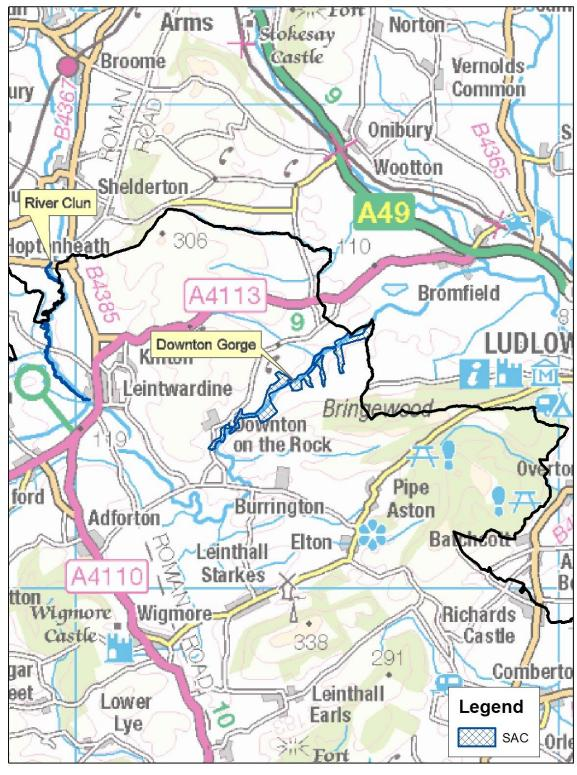


Cannock Chase SAC





Map 5 Downton Gorge SAC

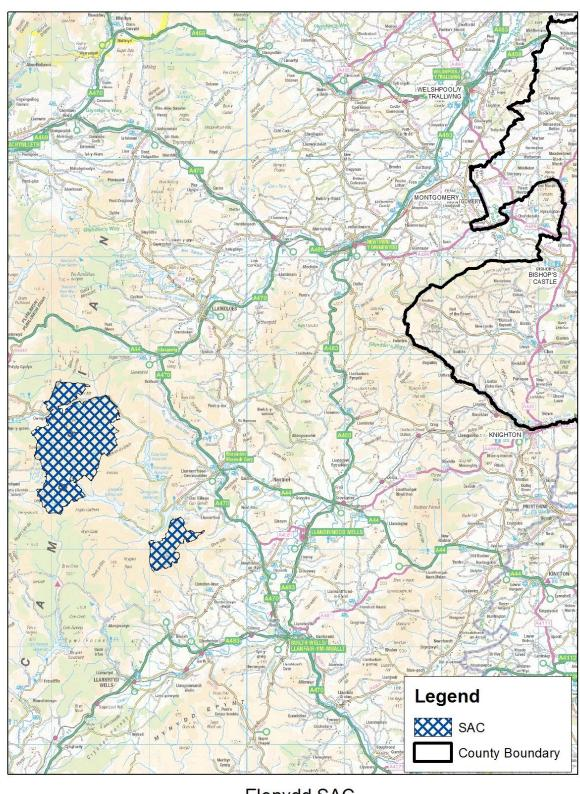


Downton Gorge SAC



0 0.5 1 2 Kilometers

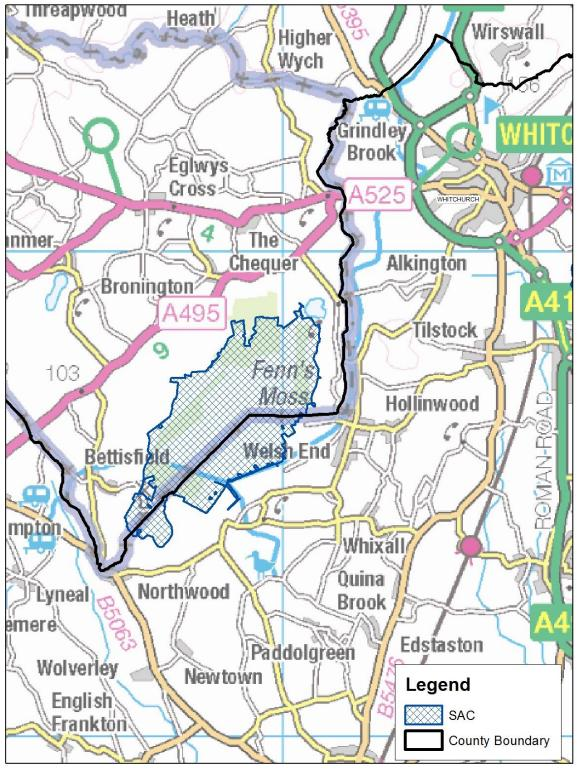
Map 6 Elenydd SAC



Elenydd SAC



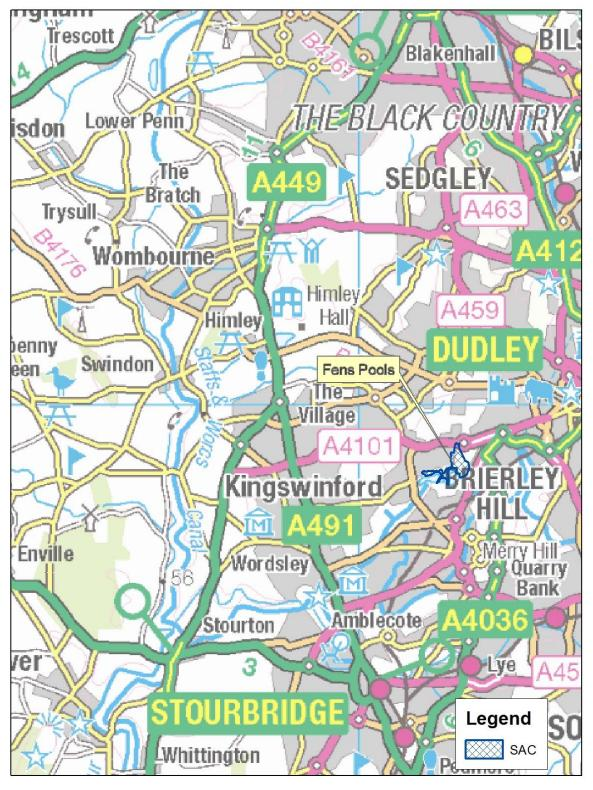
Map 7 Fenn's, Whixall, Bettisfield, Wem and Cadney Mosses SAC



Fenn's, Whixall, Bettisfield, Wem and Cadney Mosses SAC



Map 8 Fens Pools SAC

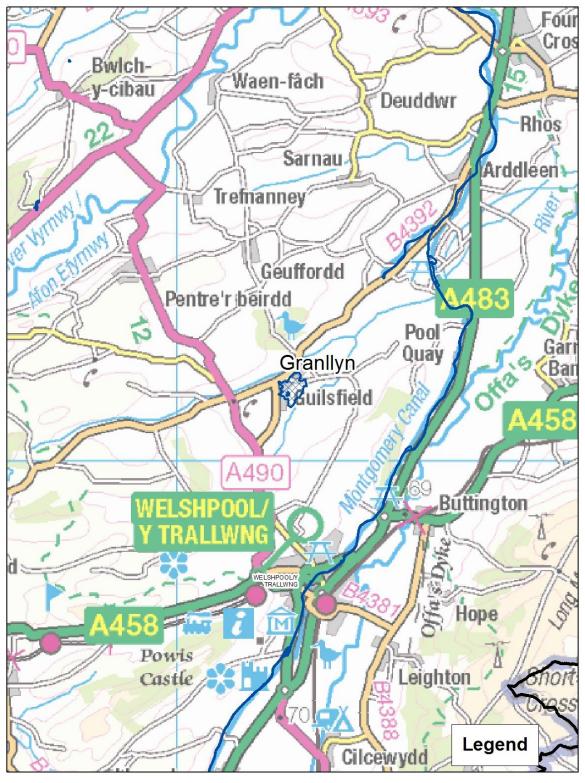


Fens Pools SAC




0 0.5 1 2 Kilometers

Map 9 Granllyn SAC

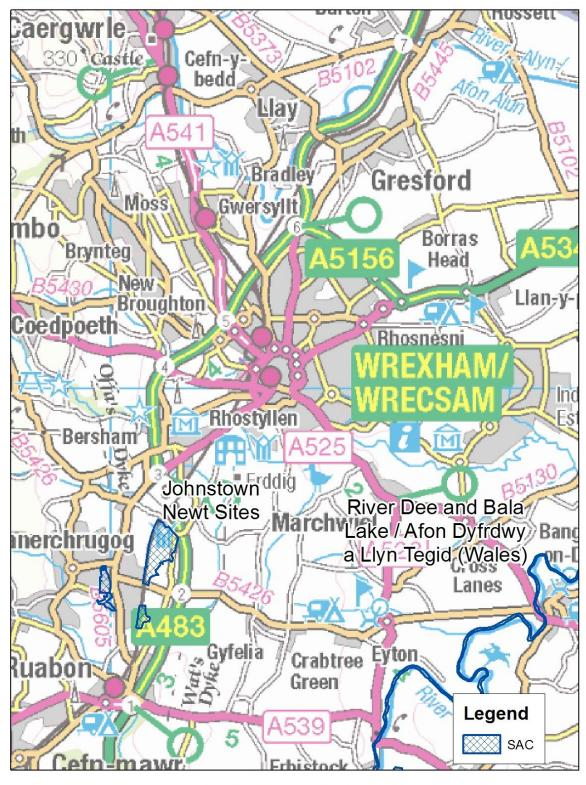


Granllyn SAC



0 0.5 1 2 Kilometers

Map 10 Johnstown Newt Sites SAC

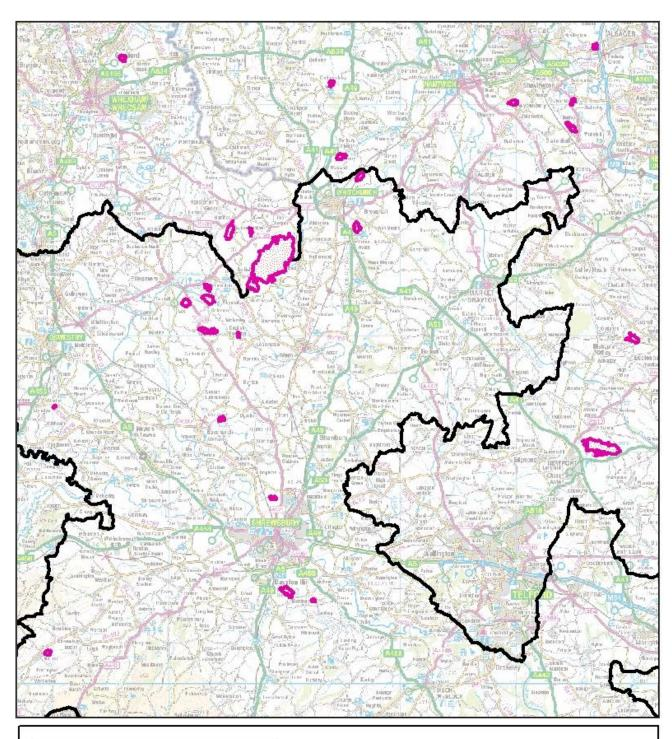


Johnstown Newt Sites SAC



0 0.5 1 2 Kilometers

Map 11 Midland Meres and Mosses Ramsar Phases 1 and 2





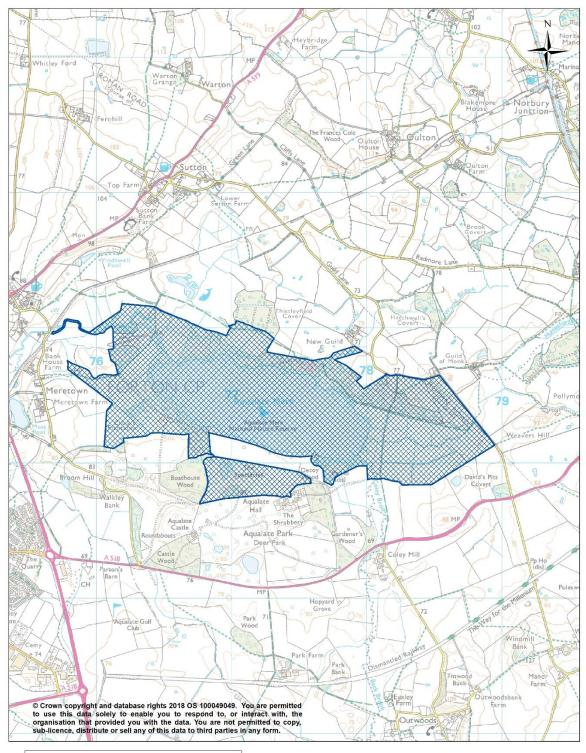
(c) Crown copyright. All rights reserved. Shropshire CC 100019801, 2009 Midland Meres & Mosses Ramsar Phase 1 & Phase 2

Development Services The Shirehall, Abbey Foregate Shrewsbury, Shropshire, SY2 6ND

Scale: 1:268,390



Map 12 Aqualate Mere Ramsar site

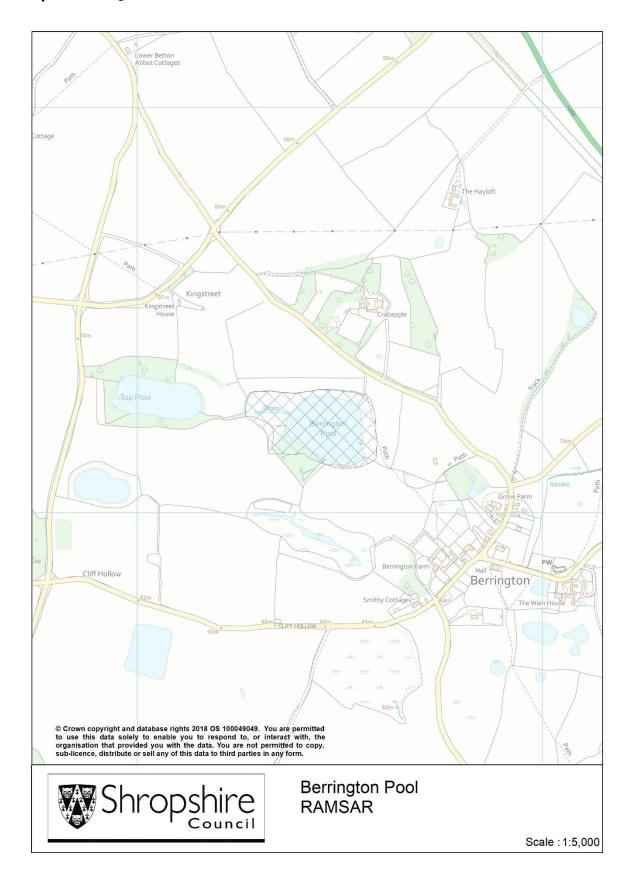




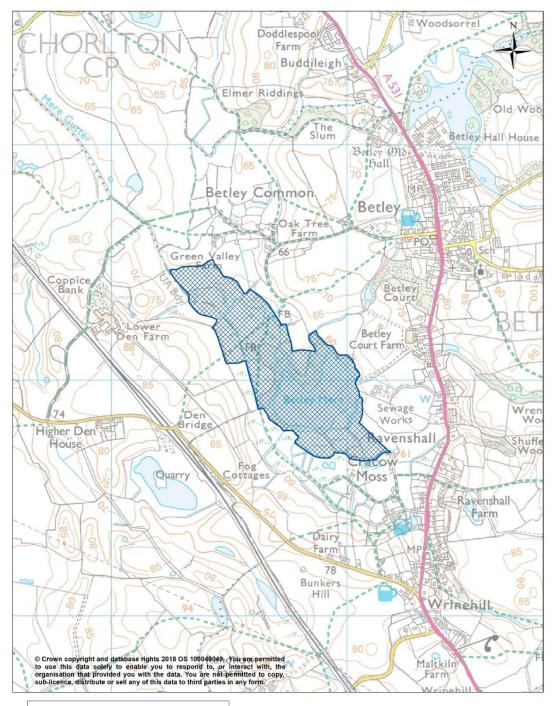
Aqualate Mere SSSI

Scale: 1:15,000

Map 13 Berrington Pool Ramsar site



Map 14 Betley Moss Ramsar site

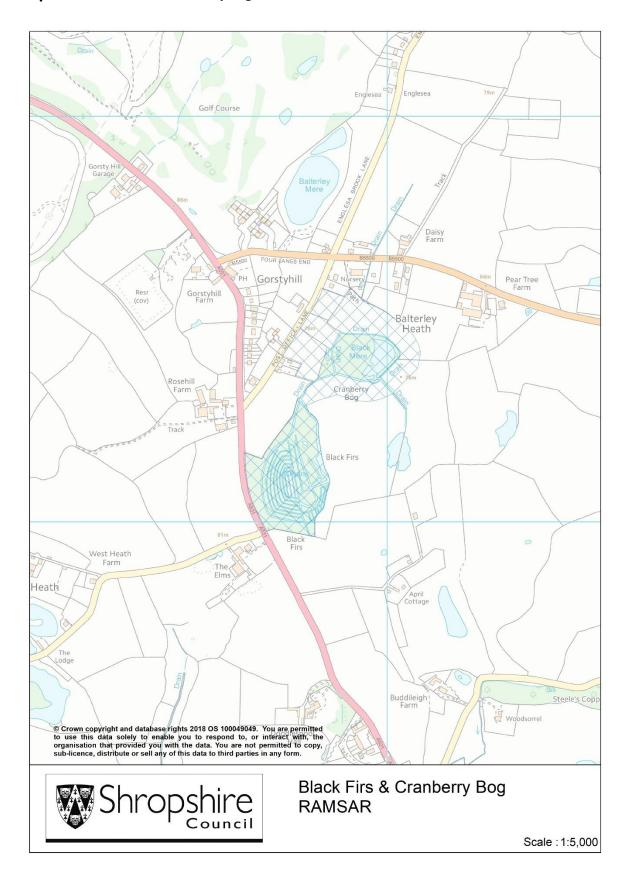




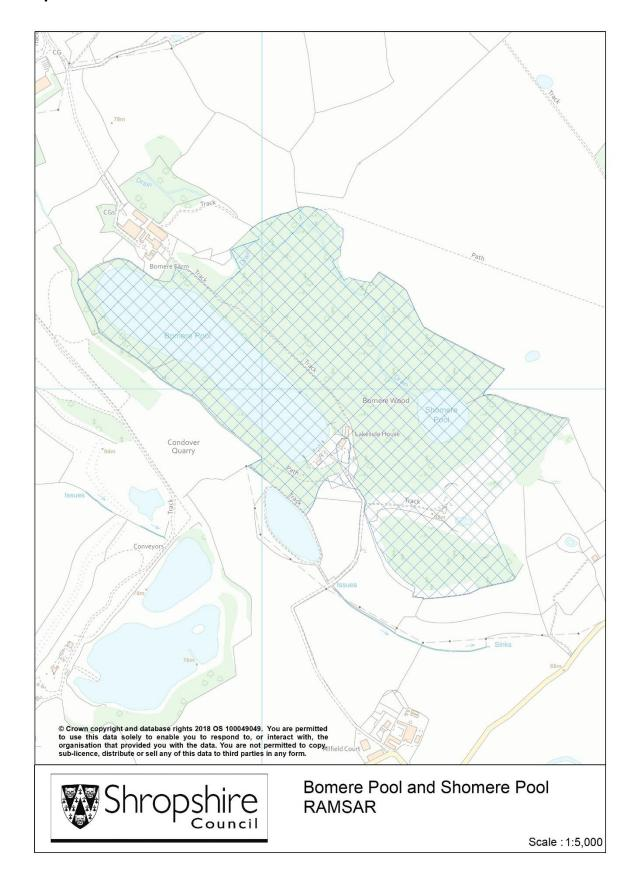
Betley Mere SSSI

Scale: 1:8,000

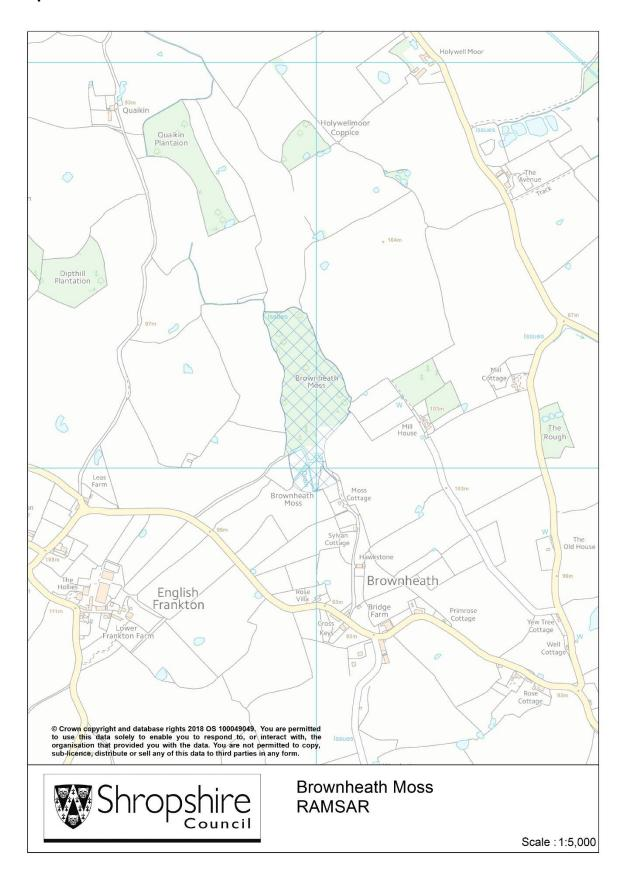
Map 15 Black Firs and Cranberry Bog Ramsar site



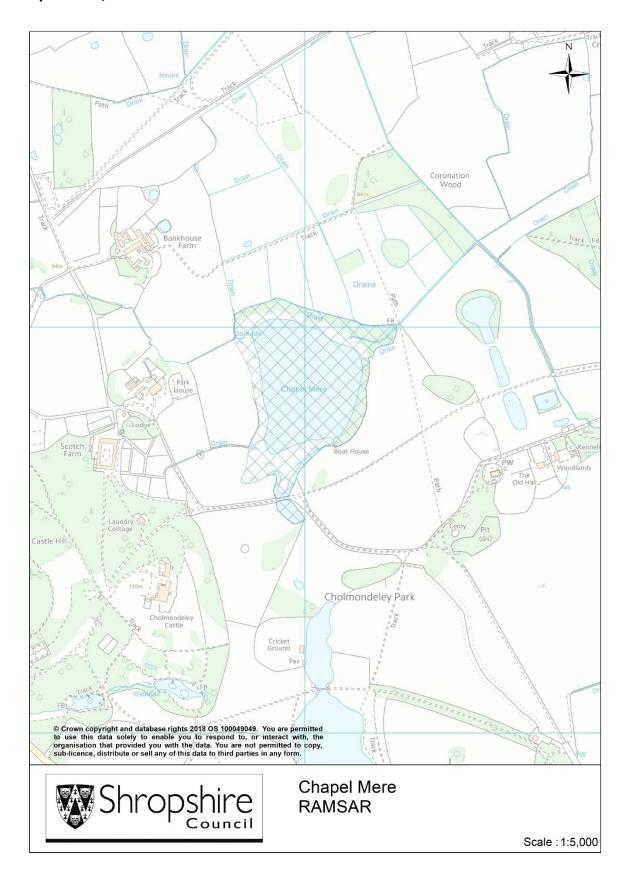
Map 16 Bomere and Shomere Pools Ramsar site



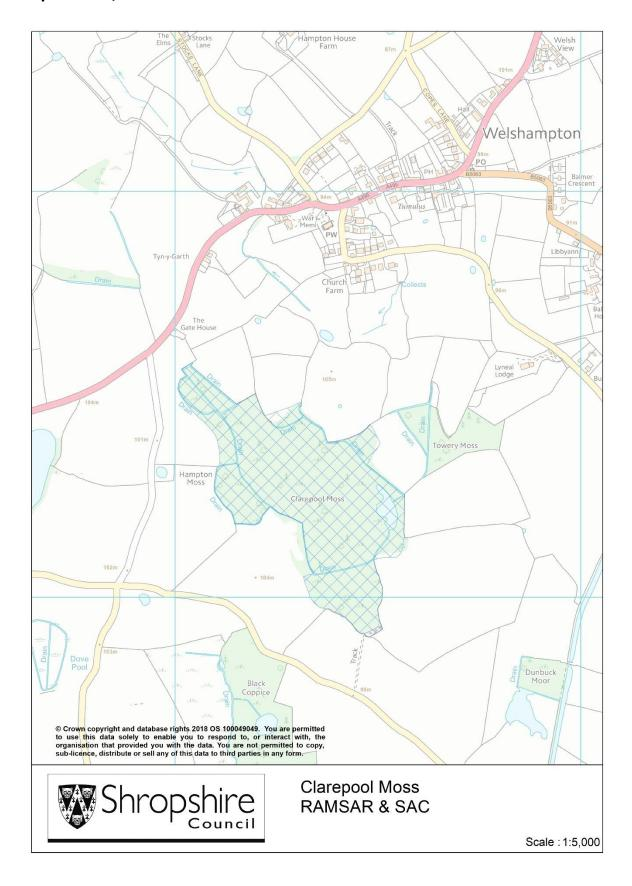
Map 17 Brownheath Moss Ramsar site



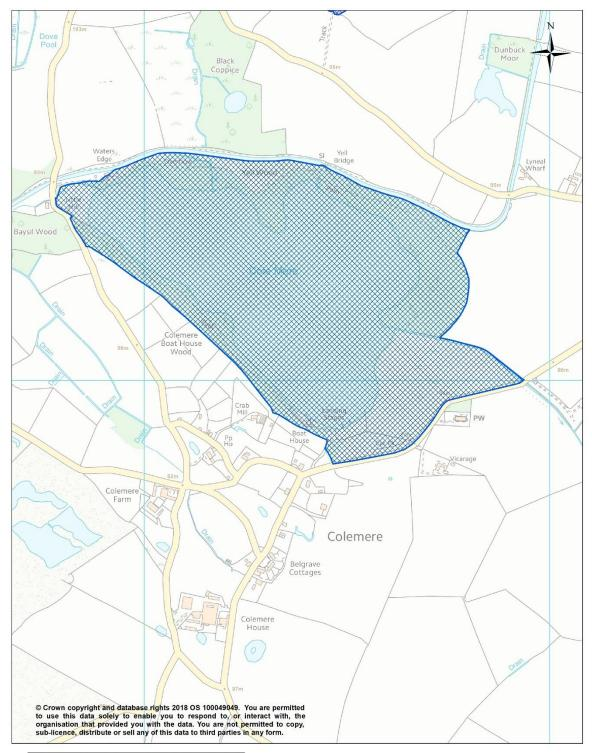
Map 18 Chapel Mere Ramsar site



Map 19 Clarepool Moss Ramsar site



Map 20 Cole Mere Ramsar site

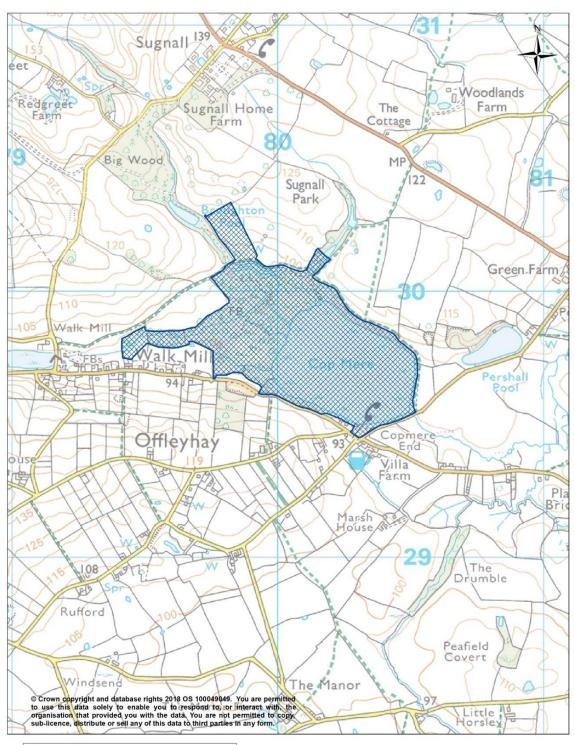




Cole Mere SSSI

Scale: 1:5,000

Map 21 Cop Mere Ramsar site

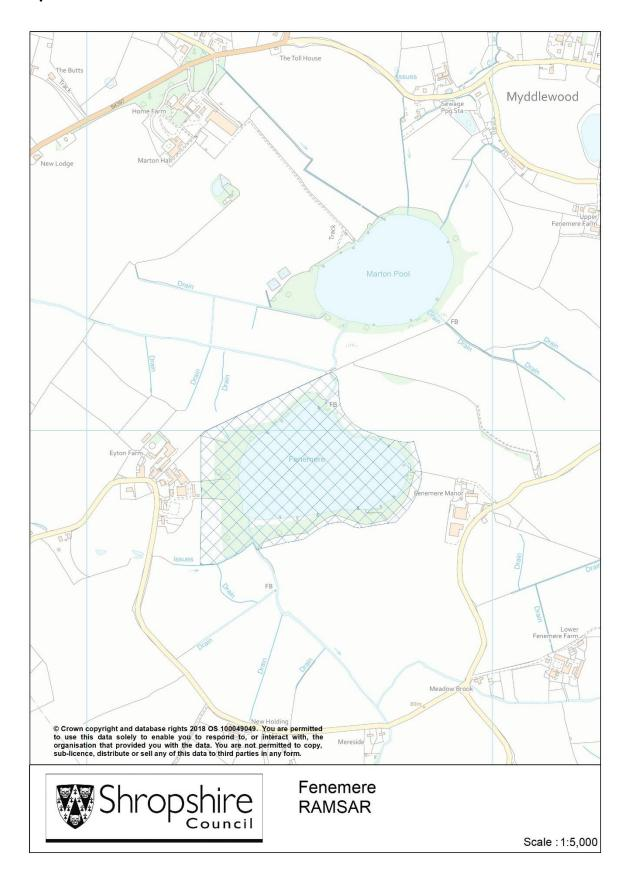




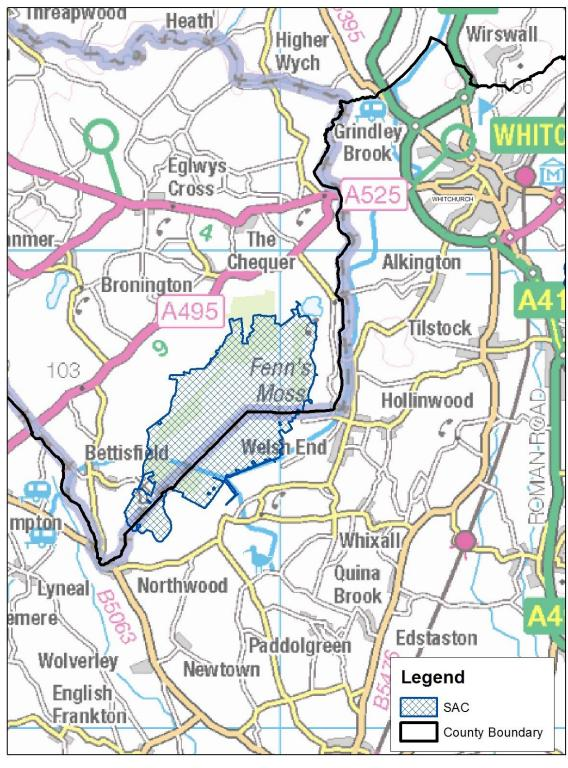
Cop Mere SSSI

Scale: 1:7,500

Map 22 Fenemere Ramsar site



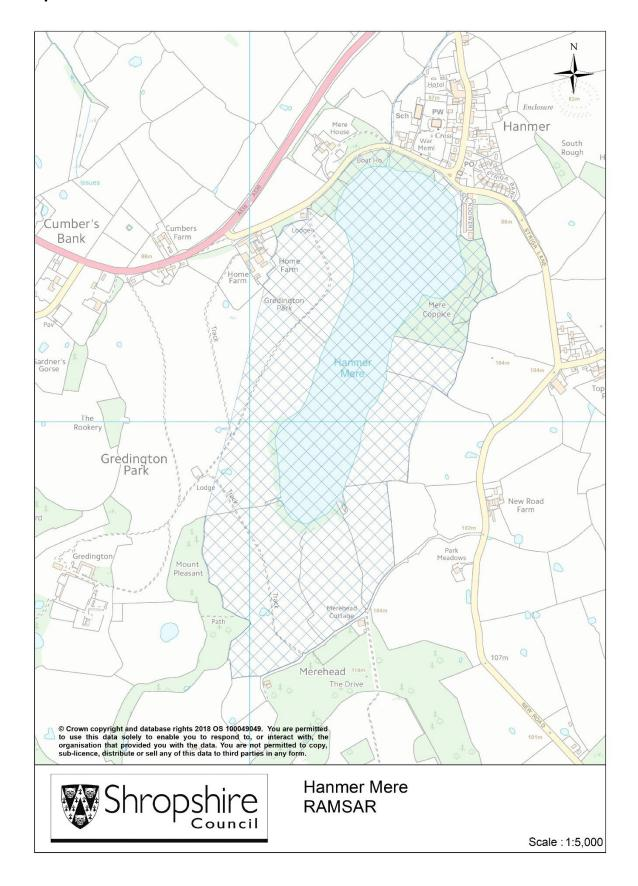
Map 23 Fenn's, Whixall, Bettisfield and Wem Mosses SAC/Ramsar site



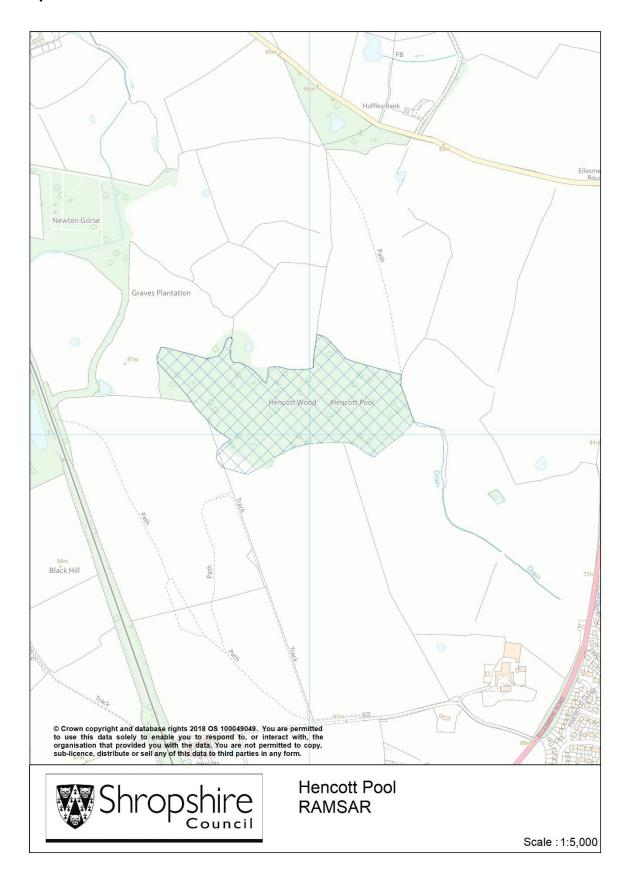
Fenn's, Whixall, Bettisfield, Wem and Cadney Mosses SAC



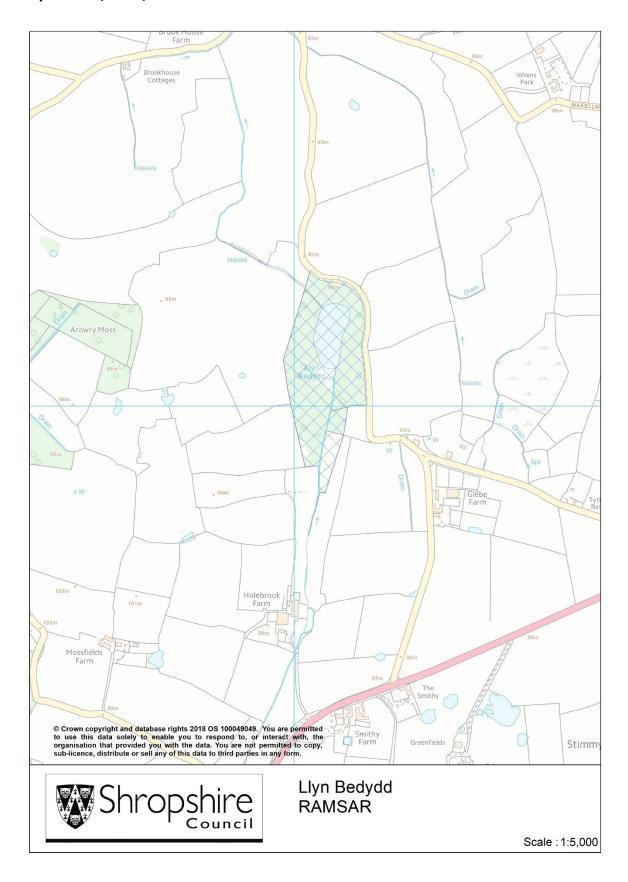
Map 24 — Hanmer Mere Ramsar site



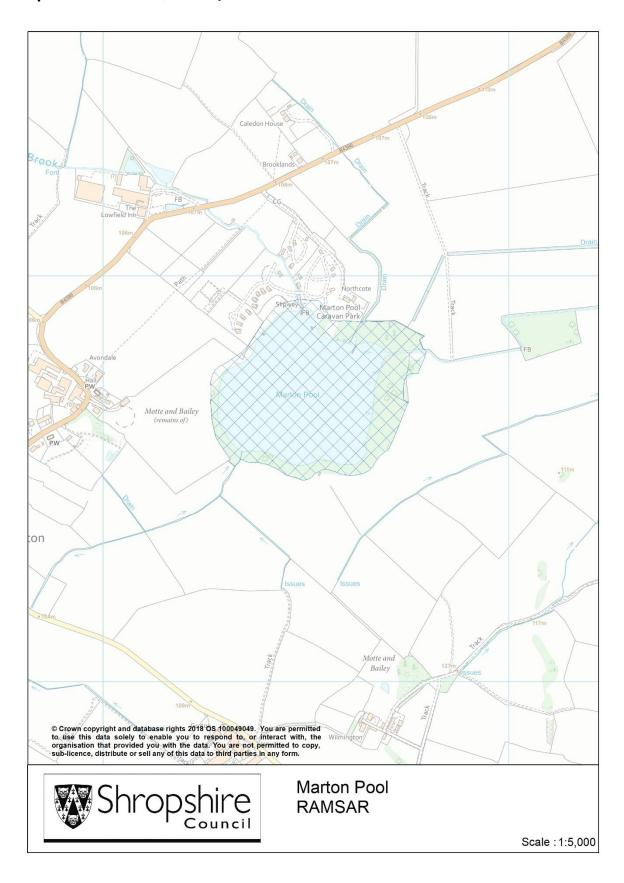
Map 25 — Hencott Pool Ramsar site



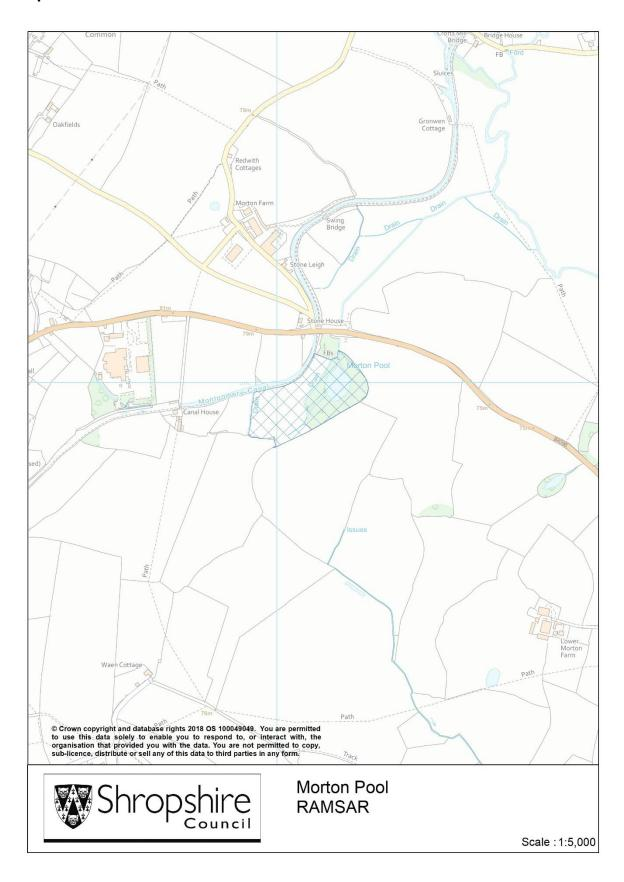
Map 26 - Llyn Bedydd Ramsar site



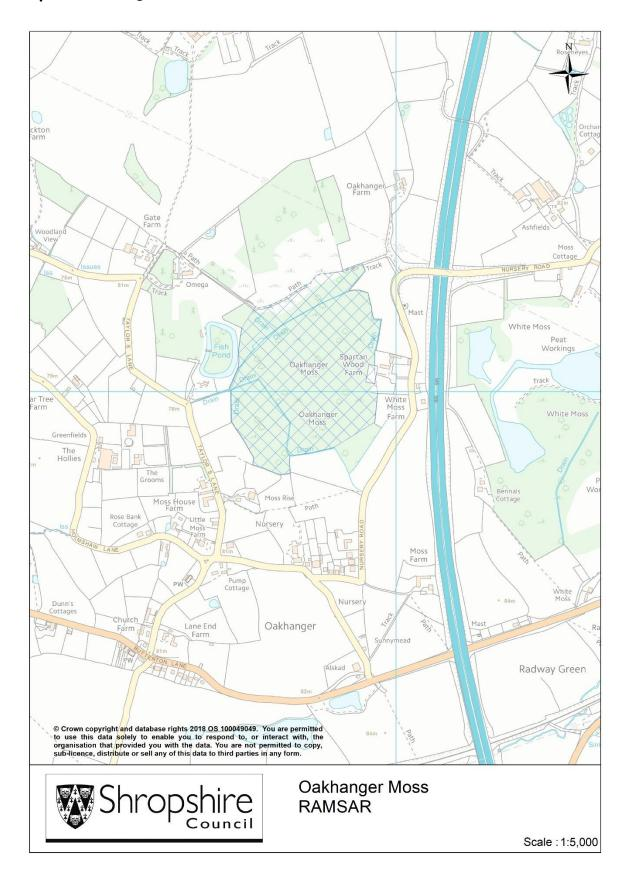
Map 27 — Marton Pool, Chirbury Ramsar site



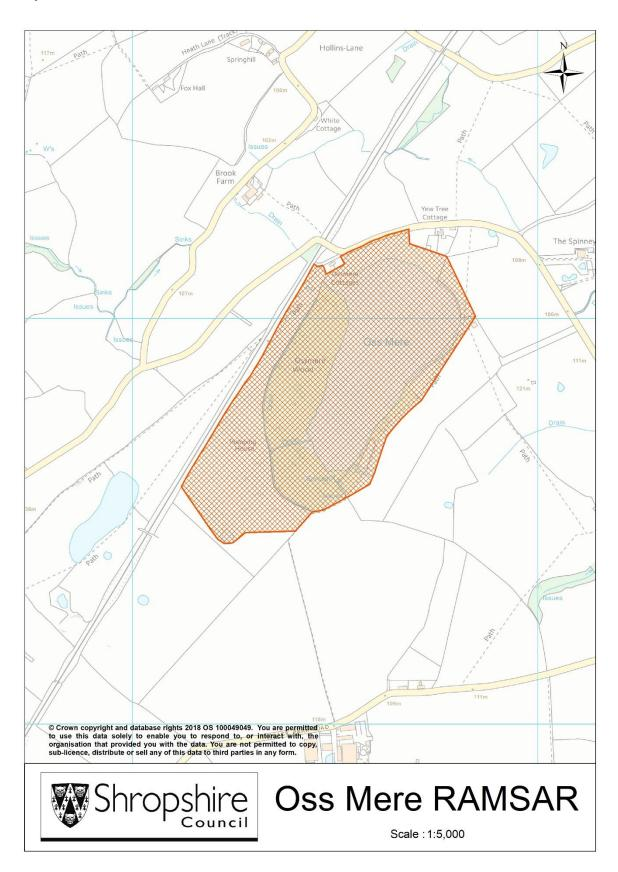
 $\label{eq:map 28 - Morton Pool and Pasture Ramsar site} \begin{tabular}{ll} Map 28 - Morton Pool and Pasture Ramsar site \\ \end{tabular}$



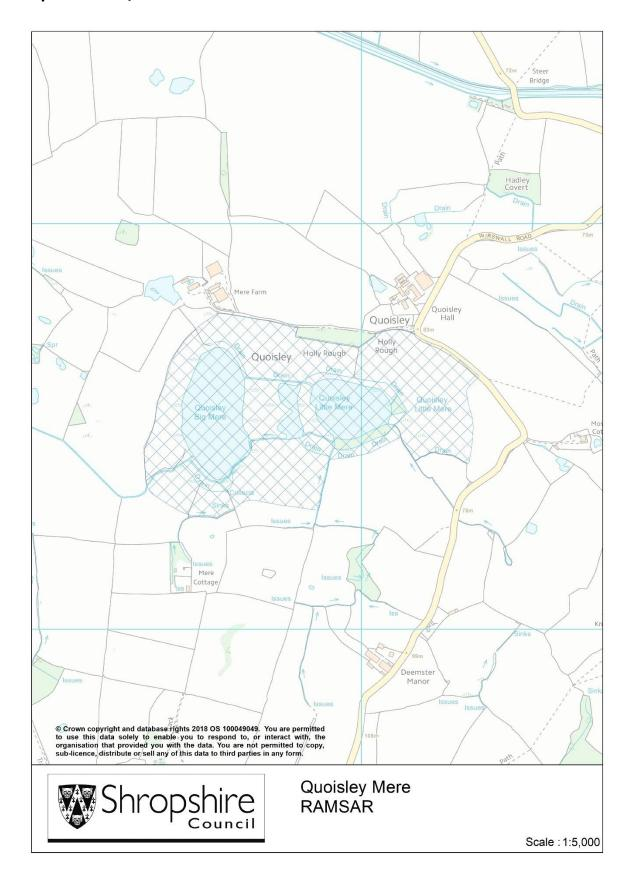
Map 29 – Oakhanger Moss Ramsar site



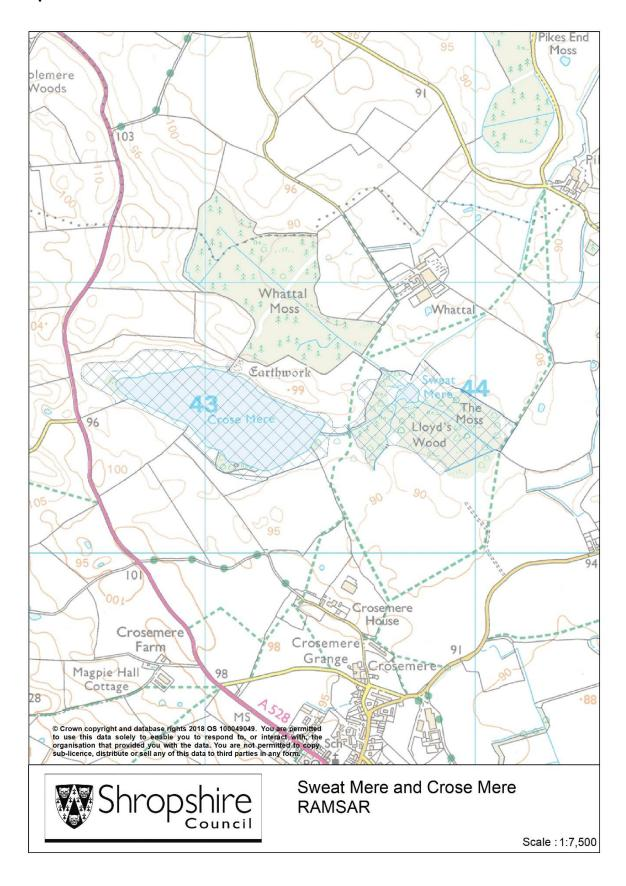
Map 30 – Oss Mere Ramsar site



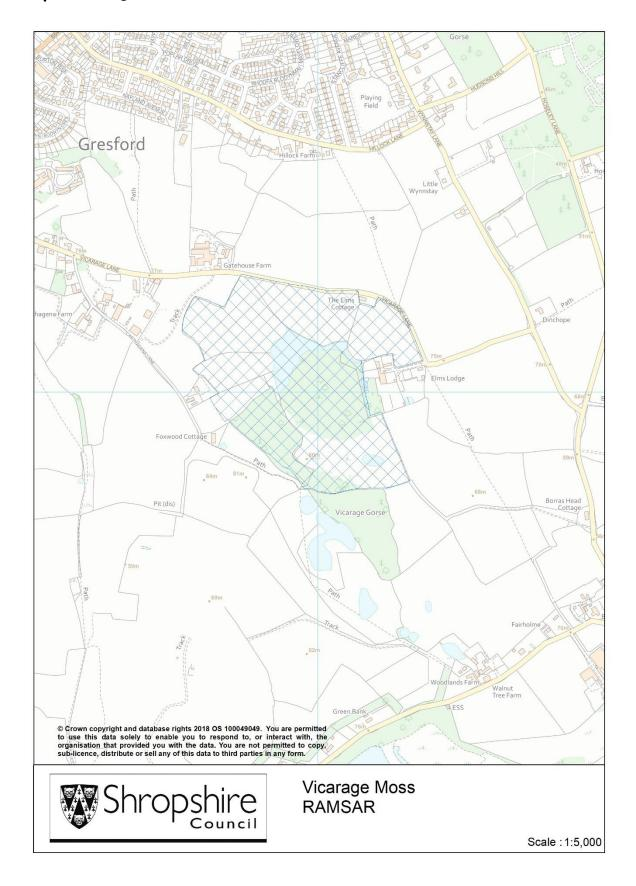
Map 31 Quoisley Mere Ramsar site



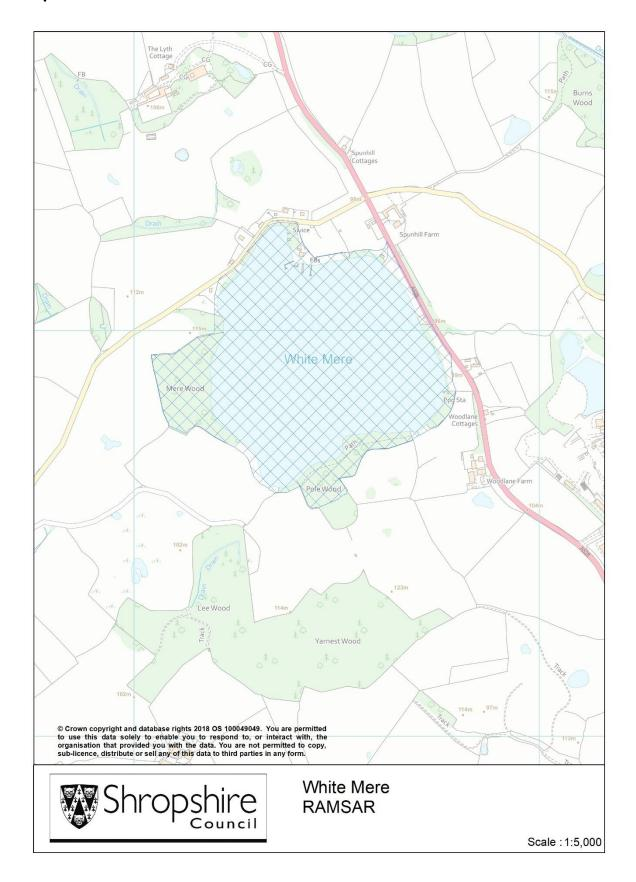
Map 32 Sweat Mere and Crose Mere Ramsar site



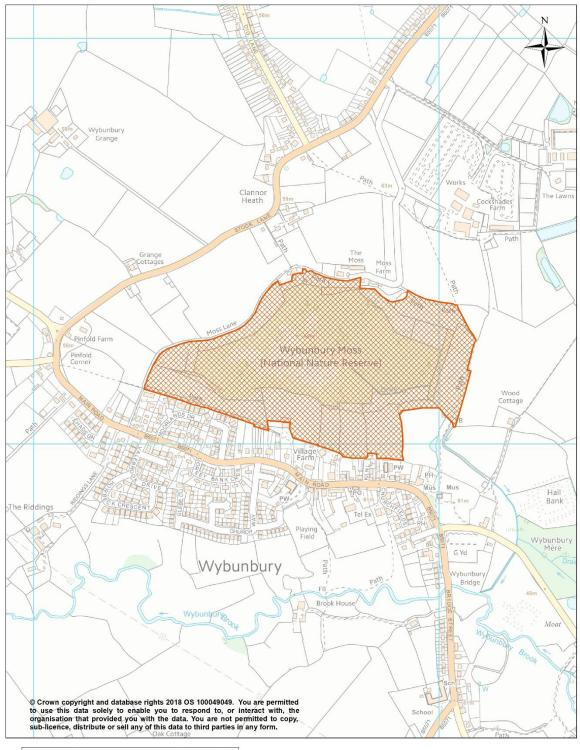
Map 33 Vicarage Moss Ramsar site



Map 34 White Mere Ramsar site

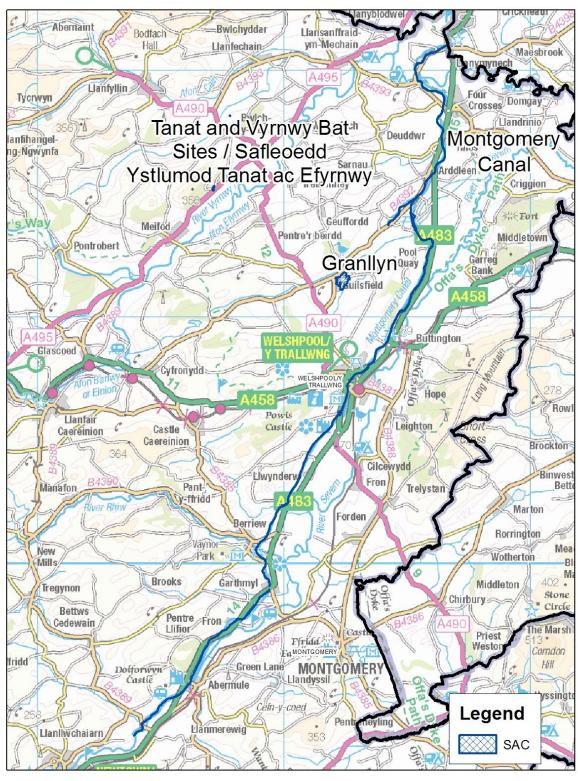


Map 35 Wybunbury Moss, West Midlands Mosses SAC/Ramsar site





Map 36 Montgomery Canal SAC and Tanat and Vyrnwy Bat Sites SAC

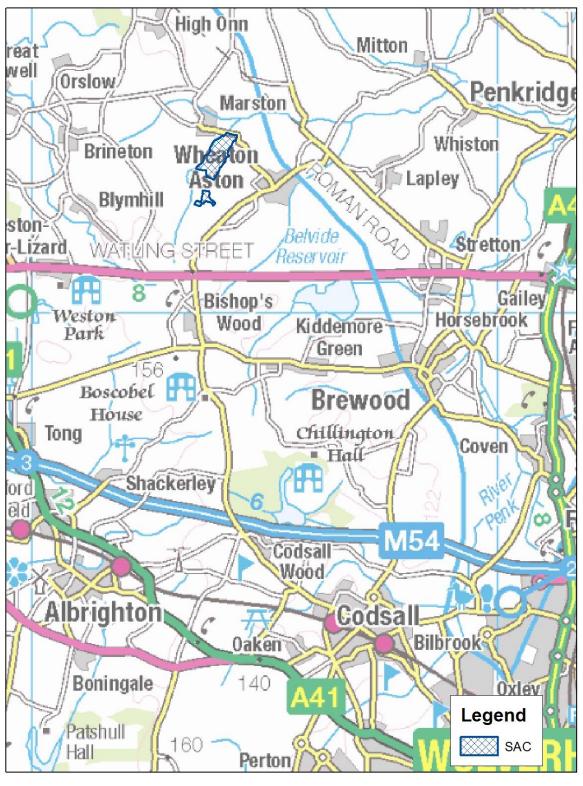


Montgomery Canal SAC



0 1.25 2.5 5 Kilometers

Map 37 Mottey Meadows SAC

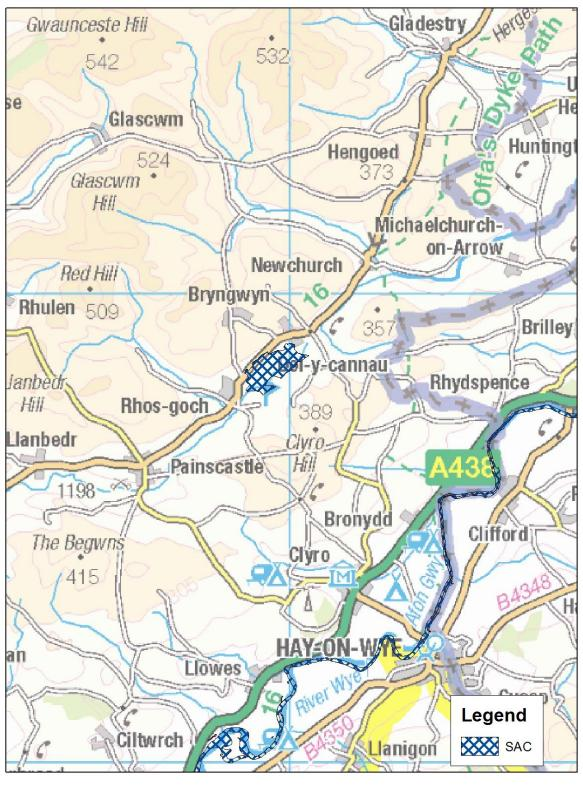


Mottey Meadows SAC



0 0.5 1 2 Kilometers

Map 38 Rhos Goch SAC

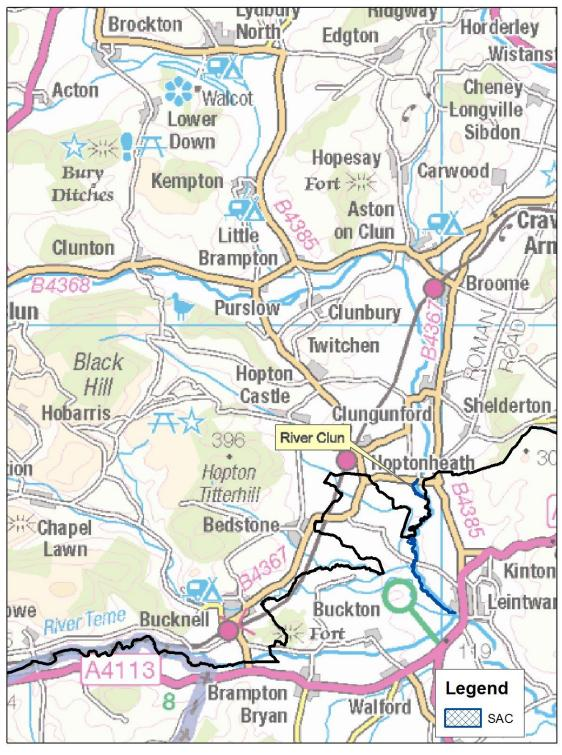


Rhos Goch SAC




0 0.5 1 2 Kilometers

Map 39 River Clun SAC

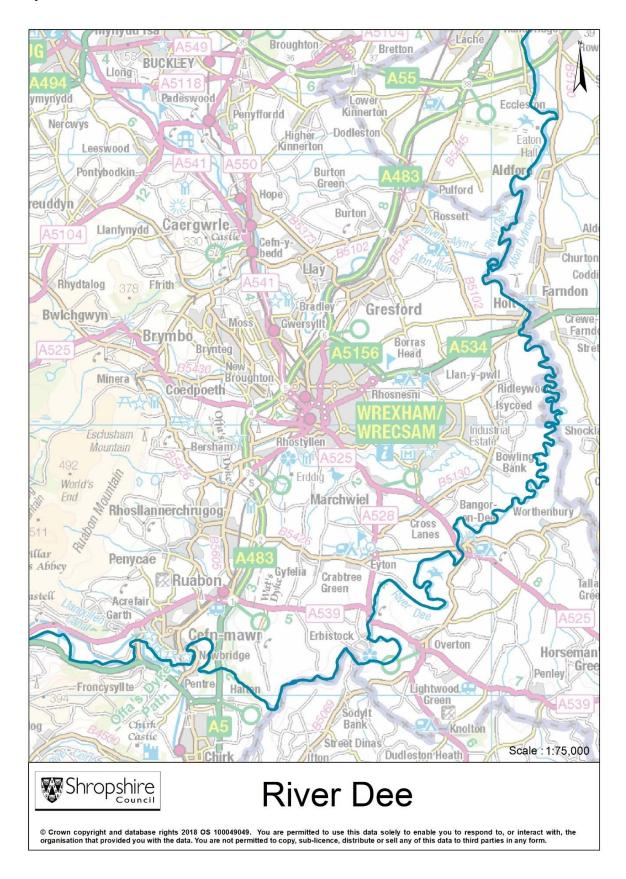


River Clun SAC

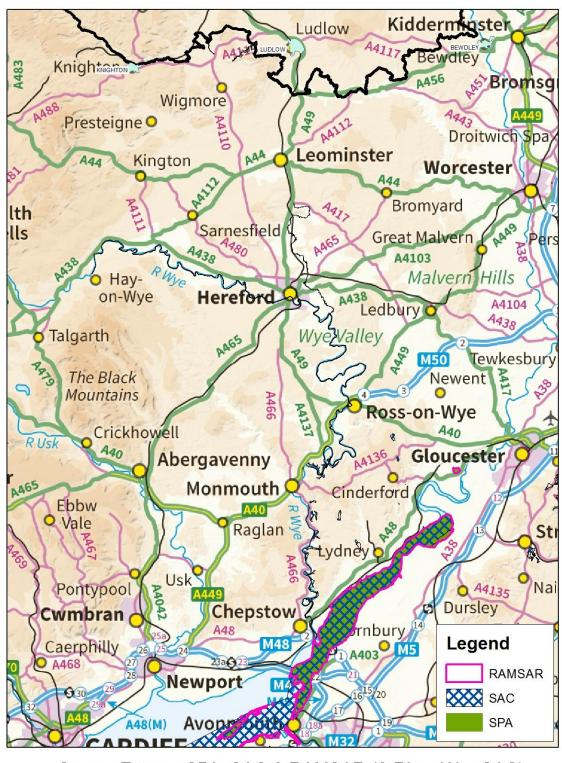




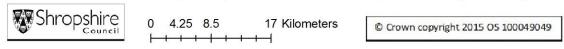
Map 40 River Dee and Bala Lake SAC



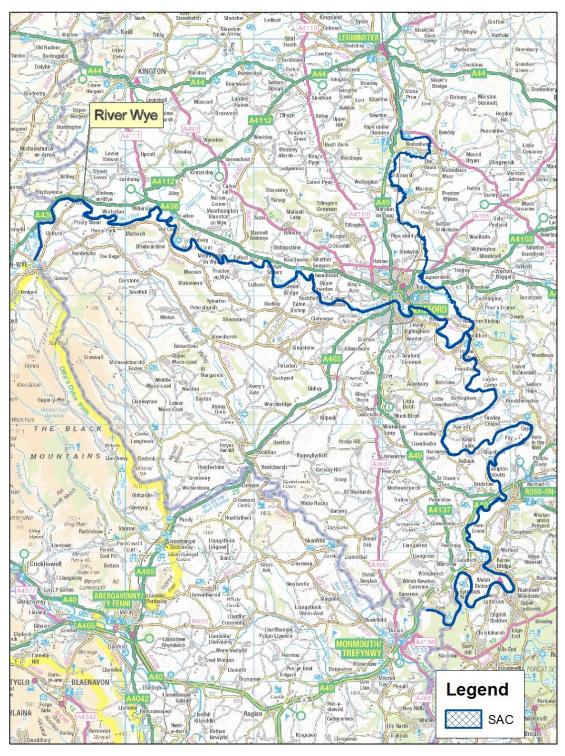
Map 41 River Severn SPA and Ramsar Site



Severn Estaury SPA, SAC & RAMSAR (& River Wye SAC)



Map 42 River Wye SAC

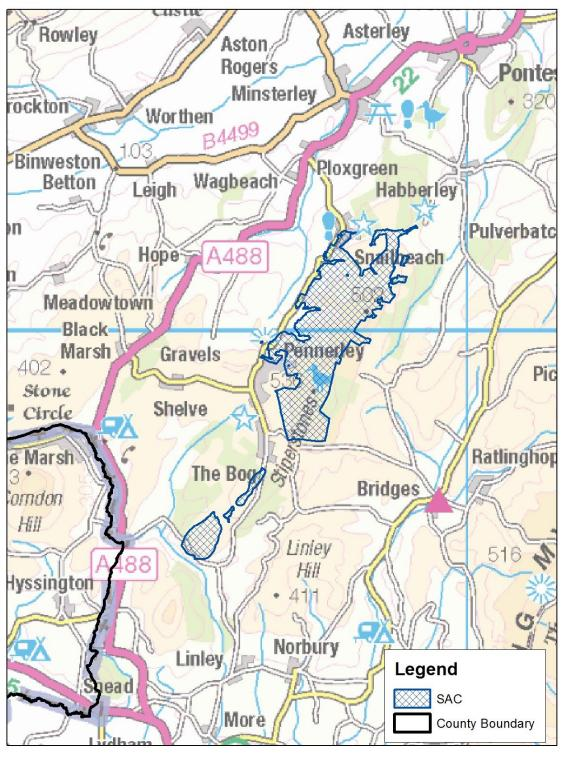


River Wye SAC



0 2.25 4.5 9 Kilometers

Map 43 The Stiperstones & the Hollies SAC

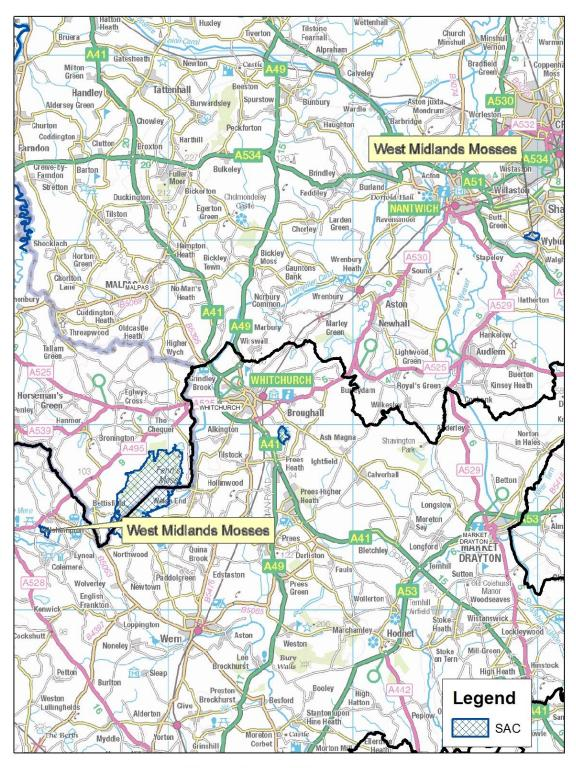


The Stiperstones & The Hollies SAC



0 0.5 1 2 Kilometers

Map 44 West Midlands Mosses SAC (Clarepool Moss SSSI and Wynbunbury Moss SSSI)



West Midlands Mosses SAC



0 1.5 3 6 Kilometers