

#### **APPLICATION FORM**

# FOR A MODIFICATION TO THE DEFINITIVE MAP AND STATEMENT WILDLIFE AND COUNTRYSIDE ACT 1981

To: The Outdoor Recreation Manager, Outdoor Recreation, Shropshire Council, Shirehall, Abbey Foregate, Shrewsbury. SY2 6ND

I, Will Steel, for and on behalf of the British Horse Society, of Abbey Park, Stareton, Kenilworth, Warwickshire. CV8 2XZ.

hereby apply for an order under Section 53(2) of the Wildlife and Countryside Act 1981 modifying the Definitive Map and Statement for the area by:-

**Adding** the *bridleway* which runs from Point A (OSGR SJ6588 2678) to Point C (OSGR SJ6635 2578) and shown on the map accompanying this application.

I attach copies of the following documentary evidence [including statement of witnesses] in support of this application:-

- Natural England Discovering Lost Ways Case File DLW SH/044/004 BHS which contains copies
  of the following documents or extracts thereof:
- Estate Map, SHR 327/5/16/20, entitled "A Plan of certain Farms at Childs Ercall; as proposed to be Let from Ladyday 1802", dated 1802
- Non-Ordnance Survey Commercial Map, SHR R BAUGH 1808 sheet 2, entitled "To the Right Honourable EDWARD EARL OF POWLS (...)", dated 1808
- Ordnance Survey Surveyors Drawings, SHR 209, entitled "Market Drayton", dated 1815
- Non-Ordnance Survey Commercial Map, SHR GREENWOODS 1827, entitled "Map of the County of SALOP FROM AN ACTUAL SURVEY BY C. & J. GREENWOOD.", dated 1827
- Ordnance Survey 1" Old Series, SHR Ordnance Survey Old Series 1": 1 mile, entitled "Folder 1 1833-35", dated 1833-35
- Tithe Apportionment, TNA IR 29/29/76, entitled "Apportionment or Rent charge in Lieu of Tithes in the parish of Childs Ercall in the County of Salop", dated 1838
- Tithe Map, TNA IR 30/29/76, entitled "Plan of the Parish of Childs Ercall in the County of Salop", dated 1840
- Ordnance Survey 25" 1st Edition, BL None, entitled "Shropshire (Northern Division) Sheet XXIII.5 Stoke Upon Tern, Hodnet & Childs Ercall Parishes", dated 1880
- Ordnance Survey 25" 2nd Edition, BL 1601(37), entitled "SECOND EDITION 1902 SHROPSHIRE SHEET XXIII 5", dated 1900
- Ordnance Survey 25" 2nd Edition ONB, TNA OS/35/5989, entitled "Name Book Sheet 23 NW plans 1, 2, 5, 6", dated 1900
- Ordnance Survey 1" New Series, BL Maps 1175 (134.) sheet 138, entitled "OS of England WEM", dated 1902
- Finance Act Survey Map, TNA IR 132/4/243, entitled "Shropshire Sheet XXII.6 Second Edition 1902", dated 1910

I/We understand that the information I/we have provided may be imparted to third parties.

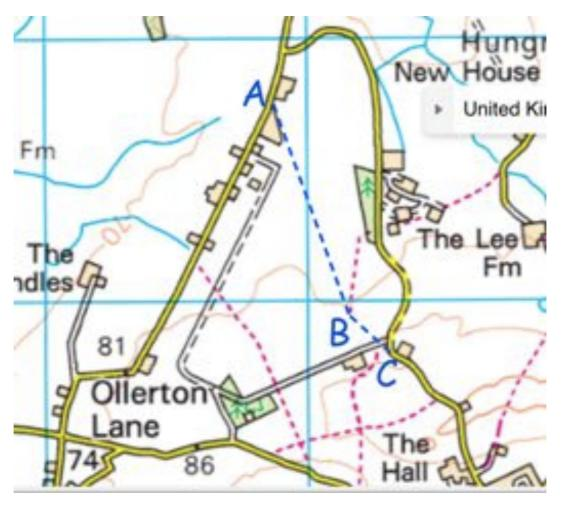
Signed:	Date:27/8/2020

Wildlife and Countryside Act 1981

# Map to Accompany Definitive Map Modification Order Application

For a route at Ollerton Lane in the Parish of Childs Ercall, Shropshire to be shown as a Public Bridleway

Applicant's Reference: DLW SH/044/004 BHS



11/01/2020

Map produced from extract of Ordnance Survey 1:25,000 scale mapping. When printed on A4 paper, the scale will be not less than 1:25,000 and thus meets the requirement of regulation 2 and regulation 8(2) of The Wildlife and Countryside (Definitive Maps and Statemen



Client:

# Natural England Discovering Lost Ways Project

Case File Ref. No.	SH/044/004		
Name	Crow Lane		
Historic County	Shropshire		
Sub-Unit	Shropshire Sub-unit 1		
Parish(es)	Childs Ercall		
Surveying Authority	Shropshire County Council		
Definitive Map Ref. No.	None		
Other Designation(s)	None		
Ref. No.	Trong		
Route Length	1144 metres		
OS 1:10,000 Sheet(s)	SJ62NE		
Grid Ref (start)	SJ6588 2678		
Grid Ref (end)	SJ6635 2578		
ARU ASSESSMENT OUT	COME		
Status/Class	Public carriageway		
Strength	Strong		
Comment	Shown un-coloured and excluded from the hereditaments on the Finance Act Survey Map, described as a '3 <sup>rd</sup> class metalled road' on the OS 1" New Series Map		

Date:

02 May 2008

LandAspects

Rowan House

Lloyd Drive

Ellesmere Port

Cheshire CH65 9HQ

# **Table of Contents**

1.	Summary of Findings	5
2.	Description of Route	6
3.	Location Plan	7
<u>4.</u>	Current Definitive Paths	8
5.	Case File Route Map	9
6.	Details of Documentary Evidence	10
<u>7.</u>	Interpretation of Evidence from Individual Records	24
8.	Overall Evaluation of Evidence	34
App	pendix A - Methodological Statement	37
Apr	pendix B - Acknowledgements	38

#### 1. Summary of Findings

Case SH/044/004 was included in the research scope as part of the Discovering Lost Ways Project by Shropshire County Council as the route was present on the 1929 Handover maps but is not currently recorded on the list of streets.

From the documents examined it is possible to establish that the case file route is shown on the Finance Act Survey map uncoloured and excluded from hereditaments. This suggests that the route was considered to be a public highway at the time of the Finance Act Survey, but does not in itself provide evidence about the class of rights that existed over it. The route is shown on two Non-Ordnance Survey Commercial maps. On one map (Greenwood's) the route is described under the heading "Cross Roads" in the map key. For the purposes of DLW research, the identification of a route as a cross road is taken as evidence of reputation of the route as a highway, but is not taken in itself to provide evidence of the class of these rights above that of a bridleway. The route is also shown as a physical feature on the Tithe Survey map and an Estate map. The route is also shown on the supporting Ordnance Survey Maps, named as "Crow Lane", but this provides no evidence of status or class (with the exception of the Ordnance Survey 1" New Series).

The Ordnance Survey 1" New Series map demonstrates evidence for the route. The route is shown on the map and is described in the key under the heading "3<sup>rd</sup> Class Metalled Roads'. For the purpose of the Discovering Lost Ways Project research it has been agreed that the showing of routes as 1st, 2nd or 3rd class metalled roads on OS 1" New Series maps will be taken as evidence of the existence of public vehicular rights. It is considered therefore that a public vehicular right of way existed over the route at the time of the survey.

The evidence found meets the standards set out in Section 53 of the Wildlife & Countryside Act, 1981 that a public right of way subsists or is reasonably alleged to subsist and has therefore been categorised as "Strong", supporting the making of a Definitive Map Modification Order application to add the route to the Definitive Map.

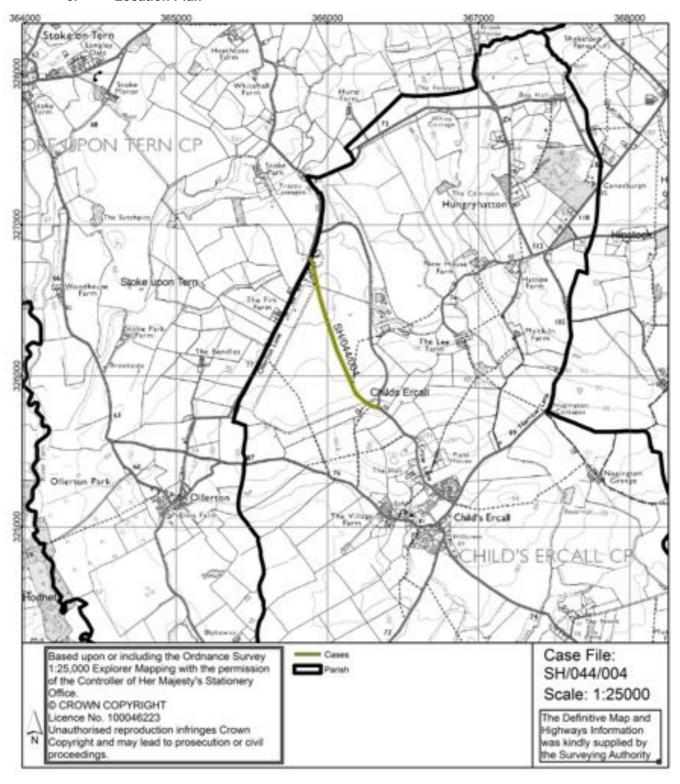
# 2. Description of Route

The route begins at the junction with Ollerton Lane (which has been given the reference C2095/40 on Shropshire County Council's List of Streets) at coordinate SJ6588 2678 (Point A on the Case File Route Map). The route then continues in a south easterly direction where it meets current public footpath 0205/8-0/FP at coordinate SJ6617 2591 (Point B on the Case File Route Map). The route continues along the same trajectory where it eventually terminates at a junction with Crow Lane (which has been given the reference U3233/20 on Shropshire County Council's List of Streets) at coordinate SJ6635 2578 (Point C on the Case File Route Map).

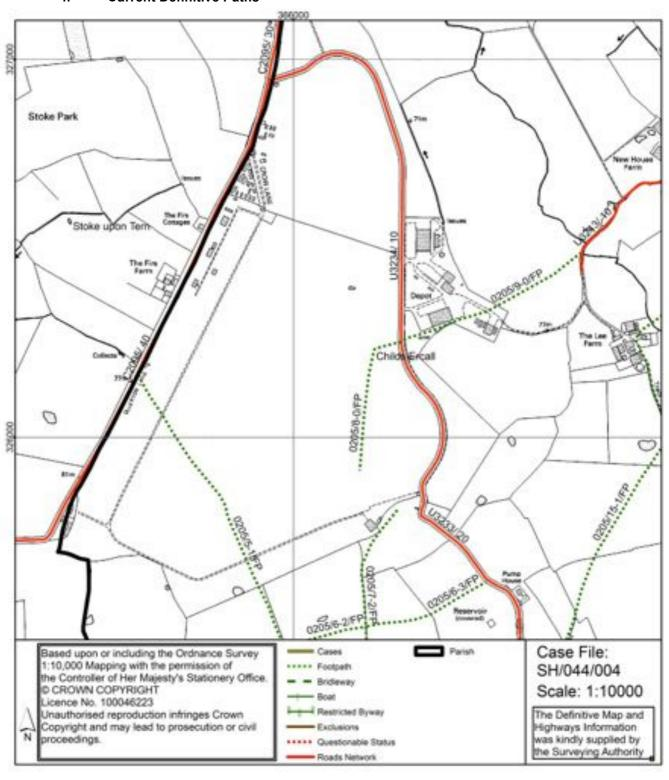
The route has a length of 1144 metres.

During the research process, the whole of the case file reference number SH/044/004 was identified with the case route number T000997. Both references are used in section 6 of this report. Where documents are considered to contain relevant evidence the case route number is used (in bold). Where there is no evidence the case file reference number is used (plain text).

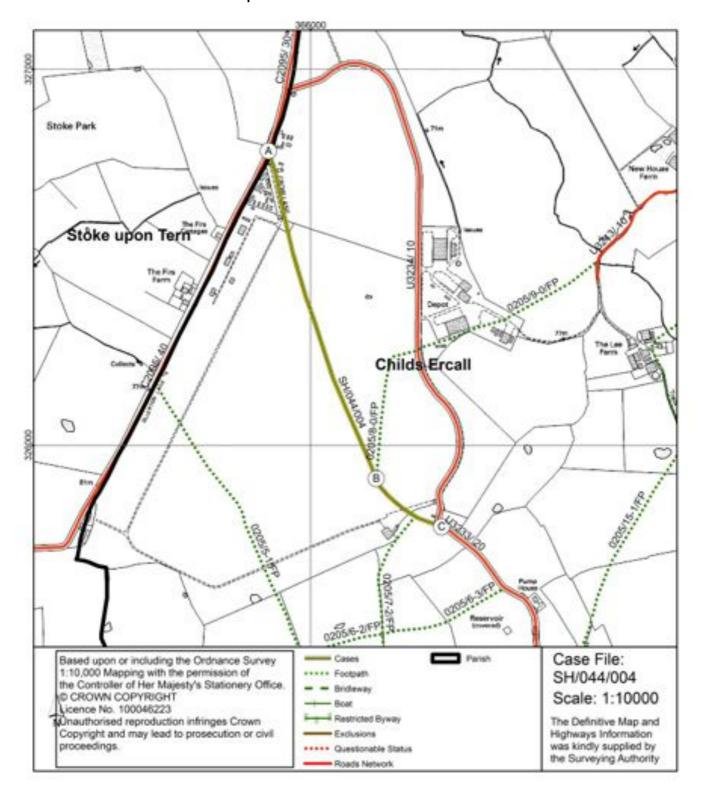
# 3. Location Plan



# 4. Current Definitive Paths



# 5. Case File Route Map



#### 6. Details of Documentary Evidence

Records were examined at the locations detailed in the following table. A reference code has been allocated to each archive.

Archive	Address	Reference code
British Library	The British Library, St Pancras, 96	BL
British Library	Euston Road, London, NW1 2DB	DL
	Castle Gates,	
Shropshire Record Office	Shrewsbury,	SHR
	SY1 2AQ.	
House of Lords Records	Parliamentary Archives, HLRO, London,	HLRO
Office	SW1A 0PW, United Kingdom	TILITO
	LandAspects, Rowan House, Lloyd	
LandAspects	Drive. Ellesmere Port, Cheshire, CH65	LA
	9HQ	
The National Archives	The National Archives, Kew, Richmond,	TNA
The National Alemes	Surrey, TW9 4DU	TIVA

The following records were examined as part of the research programme. The documents are listed in chronological order. Those documents that are considered to contain relevant evidence for case SH/044/004 are shown in **bold**. This information is arranged in a standard format as follows:


Document Type, the Archive Reference Code, followed by the Document Reference Code, the Title and Date.

Where a document was researched at the British Library (with an archive reference code BL) no digital image was captured.

The Ordnance Survey 25" 1st and 2nd Edition image tiles (© And database right "Crown copyright and Landmark Information Group Ltd" all rights reserved 2007) included within each case file may not, on occasions, exactly reflect the original versions that have been used for research purposes. The original maps held at the British Library may not always be identical in extent and content to the image tiles provided by Landmark. The image tiles can therefore only be used as a guide as to what the original document held at the British Library depicted. If the reader of the case files wishes to qualify any statements that have been in the file then they should consult versions held at the British Library.

N.B. An Inclosure map exists for the parish of Childs Ercall in Shropshire Record Office (reference number 327/BOLE 283/Map 4, 5). At the time of visiting Shropshire Archive by the Archive Research Unit, this Inclosure document was unavailable and therefore could not be researched.


1. Estate Map, SHR 327/5/16/20, entitled "A Plan of certain Farms at Childs Ercall; as proposed to be Let from Ladyday 1802", dated 1802, demonstrates evidence for all of route T000997. The route is observed to commence at a road junction to the west of parcel number "A126" on the map. The route is shown on the map but is un-numbered and not within a numbered parcel and is depicted as consisting of two parallel solid black lines. The route is shown with an annotated limitation in this case a gate (located at point B on the Case File Route Map). The route is observed to terminate at the south west corner of parcel number "I224" on the map.





2. Non-Ordnance Survey Commercial Map, SHR R BAUGH 1808 sheet 2, entitled "To the Right Honourable EDWARD EARL OF POWLS Lord Lieutenant and Custos Rotulorum of the Counties of SALOP AND MONTGOMERY This MAP of SHROPSHIRE is humbly and respectfully dedicated by his LORDSHIPS obliged and obedient Servant ROBERT BAUGH", dated 1808, demonstrates evidence for all of route T000997. The route is observed to commence at a road junction to the east of "Wood House" on the map. The route is described in a manner which fails to confer any indication of status, in this case under the heading "By-roads" in the map key. The route is depicted as consisting of two parallel solid black lines. The route is observed to terminate to the south of the letter "a" of "Sayer Fields" on the map (although the route it forms part of is shown to continue on the map).






3. Ordnance Survey Surveyors Drawings, SHR 209, entitled "Market Drayton", dated 1815, demonstrates evidence for all of route T000997. The route is observed to

commence a road junction to the south west of "New House" marked on the map. The route is shown uncoloured on the Ordnance Surveyor's Drawing and is depicted as consisting of two parallel solid black lines. The route is shown un-named on the Ordnance Surveyor's Drawing. The route is observed to terminate to the north east of "Ollerton Lane" marked on the map (although the route it forms part of is shown to continue on the map).



4. Non-Ordnance Survey Commercial Map, SHR GREENWOODS 1827, entitled "Map of the County of SALOP FROM AN ACTUAL SURVEY BY C. & J. GREENWOOD.", dated 1827, demonstrates evidence for all of route T000997. The route is observed to commence at a road junction to the east of "Wood Ho." on the map. The route is shown on map and is described under the heading "Cross Roads" in the map key. The route is depicted as consisting of two parallel solid black lines. The route is observed to terminate at a road junction to the south of "Sayer Fields" marked on the map (although the route it forms part of is shown to continue on the map).

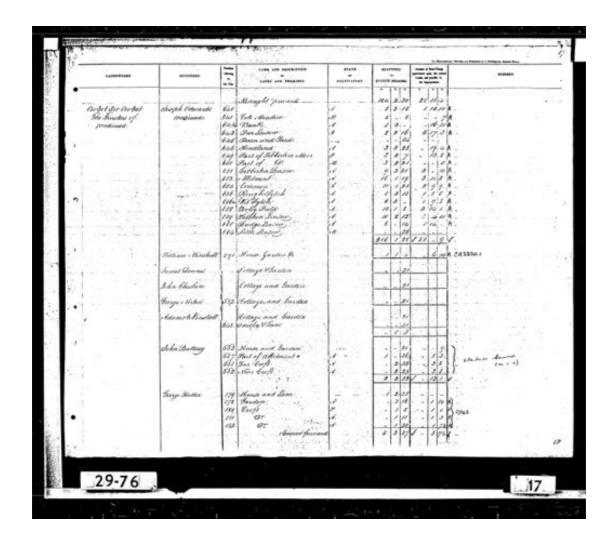




5. Ordnance Survey 1" Old Series, SHR Ordnance Survey Old Series 1": 1 mile, entitled "Folder 1 1833-35", dated 1833-35, demonstrates evidence for all of route T000997. The route is observed to commence at a road junction immediately west of "Crow Lane" marked on the map. The route is shown on the map and is depicted as consisting of two parallel solid black lines. The route is shown on the map and named as "Crow Lane". The route is observed to terminate to the south of "Sayer Fields" marked on the map (although the route it forms part of is shown to continue on the map).



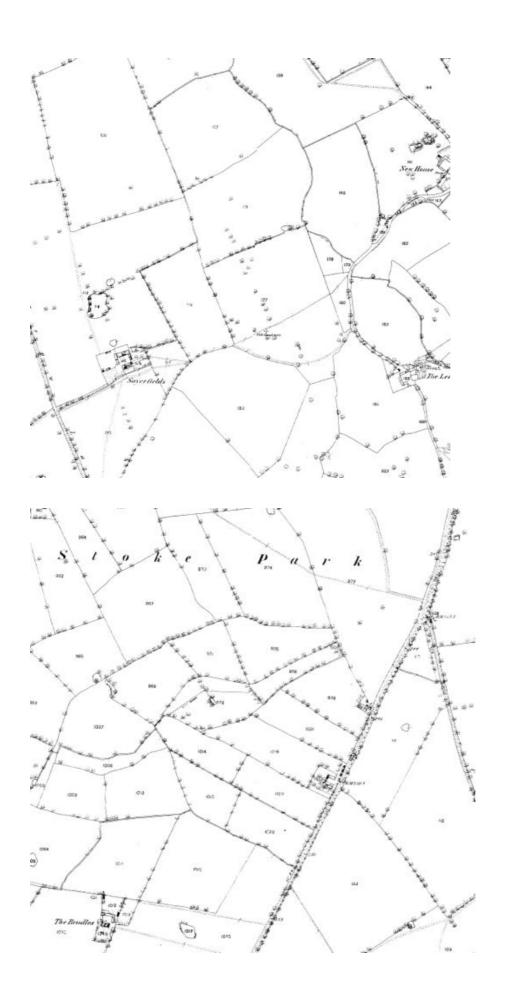
6. Tithe Apportionment, TNA IR 29/29/76, entitled "Apportionment or Rent charge in Lieu of Tithes in the parish of Childs Ercall in the County of Salop", dated 1838, demonstrates evidence for all of route T000997. The route is described in a manner which fails to confer any indication of status, i.e. as "House and Lane" on page "17", in parcel number "179".

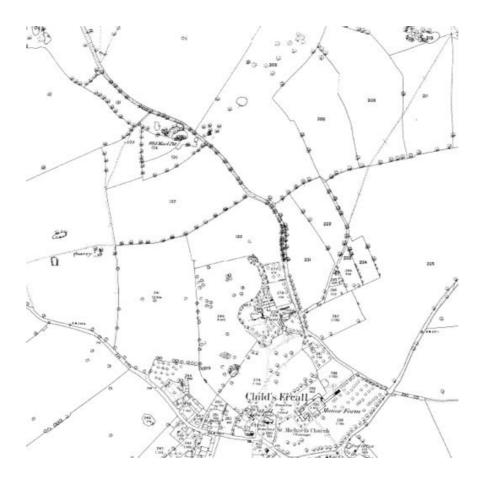


7. Tithe Map, TNA IR 30/29/76, entitled "Plan of the Parish of Childs Ercall in the County of Salop", dated 1840, demonstrates evidence for all of route T000997. The route is observed to commence midway along the western boundary of parcel number "177" on the map. The route is shown specifically numbered on the map, in this case number "179" and is depicted as consisting of two parallel solid black lines. The route is observed to terminate at the south east corner of parcel number "189" on the map (although the route it forms part of is shown to continue on the map).

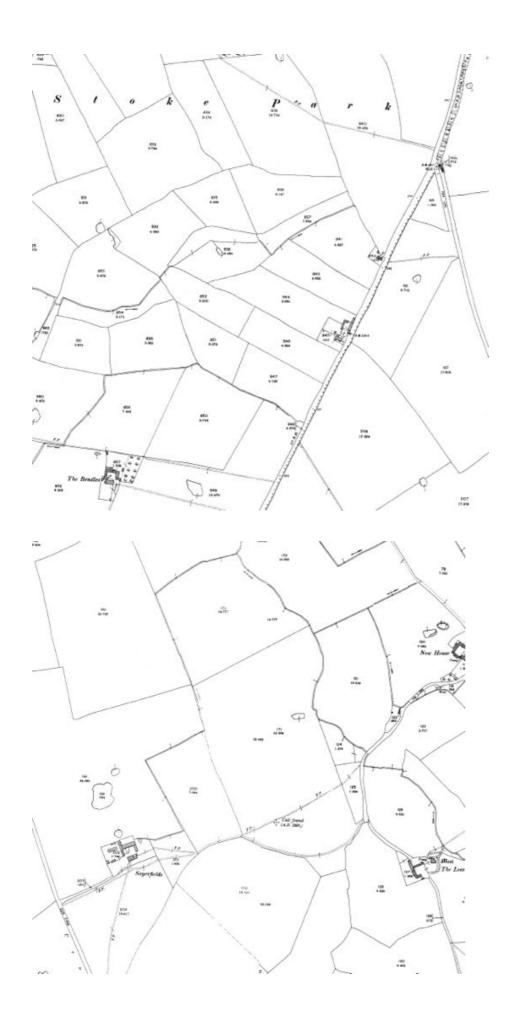


8. Ordnance Survey 25" 1st Edition, BL None, entitled "Shropshire (Northern Division) Sheet XXIII.5 - Stoke Upon Tern, Hodnet & Childs Ercall Parishes", dated 1880, demonstrates evidence for all of route T000997. This route is observed to commence at the south west corner of parcel number "108" on the map (shown on 30SJ6526). The route is shown depicted as consisting of two parallel solid black lines with two parallel dashed black lines through the middle. The route shown on the map specifically numbered as "132" (shown on 30SJ6625) and is named as "Crow Lane" (shown on 30SJ6626). The route is observed to terminate towards the south east corner of parcel number "126" on the map (shown on 30SJ6625).

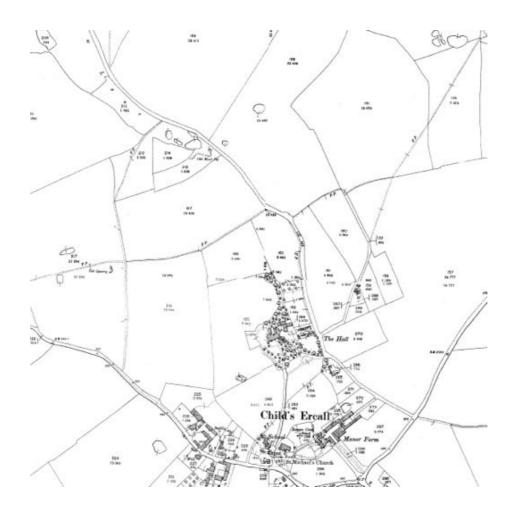




- 9. Ordnance Survey 25" 1st Edition Book of Reference, BL None, entitled "Book of Reference to the Plan of the parish of Stoke Upon Tern, Shropshire-(Northern Division)", dated 1881, covers the area but demonstrates no evidence for case SH/044/004.
- 10. Ordnance Survey 25" 1st Edition Book of Reference, BL None, entitled "Book of Reference to the Plan of the Parish of Childs Ercall, Shropshire-(Northern Division) ", dated 1881, covers the area but demonstrates no evidence for case SH/044/004.
- 11. Ordnance Survey 25" 2nd Edition, BL 1601(37), entitled "SECOND EDITION 1902 SHROPSHIRE SHEET XXIII 5", dated 1900, demonstrates evidence for all of route T000997. The route is observed to commence at the north east corner of parcel number "194" on the map (shown on 30SJ6526). The route is shown on the map and named as "Crow Lane" (shown on 30SJ6626 and 30SJ6625) and is depicted as consisting of two parallel solid black lines. The route is observed to terminate towards the south east corner of parcel number "169" on the map (shown on 30SJ6625).



Case File: SH/044/004, Surveying Authority: Shropshire County Council

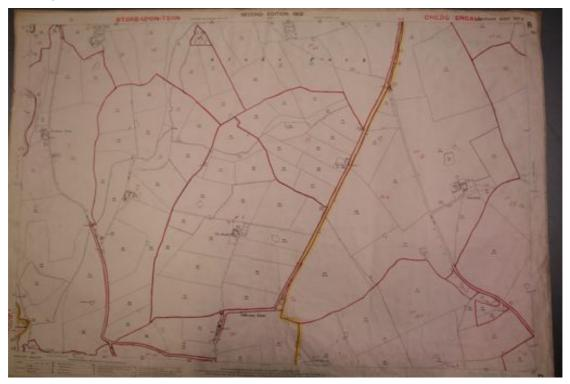


12. Ordnance Survey 25" 2nd Edition ONB, TNA OS/35/5989, entitled "Name Book Sheet 23 NW plans 1, 2, 5, 6", dated 1900, demonstrates evidence for all of route T000997. The route is described in a manner which fails to confer any indication of status, i.e. as "Road" on page "7". Crow Lane, which the route forms part of, is described as "applies to road extending from junction of roads in Stoke Park to junction of roads at Childs Ercall" in the object name book.

	181	DEX to OBJECT NAME BOO	K of SHEE	IT 23 NW Shopeline	
Name of Objects	Tree	Search Olipsia	Per	Same of Objects	Pro
200 houghton	0	Halton Yarm		hard Spines	
		molert	130		
But Tool		High Heath		Regenton integer	
And Hatt		Winterst Ville			
Brank house		Hindust	1	Harten lane	1
		Himston W. Hall		Mileston Fred	
Quelon		division of Frank		PRINCIPLIANCE.	100
I lest		will land Cottless		Riotes Sero	
March V		tand From	2	Frates	
Belofound)			130		
(4.8 (res))	197	Heater lodge		Brolly Sottage	
		angestation		Suntout Bell	
Clarketter both	12	Home From			
Larybing Work	la la company			Georg Wood	
Craft Silve	3	didicableson			
				Redolaterdron Wood	
Francis Wood	1.34	Localization		Liver Jam	
teophico	100				
Pod S	20	Stanon Nones		Latterfell	
For Sinceron	1	Matchilla boose		Sugarfields	
		Marchanen.	1	talist	
Ender Good		Rost		Markedon L.	

Elek of Name	Yarran makes of	Anthony the three purion of .	Fire	-	Descriptive Ecoselie, or other General Observations
as written on the Plan.	Spiling He same Names	Pyelling	3 8	1	which may be considered of Salarest
Worthouse Fitzin	Woodings Farm	so f that on	1000		James and Joyle By the the
Stoke Bark	State Face	H. Harris Log		2	a large industry operations formed and latter good delicates to miles the of the latter formed and the state of the latter for the section of the latter for
Own Lane	GowLane	Le elen		*	opplied to see a section day from the section of th
The Bendles	The Beniller	as f flowing to			a para - the starge or which a par of some of good for the start of th
Otterfun Lanc	Olerton Lare	de chia		5	applies & his amost blocks of correspondent with all the Probables of the State of the Political of the Poli
Sayerfields'	Sagrafields	and Count on			alone or that any or wholes about a change of the Color hay a secrety of the Color hay a secrety that, March & Brayer

- 13. Ordnance Survey 1" New Series, BL Maps 1175 (134.) sheet 138, entitled "OS of England WEM", dated 1902, demonstrates evidence for all of route T000997. The route is observed to commence at a point north west of "Sayerfields" on the map. The route is shown on the map and is described in the key under the heading "3rd Class Metalled Road" and is depicted as consisting of two parallel solid black lines. The route is observed to terminate at a point south east of the commencement point.
- 14. Finance Act Survey Map, TNA IR 132/4/243, entitled "Shropshire Sheet XXII.6 Second Edition 1902", dated 1910, demonstrates evidence for all of route T000997. The route is observed to commence at the north east corner of OS parcel number "194" on the map. The route is shown uncoloured and excluded from hereditaments. The route is observed to terminate towards the south east corner of OS parcel number "169" on the map.



#### 7. Interpretation of Evidence from Individual Records

## **Evidence of status:**

This evidence concerns the existence of a public right of way. The ARU's research

establishes whether a way is described as "public" or "private" and whether public rights can be inferred from other information provided within the documentary source.

Evidence of status is categorised as follows:

Category	Name	Significance
Α	Express Dedication	Supporting evidence
B(i)	Surveyor's Opinion / Strong	
	Reputation	
B(ii)	Inferred Dedication / Reputation	
С	Neutral	Status neutral
D	Private	Contradictory evidence
E	Stopping Up	

The individual pieces of evidence which singly or together lead to a particular categorisation vary depending on the particular source being considered and are described in detail in Section 5 of the relevant Research Standard for that source.

The following items of evidence were found to relate to the status of the case file route:

Document Group	Evidence Cat.	Document	Date	See Section	Code	Code Descriptio n
Estate Records	С	SHR Map 327/5/16/2 0 - A Plan of certain Farms at Childs Ercall; as proposed	1802	6.1	EM2	Shown on map un- numbered and not contained within numbered parcel
		to be Let from Ladyday 1802			EM7	Annotated Limitations i.e 'Stile', 'Gate'
Non-OS Commerci al Mapping	С	SHR Map R BAUGH 1808 sheet 2 - To the Right Honourabl e EDWARD EARL OF POWLS Lord Lieutenant and Custos Rotulorum of the Counties of SALOP AND MONTGO	1808	6.2	NOS10	Route shown on map fits generic description of non- status specific routes as described in legend

		MERY This MAP of SHROPSH IRE is humbly and respectfull y dedicated by his LORDSHI PS obliged and obedient Servant ROBERT BAUGH				
Ordnance Survey Records Surveyors Drawings	С	SHR 209 - not given	1817	6.3	OSD1	Route shown un- coloured on Ordnance Surveyors Drawing Route shown un- coloured on Ordnance Surveyors Drawing
					OSD4	Route un- named on Ordnance Surveyor's Drawing
Non-OS Commerci al Mapping	B(ii)	SHR Map GREENW OODS 1827 - Map of the County of SALOP FROM AN ACTUAL SURVEY BY C. & J. GREENW OOD.	1827	6.4	NOS15	Shown on map as Driving Road or Crossroad
Ordnance Survey Records 1" Old Series	С	SHR Ordnance Survey Old Series 1": 1 mile -	1833-35	6.5	OSM5	Route shown on OS 1" Old Series map Route
		Folder 1 1833-35			OSM15	named on map Route

						named on map Route named on map
		TNA Apportion ment IR/29/29/7 6 - Apportion ment or			TA3	Described as non status specific, 'Occ Road', 'Ftpath'
Tithe Survey Records	С	Rent charge in Lieu of Tithes in the parish of Childs Ercall in the County of Salop	1838	6.6	TA4	Described as non- route specific, 'Field and Pond'
		TNA Map IR/30/29/7 6 - Plan of the Parish of Childs Ercall in the County of Salop	1840	6.7	TM1	Route specifically numbered on plan
Ordnance		BL None - Shropshire (Northern Division) Sheet XXIII.5 - Stoke Upon Tern, Hodnet & Childs Ercall Parishes	1880		OSM23	Route specifically numbered on plan
Survey Records 25" 1st	С			6.8	OSM1	Route named on map
Edition					OSM23	Route specifically numbered on plan
Ordnance Survey Records	С	BL 1601(37) - SECOND EDITION 1902 SHROPSH IRE SHEET XXIII 5	1900	6.11	OSM8	Route named on map
25" 2nd Edition		TNA OS/35/598 9 - Name Book Sheet 23 NW plans	1900	6.12	ONB5	Route described as non- status specific i.e 'Occupatio
		1,2,5,6				n Road' or 'Footpath'

					ONB3	Description mentions start and / or end points i.e 'To' or 'from'
Ordnance Survey Records 1" New Series	B(ii)	BL Maps 1175 (134.) sheet 138 - OS of England WEM	1902	6.13	OSM26	Route described as '3rd class metalled road' on key or Characteri stics Sheet
		WEM			OSM20	Route un- named on map
Finance Act Survey Records	B(i)	TNA Map IR 132/4/243 - Shropshire Sheet XXII.6 - Second Edition 1902	1910	6.14	FA1	Route excluded from Hdtmt

# **Evidence of class:**

This evidence refers of the type of rights enjoyed over the case file route. Evidence is recorded according to the traditional classes of public right of way recorded in documentary evidence: i.e. footpath, bridleway or carriageway. The status and class together may be identified clearly in a document (e.g. public footpath, private carriageway, etc.), but in other cases information on class may not be specified (e.g. "highway").

The following items of evidence were found to relate to the class of the case file route:

Document	Document	Date	Codo	Code
Group	Document	Date	Code	Description

	SHR Map			
Estate Records	327/5/16/20 - A Plan of certain Farms at Childs Ercall; as proposed to be Let from Ladyday 1802	1802	RC14	Unspecified
Non-OS Commercial Mapping	SHR Map R BAUGH 1808 sheet 2 - To the Right Honourable EDWARD EARL OF POWLS Lord Lieutenant and Custos Rotulorum of the Counties of SALOP AND MONTGOMERY This MAP of SHROPSHIRE is humbly and respectfully dedicated by his LORDSHIPS obliged and obedient Servant ROBERT BAUGH	1808	RC12	Road
Ordnance Survey Records Surveyors Drawings	SHR 209 - not given	1817	RC14	Unspecified
Non-OS Commercial Mapping	SHR Map GREENWOOD S 1827 - Map of the County of	1827	RC12	Road

	SALOP FROM			
	AN ACTUAL			
	SURVEY BY C.			
	& J.			
	GREENWOOD.			
	SHR Ordnance			
Ordnance	Survey Old			
Survey Records	Series 1" : 1	1833-35	RC15	Lane
1" Old Series	mile - Folder 1			
	1833-35			
	TNA			
	Apportionment			
	IR/29/29/76 -			
	Apportionment			
	or Rent charge			Lane
	in Lieu of Tithes	1838	RC15	
	in the parish of			
Tithe Survey	Childs Ercall in			
Records	the County of			
	Salop			
	TNA Map			
	IR/30/29/76 -			
	Plan of the			
	Parish of Childs	1840	RC14	Unspecified
	Ercall in the			
	County of Salop			
	BL None -			
	Shropshire			
	(Northern			
Ordnance	Division) Sheet	4000	5045	
Survey Records	XXIII.5 - Stoke	1880	RC15	Lane
25" 1st Edition	Upon Tern,			
	Hodnet & Childs			
	Ercall Parishes			
	BL 1601(37) -			
Ordnance	SECOND			
Survey Records	EDITION 1902	1900	RC15	Lane
25" 2nd Edition	SHROPSHIRE			
	SHEET XXIII 5			

	TNA OS/35/5989 - Name Book Sheet 23 NW plans 1,2,5,6	1900	RC12	Road
Ordnance Survey Records 1" New Series	BL Maps 1175 (134.) sheet 138 - OS of England WEM	1902	RC12	Road
Finance Act Survey Records	TNA Map IR 132/4/243 - Shropshire Sheet XXII.6 - Second Edition 1902	1910	RC14	Unspecified

# **Evidence of physical characteristics:**

This evidence relates to the physical appearance of the case file route as recorded in documentary sources, even if these sources do not themselves contain evidence of the route's status or class.

Items of evidence relating to physical characteristics are recorded using a series of 'physical appearance' codes.

The following items of evidence were found to relate to the physical characteristics of the case file route:

Document Group	Document	Date	Code	Code Description
Estate Records	SHR Map 327/5/16/20 - A Plan of certain Farms at Childs Ercall; as proposed to be Let from Ladyday 1802	1802	PA1	two parallel solid black lines
Non-OS Commercial Mapping	SHR Map R BAUGH 1808 sheet 2 - To the	1808	PA1	two parallel solid black lines

	Right			
	Honourable			
	EDWARD EARL			
	OF POWLS			
	Lord Lieutenant			
	and Custos			
	Rotulorum of the			
	SALOP AND			
	MONTGOMERY			
	This MAP of			
	SHROPSHIRE			
	is humbly and			
	respectfully			
	dedicated by his			
	LORDSHIPS			
	obliged and			
	obedient			
	Servant			
	ROBERT			
	BAUGH			
Ordnance				
Survey Records	SHR 209 - not	1817	PA1	two parallel solid
Surveyors	given	1017		black lines
Drawings				
	SHR Map			
	GREENWOOD			
	S 1827 - Map of			
Non-OS	the County of			tue manallal aalid
Commercial	SALOP FROM	1827	PA1	two parallel solid black lines
Mapping	AN ACTUAL			black lines
	SURVEY BY C.			
	& J.			
	GREENWOOD.			
	SHR Ordnance			
Ordnance	Survey Old			
Survey Records	Series 1" : 1	1833-35	PA1	two parallel solid
1" Old Series	mile - Folder 1			black lines
	1833-35			
Tithe Survey	TNA Map	1840	PA1	two parallel solid
				'

Records	IR/30/29/76 -			black lines
	Plan of the			
	Parish of Childs			
	Ercall in the			
	County of Salop			
	BL None -			
	Shropshire			
Ordnance	(Northern			two parallel
	Division) Sheet	1880	PA2	two parallel dashed black
Survey Records 25" 1st Edition	XXIII.5 - Stoke			lines
25 TSt Edition	Upon Tern,			illes
	Hodnet & Childs			
	Ercall Parishes			
	BL 1601(37) -			
Ordnance	SECOND			two parallel solid
Survey Records	EDITION 1902	1900	PA1	black lines
25" 2nd Edition	SHROPSHIRE			black lifles
	SHEET XXIII 5			
Ordnance	BL Maps 1175			
Survey Records	(134.) sheet 138	1902	PA1	two parallel solid
1" New Series	- OS of England	1002		black lines
I New Selles	WEM			

# Evidence of width:

This evidence relates to the legal width of the case file route – for example, legally defined widths (e.g. in Inclosure Awards).

There is no evidence to support a legal width for the route.

#### 8. Overall Evaluation of Evidence

The evaluation of the evidence has been carried out in accordance with the Discovering Lost Ways Project's series of Research Standards (for specific references see Appendix A below).

#### Findings from the main documentary sources:

#### 1. Tithe Survey Records

The Tithe Survey map demonstrates evidence for the route. The route is shown specifically numbered with the corresponding entry in the associated appointment describing the route in a manner which fails to confer any indication of status i.e. as "House and Lane".

#### 2. Finance Act Survey Records

The Finance Act Survey map demonstrates evidence for the route. The route is shown uncoloured and excluded from hereditaments. This suggests that part of the route was considered to be a public highway at the time of the Finance Act survey, but does not in itself provide evidence about the class of rights that existed over it.

### 3. Estate Records

The route is shown on the Estate map un-numbered and not within a numbered parcel but there is an annotated limitation, in this case a gate shown part way along the route. The Estate map evidence on the whole demonstrates that route existed as a physical feature only at the time the map was produced.

# 4. Non-Ordnance Survey Commercial Mapping

Two Non-Ordnance Survey maps demonstrate evidence for the route. On Greenwoods map the route is described under the heading "Cross Roads" in the map key. For the purposes of DLW research, the identification of a route as a cross road is taken as evidence of reputation of the route as a highway, but is not taken in itself to provide evidence of the class of these rights above that of a bridleway. On Baugh's map the route is included under the heading "By-roads" in the map key, which is interpreted as neutral evidence of both and status and class.

#### 5. Ordnance Survey Records

#### a) Ordnance Survey Surveyors Drawings

The Ordnance Survey Surveyors Drawings demonstrates evidence for the route as a physical feature only.

#### b) Ordnance Survey 1" Old Series

The Ordnance Survey 1" Old Series map demonstrates evidence for the route as a physical feature. The route is shown on the map and is named as "Crow Lane".

# c) Ordnance Survey 25" 1st Edition

The Ordnance Survey 25" 1<sup>st</sup> Edition demonstrates evidence for the route as a physical feature only. The route is shown on the map specifically numbered but there is no evidence in the associated book of reference for the route. The route is also named on the map as "Crow Lane".

# d) Ordnance Survey 25" 2nd Edition

The Ordnance Survey 25" 2<sup>nd</sup> Edition demonstrates evidence for the route as a physical feature only. The route is shown on the map and is named as 'Crow Lane'. The associated object name book describes "Crow Lane" as "applies to road extending from junction of roads in Stoke Park to junction of roads at Childs Ercall". However, this is interpreted as neutral evidence of both status and class.

### e) Ordnance Survey 1" Revised New Series

The Ordnance Survey 1" Revised New Series map demonstrates evidence for the route. The route is shown on the map and is described in the map key under the heading "3<sup>rd</sup> Class Metalled Road". For the purpose of the Discovering Lost Ways Project research it has been agreed that the showing of routes as 1st, 2nd or 3rd class metalled roads on OS 1" Revised New Series maps will be taken as evidence of the existence of public vehicular rights. It is considered therefore that a public vehicular right of way existed over the route at the time of the survey.

#### Alignment of the case file route:

From the analysis of the early Estate map and modern Ordnance Survey maps the route does not appear to have changed alignment. However, between point C and a point just north of point A there is a road (now recorded on the list of streets with the reference U3234/10) which follows the alignment of a route not shown on any of the documents that have been researched. This strongly suggests that a diversion took place, most likely as a consequence of the area being used as an airfield or some similar purpose during wartime. The straight tracks running just south west from point C and then north parallel to the Ollerton Lane to near point A appear to be characteristic remnants of a war-time airfield. It is suspected that a subsequent legal event has stopped up the rights along the case file route. Shropshire County Council may have evidence, either in the highway records or in the definitive map records (note that 0205/8-0/FP ends at a dead-end on the definitive map on the alignment of the case file route). The records of permanent extinguishment or diversion of highways after the temporary stopping-up in wartime are held in the National Archives if not available in Shropshire. The recommendation is that further research of these records is carried out.

#### No evidence of width:

There is no evidence to support a legal width for the route.

# **Contradictory evidence:**

No contradictory evidence was found for the route.

#### Outcome of the evaluation:

Case SH/044/004 was included in the research scope as part of the Discovering Lost Ways Project by Shropshire County Council during as the route was present on the 1929 Handover maps but is not currently recorded on the list of streets.

From the documents examined it is possible to establish that the case file route is shown on the Finance Act Survey map uncoloured and excluded from hereditaments. This suggests that the route was considered to be a public highway at the time of the Finance Act Survey, but does not in itself provide evidence about the class of rights that existed over it. The route is shown on two Non-Ordnance Survey Commercial maps. On one map (Greenwood's) the route is described under the heading "Cross Roads" in the map key. For the purposes of DLW research, the identification of a route as a cross road is taken as evidence of reputation of the route as a highway, but is not taken in itself to provide evidence of the class of these rights above that of a bridleway. The route is also shown as a physical feature on the Tithe Survey map and an Estate map. The route is also shown on the supporting Ordnance Survey Maps, named as "Crow Lane", but this provides no evidence of status or class (with the exception of the Ordnance Survey 1" New Series).

The Ordnance Survey 1" New Series map demonstrates evidence for the route. The route is shown on the map and is described in the key under the heading "3<sup>rd</sup> Class Metalled Roads'. For the purpose of the Discovering Lost Ways Project research it has been agreed that the showing of routes as 1st, 2nd or 3rd class metalled roads on OS 1" New Series maps will be taken as evidence of the existence of public vehicular rights. It is considered therefore that a public vehicular right of way existed over the route at the time of the survey.

The evidence found meets the standards set out in Section 53 of the Wildlife & Countryside Act, 1981 that a public right of way subsists or is reasonably alleged to subsist and has therefore been categorised as "Strong", supporting the making of a Definitive Map Modification Order application to add the route to the Definitive Map.

#### Appendix A - Methodological Statement

A series of technical papers describing the standard for research carried out by the Archive Research Unit have been developed. The DLW Research Standards provide a basis for quality assurance of evidence reports produced by the ARU and the accreditation of any lost ways claims made by Natural England.

The following Research Standard technical papers were used to develop this evidence report:

# **Technical paper**

Discovering Lost Ways Research Standard 2.0: Research Scope

Discovering Lost Ways Research Standard 3.2: Tithe Survey Records

Discovering Lost Ways Research Standard 3.3: Finance Act Survey Records

Discovering Lost Ways Research Standard 3.7: Ordnance Survey Records

Discovering Lost Ways Research Standard 3.8: Non-OS Commercial Mapping

Discovering Lost Ways Research Standard 3.9: Estate Records

Discovering Lost Ways Research Standard 4.0: Combining & Evaluating Evidence

Appendix B - Acknowledgements

In reproducing certain images from historic documents contained within this report the

following copyright terms and conditions apply:

The National Archives

Images reproduced by courtesy of The National Archives, London, England.

www.nationalarchives.gov.uk

The National Archives gives no warranty as to the accuracy, completeness or fitness for the

purpose of the information provided.

Images may be used only for purposes of research, private study or education. Applications

for any other use should be made to The National Archives Image Library, Kew, Richmond,

Surrey, TW9 4DU. Infringement of the above condition may result in legal action.

**Landmark Information Group** 

© And database right "Crown copyright and Landmark Information Group Ltd" (all rights

reserved 2007).

**Historic Ordnance Survey** 

Where out of copyright images are reproduced from historic Ordnance Survey material the

appropriate catalogue reference number and date of publication are indicated.

Case File: SH/044/004, Surveying Authority: Shropshire County Council

38