

APPLICATION FORM

FOR A MODIFICATION TO THE DEFINITIVE MAP AND STATEMENT WILDLIFE AND COUNTRYSIDE ACT 1981

To: The Outdoor Recreation Manager, Outdoor Recreation, Shropshire Council, Shirehall, Abbey Foregate, Shrewsbury. SY2 6ND

I, Will Steel, for and on behalf of the British Horse Society, of Abbey Park, Stareton, Kenilworth, Warwickshire. CV8 2XZ.

hereby apply for an order under Section 53(2) of the Wildlife and Countryside Act 1981 modifying the Definitive Map and Statement for the area by:-

Adding the *bridleway* which runs from Point A (OSGR SJ4275 2996) to Point B (OSGR SJ4336 2982) **and** shown on the map accompanying this application.

I attach copies of the following documentary evidence [including statement of witnesses] in support of this application:-

- Natural England Discovering Lost Ways Case File DLW SH/057/001 BHS which contains copies
 of the following documents or extracts thereof:
- Non-Ordnance Survey Commercial Map, SHR R BAUGH 1808 sheet 1, entitled "To the Right Honourable EDWARD EARL OF POWLS (...)", dated 1808
- Non-Ordnance Survey Commercial Map, SHR GREENWOODS 1827, entitled "Map of the County of SALOP FROM AN ACTUAL SURVEY BY C. & J. GREENWOOD.", dated 1827
- Ordnance Survey 1" Old Series, SHR Ordnance Survey Old Series 1": 1mile, entitled "Folder 1 1833 -1835", dated 1833 – 1835
- Tithe Map, TNA IR 30/29/122, entitled "MAP OF ELLESMERE IN TWENTY FIVE PARTS PART 21.
 PLAN OF THE TOWNSHIP OF COCKSHUTT AND CROSEMERE IN THE PARISH OF ELLESMERE
 AND COUNTY OF SALOP.", dated 1839
- Ordnance Survey 25" 1st Edition, BL Vol 687 (16), entitled "Shropshire (Northern Division) Sheet XIII.16
 Ellesmere Parish", dated 1874
- Ordnance Survey 25" 1st Edition, BL Vol 687 (16), entitled "Shropshire (Northern Division) Sheet XIII.16
 Ellesmere Parish", dated 1874
- Ordnance Survey 25" 1st Edition Book of Reference, BL, entitled "Book of Reference to the Plan of the Parish of Ellesmere (Part of), Hundreds of Oswestry and Pimhill, Shropshire", dated 1876,
- 8. Ordnance Survey 25" 2nd Edition, BL 1599 (16), entitled "SECOND EDITION 1901 SHROPSHIRE SHEET XIII. 16", dated 1900
- Ordnance Survey 1" New Series, BL Maps 1175 (134.) sheet 138, entitled "OS of England WEM", dated 1902
- 10. Finance Act Survey Map, TNA IR 132/4/117, entitled "Shropshire Sheet XIII.16 -Second Edition 1901", dated 1909/1910
- Ordnance Survey Surveyors Drawings, BL 316, entitled "PARTS OF Cheshire, Shropshire, Flintshire and Denbighshire

I/We understand that the information I/we have provided may be imparted to third parties.

Signed: Date:27/8/2020.......

Wildlife and Countryside Act 1981

Map to Accompany Definitive Map Modification Order Application

For a route at Crosemere in the Parish of Cockshutt, Shropshire to be shown as a Public Bridleway

Applicant's Reference: DLW SH/057/001 BHS



14/01/2020

Map produced from extract of Ordnance Survey 1:25,000 scale mapping. When printed on A4 paper, the scale will be not less than 1:25,000 and thus meets the requirement of regulation 2 and regulation 8(2) of The Wildlife and Countryside (Definitive Maps and Statements)



Client:

Natural England Discovering Lost Ways Project

Case File Ref. No.	SH/057/001
Name	Crosmere House Lane
Historic County	Shropshire
Sub-Unit	Shropshire Sub-unit 1
Parish(es)	Cockshutt
Surveying Authority	Shropshire County Council
Definitive Map Ref. No.	None
Other Designation(s)	List of Streets (U1216/10)
Ref. No.	List of Streets (01210/10)
Route Length	719 metres
OS 1:10,000 Sheet(s)	SJ42NW
Grid Ref (start)	SJ4275 2996
Grid Ref (end)	SJ4336 2982
ARU ASSESSMENT OUT	COME
Status/Class	Public carriageway
Strength	Strong
Comment	Shown un-coloured and excluded from the hereditaments on the Finance Act map, described as a '3rd class metalled road' on the OS 1" New Series Map.

Date:

02 May 2008

LandAspects Rowan House Lloyd Drive Ellesmere Port Cheshire CH65 9HQ

Table of Contents

<u>1.</u>	Summary of Findings	5
2.	Description of Route	6
3.	Location Plan	7
4.	Current Definitive Paths	8
5.	Case File Route Map	9
6.	Details of Documentary Evidence	10
7.	Interpretation of Evidence from Individual Records	20
8.	Overall Evaluation of Evidence	26
Ар	pendix A - Methodological Statement	29
Αp	pendix B - Acknowledgements	30

1. Summary of Findings

Case file SH-057-001 was included in the research scope by the Discovering of Lost Ways Project as the route is shown on the Ordnance Survey Explorer Mapping as an "Other Route with Public Access". The route is not currently recorded on the Definitive Map and Statement, but is adopted by Shropshire County Council and recorded on the List of Streets with the reference U1216/10.

From the documents examined it is possible to establish that the case file route is shown on the Finance Act Survey map uncoloured and excluded from hereditaments. This suggests that the route was considered to be a public highway at the time of the Finance Act Survey, but does not in itself provide evidence about the class of rights that existed over it. One Non-Ordnance Survey Commercial map (Greenwood's) describes the route under the heading "Cross Roads" in the map key. For the purposes of DLW research, the identification of a route as a cross road is taken as evidence of reputation of the route as a highway, but is not taken in itself to provide evidence of the class of these rights above that of a bridleway. The route is described under the heading "By-roads" on a further Non-Ordnance Survey Commercial map (Baugh's). The Ordnance Survey Records also support the existence of the route.

The Ordnance Survey 1" Revised New Series map demonstrates evidence for the route. The route is shown on the map and is described in the key under the heading "3rd Class Metalled Roads". For the purpose of the Discovering Lost Ways Project research it has been agreed that the showing of routes as 1st, 2nd or 3rd class metalled roads on OS 1" Revised New Series maps will be taken as evidence of the existence of public vehicular rights. It is considered therefore that a public vehicular right of way existed over the route at the time of the survey.

The evidence found meets the standards set out in Section 53 of the Wildlife & Countryside Act, 1981 that a public right of way subsists or is reasonably alleged to subsist and has therefore been categorised as "Strong", supporting the making of a definitive map modification order application to add the route to the Definitive Map.

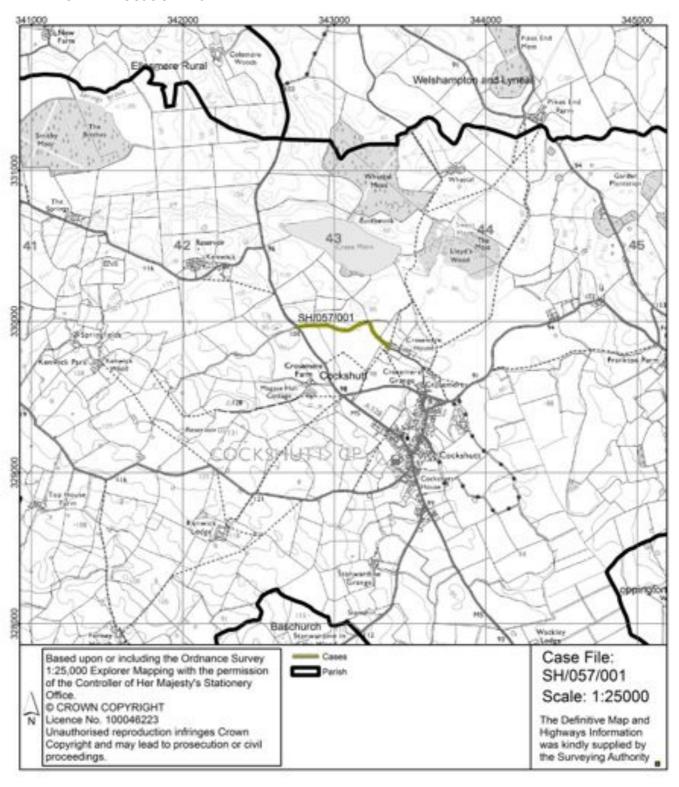
2. Description of Route

The route begins at junction with the A528 (which has been given the reference A528/60 on Shropshire County Council's List of Streets) at coordinate SJ4275 2996 (point A on the Case File Route Map). From here it heads in an easterly direction before terminating close to Crosemere House at a junction with two current public footpaths 0207/7-0/FP and 0207/6-2/FP at coordinate SJ4336 2982 (point B on the Case File Route Map).

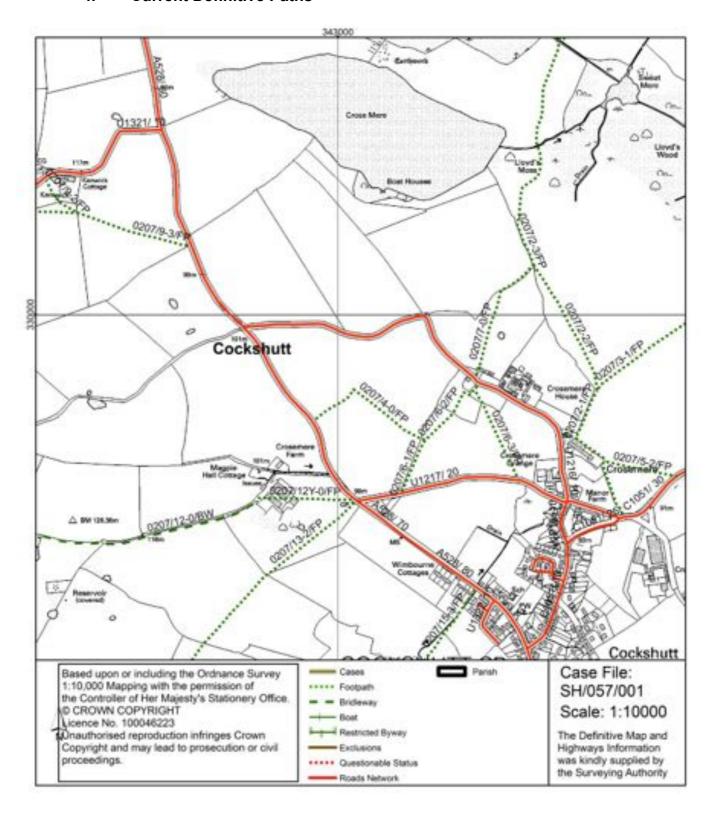
The route has a length of 719 metres.

During the research process, the whole of the case file reference number SH/057/001 was identified with the case route number T000669. Both references are used in section 6 of this report. Where documents are considered to contain relevant evidence the case route number is used (in bold). Where there is no evidence the case file reference number is used (plain text).

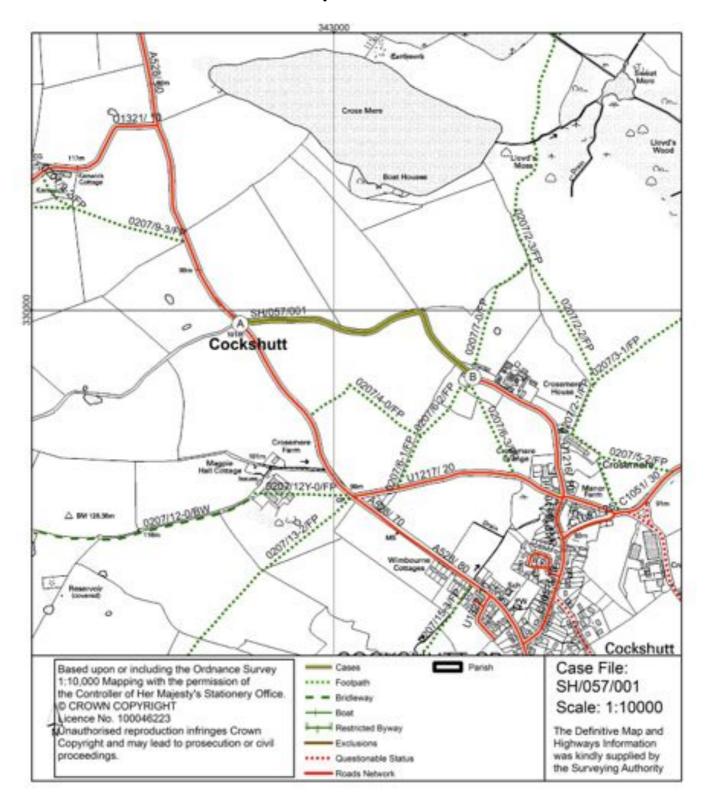
3. Location Plan



4. Current Definitive Paths



5. Case File Route Map



6. Details of Documentary Evidence

Records were examined at the locations detailed in the following table. A reference code has been allocated to each archive.

Archive	Address	Reference code
British Library	The British Library, St Pancras, 96	BL
	Euston Road, London, NW1 2DB	
Shropshire Record	Castle Gates,	
Office	Shrewsbury,	SHR
	SY1 2AQ.	
House of Lords	Parliamentary Archives, HLRO,	
Records Office	London, SW1A 0PW, United	HLRO
	Kingdom	
	LandAspects, Rowan House, Lloyd	
LandAspects	Drive. Ellesmere Port, Cheshire,	LA
	CH65 9HQ	
The National Archives	The National Archives, Kew,	TNA
	Richmond, Surrey, TW9 4DU	

The following records were examined as part of the research programme. The documents are listed in chronological order. Those documents that are considered to contain relevant evidence for case SH/057/001 are shown in **bold**. This information is arranged in a standard format as follows:

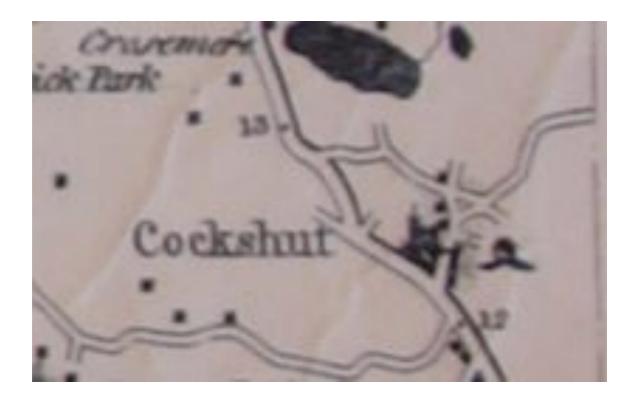
Document Type, the Archive Reference Code, followed by the Document Reference Code, the Title and Date.

Where a document was researched at the British Library (with an archive reference code BL) no digital image was captured.

The Ordnance Survey 25" 1st and 2nd Edition image tiles (© And database right "Crown copyright and Landmark Information Group Ltd" all rights reserved 2007) included within each case file may not, on occasions, exactly reflect the original versions that have been used for research purposes. The original maps held at the British Library may not always be identical in extent and content to the image tiles

provided by Landmark. The image tiles can therefore only be used as a guide as to what the original document held at the British Library depicted. If the reader of the case files wishes to qualify any statements that have been in the file then they should consult versions held at the British Library.


1. Non-Ordnance Survey Commercial Map, SHR R BAUGH 1808 sheet 1, entitled "To the Right Honourable EDWARD EARL OF POWLS Lord Lieutenant and Custos Rotulorum of the Counties of SALOP AND MONTGOMERY This MAP of SHROPSHIRE is humbly and respectfully dedicated by his LORDSHIPS obliged and obedient Servant ROBERT BAUGH", dated 1808, demonstrates evidence for all of route T000669. The route is observed to commence to the south east of "Crosmere" marked on the map. The route is shown on the map and is described under the heading "By-roads" in the map key. The route is depicted as consisting of two parallel solid black lines. The route is observed to terminate to the south of "Stockett Gate" marked on the map.





2. Non-Ordnance Survey Commercial Map, SHR GREENWOODS 1827, entitled "Map of the County of SALOP FROM AN ACTUAL SURVEY BY C. & J. GREENWOOD.", dated 1827, demonstrates evidence for all of route T000669. The route is observed to commence at a cross roads south west of "Stockett Gate" marked on the map. The route is shown on map and described under the heading "Cross Roads" in the map key. The route is depicted as consisting of two parallel solid black lines. The route is observed to terminate south west of "Crossmere" marked on the map.






3. Ordnance Survey 1" Old Series, SHR Ordnance Survey Old Series 1": 1mile, entitled "Folder 1 1833 - 1835", dated 1833 - 1835, demonstrates evidence for all of route T000669. The route is observed to commence at a cross roads south east of "Kenwick" marked on the map. The route is shown on the map and is depicted as consisting of two parallel solid black lines. The route is observed to terminate to the north west of "Crosemere" marked on the map.



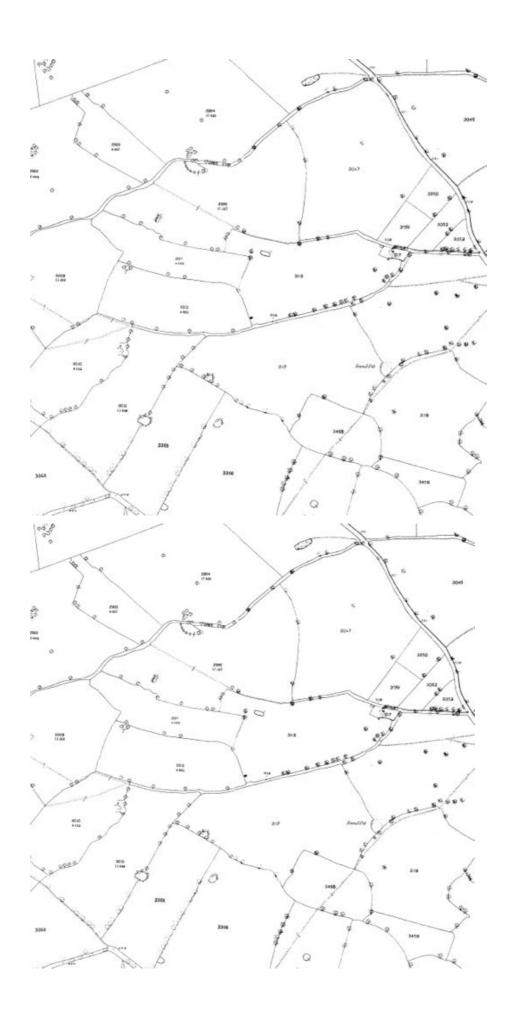
4. Tithe Map, TNA IR 30/29/122, entitled "MAP OF ELLESMERE IN TWENTY FIVE PARTS PART 21. PLAN OF THE TOWNSHIP OF COCKSHUTT AND CROSEMERE IN THE PARISH OF ELLESMERE AND COUNTY OF SALOP.", dated 1839, demonstrates evidence for all of route T000669. The route is observed to commence at the north west corner of parcel number "459" on the map. The route is shown un-numbered and not within a numbered parcel and is depicted as consisting of two parallel solid black lines. The route is observed to terminate at the north east corner of parcel number "335" on the map.



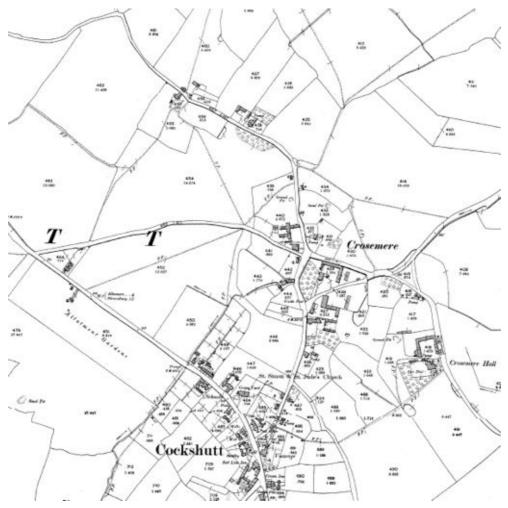
5. Tithe Apportionment, TNA IR 29/29/122, entitled "APPORTIONMENT of the RENT-CHARGE in lieu of TITHES in the Parish of Ellesmere in the County of Salop.", dated 1839, covers the area but demonstrates no evidence for case SH/057/001.

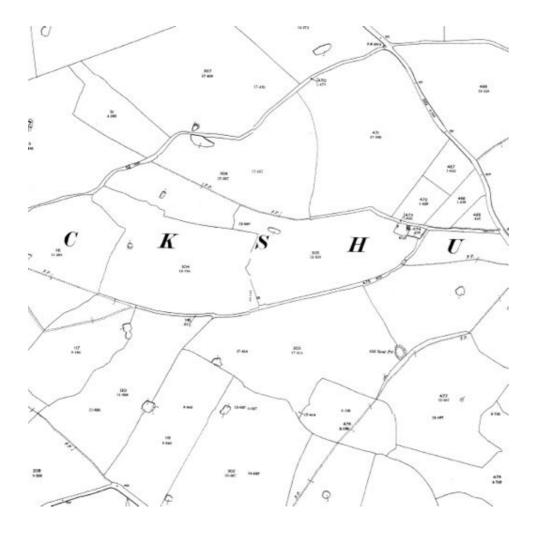


6. Ordnance Survey 25" 1st Edition, BL Vol 687 (16), entitled "Shropshire (Northern Division) Sheet XIII.16 - Ellesmere Parish", dated 1874, demonstrates evidence for all of route T000669. The route is observed to commence at the north west corner of parcel number "3049" on the map (shown on 30SJ4229). The route is shown specifically numbered on the map as "3072" (shown on 30SJ4329) and is depicted as consisting of two parallel solid black lines. The route is observed to terminate at the north east corner of parcel number "3060" on the map (shown on 30SJ4329).

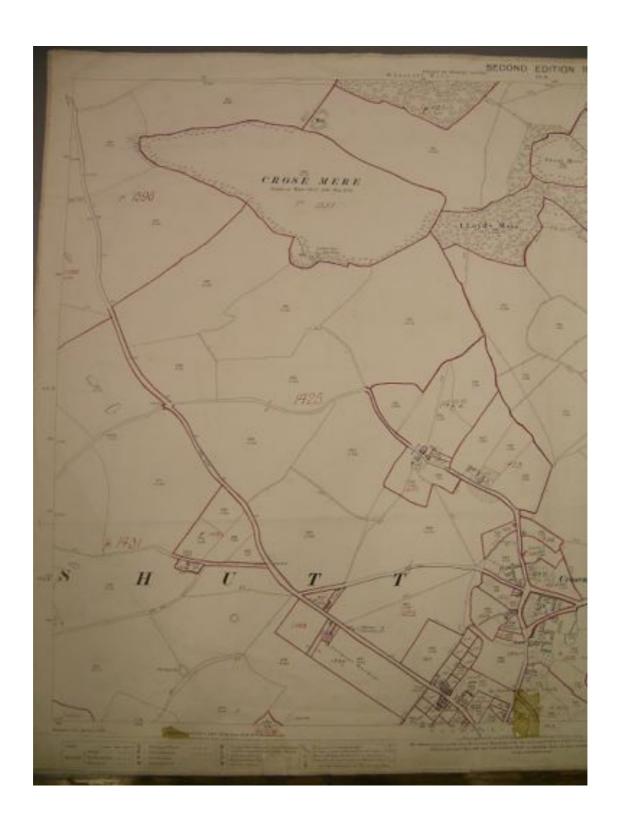


- 7. Ordnance Survey 25" 1st Edition Book of Reference, BL, entitled "Book of Reference to the Plan of the Parish of Ellesmere (Part of), Hundreds of Oswestry and Pimhill, Shropshire", dated 1876, demonstrates evidence for all of route T000669. The route is described in a manner which fails to confer any indication of status, i.e. as "Road" on page "43", in parcel number "3072".
- 8. Ordnance Survey 25" 2nd Edition, BL 1599 (16), entitled "SECOND EDITION 1901 SHROPSHIRE SHEET XIII. 16", dated 1900, demonstrates evidence for all of route T000669. The route is observed to commence at the north west corner of parcel number "468" on the map (shown on 30SJ4229). The route is shown on the map un-named and is depicted as consisting of two parallel solid black lines. The route is observed to change characteristics at the north west corner of parcel number "461" on the map (shown on 30SJ4329). From here the route is depicted by one bold and one fine parallel black lines on map and is described under the heading "Main Roads" on the 25" Ordnance Survey Characteristics Sheet. The route is observed to terminate at the north west corner of parcel number "456" on the map (shown on 30SJ4329).





- 9. Ordnance Survey 1" New Series, BL Maps 1175 (134.) sheet 138, entitled "OS of England WEM", dated 1902, demonstrates evidence for all of route T000669. The route is observed to commence at a point south of the first letter "r" of "Crose Mere" on the map. The route is shown on the map depicted as consisting of two parallel solid black lines and is described in the key under the heading "3rd Class Metalled Roads". The route is observed to terminate at a point just north west of "Crosemere" on the map.
- 10. Finance Act Survey Map, TNA IR 132/4/117, entitled "Shropshire Sheet XIII.16 -Second Edition 1901", dated 1909/1910, demonstrates evidence for all of route T000669. The route is observed to commence at the north west corner of OS parcel number "468" on the map. The route is shown uncoloured and excluded from hereditaments and is depicted as consisting of two parallel solid black lines. The route is observed to terminate at the north west corner of OS parcel number "456" on the map



11. Ordnance Survey Surveyors Drawings, BL 316, entitled "PARTS OF Cheshire, Shropshire, Flintshire and Denbighshire", demonstrates evidence for all of route T000669. The route is observed to commence at a point north west of "Cockshutt" marked on the map. The rote is shown un-named and uncoloured on the Ordnance Surveyor's Drawings and is depicted as

consisting of two parallel solid black lines. The route is observed to terminate at a junction with another route at a point south east of the commencement point.



7. Interpretation of Evidence from Individual Records

Evidence of status:

This evidence concerns the existence of a public right of way. The ARU's research establishes whether a way is described as "public" or "private" and whether public rights can be inferred from other information provided within the documentary source. Evidence of status is categorised as follows:

Category	Name	Significance
Α	Express Dedication	Supporting evidence
B(i)	Surveyor's Opinion / Strong	
	Reputation	
B(ii)	Inferred Dedication / Reputation	
С	Neutral	Status neutral
D Private		Contradictory evidence
E	Stopping Up	

The individual pieces of evidence which singly or together lead to a particular categorisation vary depending on the particular source being considered and are described in detail in Section 5 of the relevant Research Standard for that source.

The following items of evidence were found to relate to the status of the case file

route:

Document Group	Evidence Cat.	Document	Date	See Section	Code	Code Description
Non-OS Commercial Mapping	С	SHR Map R BAUGH 1808 sheet 1 To the Right Honourable EDWARD EARL OF POWLS Lord Lieutenant and Custos Rotulorum of the Counties of SALOP AND MONTGOMERY This MAP of SHROPSHIRE is humbly and respectfully dedicated by his LORDSHIPS obliged and obedient Servant ROBERT BAUGH	1808	6.1	NOS10	Route shown on map and described as non-0tatus specific in map key
Non-OS Commercial Mapping	B(ii)	SHR Map GREENWOODS 1827 - Map of the County of SALOP FROM AN ACTUAL SURVEY BY C. & J. GREENWOOD.	1827	6.2	NOS15	Shown on map as Driving Road or Crossroad
Ordnance Survey Records 1" Old Series	С	SHR Map Ordnance Survey Old Series 1": 1mile - Folder 1 1833 - 1835	1833 - 1835	6.3	OSM5	Route shown on OS 1" Old Series map
Tithe Survey Records	С	TNA Map IR 30/29/122 - MAP OF ELLESMERE IN TWENTY FIVE PARTS PART 21. PLAN OF THE TOWNSHIP OF COCKSHUTT AND CROSEMERE IN THE PARISH OF ELLESMERE AND COUNTY OF SALOP.	1839	6.4	TM3	Route shown on map not numbered specifically or within numbered parcel
Ordnance Survey Records 25" 1st Edition	С	BL Map Vol 687 (16) - Shropshire (Northern Division) Sheet XIII.16 - Ellesmere Parish	1874	6.6	OSM23	Route specifically numbered on plan Route un- named on map
		BL - Book of Reference to the Plan of the Parish of Ellesmere (Part of), Hundreds of Oswestry and Pimhill, Shropshire	1876	6.7	OSB5	Route described as non-status specific i.e 'Occupation Road' or 'Footpath'
Ordnance Survey Records 25" 2nd Edition	С	BL Map 1599 (16) - SECOND EDITION			OSM12	Route Shown on OS 2nd Edition 25" Map
		ds 25"	C 1901 SHROPSHIRE SHEET XIII. 16.	1900	6.8	OSM10

						Survey Characteristic s Sheet Route un-
					OSM9	named on map
Ordnance Survey Records 1" New Series	B(ii)	BL Maps 1175 (134.) sheet 138 - OS of England WEM	1902	6.9	OSM26	Route described as '3rd class metalled road' on key or Characteristic s Sheet
					OSM20	Route un- named on map
Finance Act Survey Records	B(i)	TNA Map IR 132/4/117 - Shropshire Sheet XIII.16 -Second Edition 1901	1909/1910	6.10	FA1	Route excluded from Hdtmt
Ordnance Survey Records Surveyors Drawings	С	BL Map 316 - PARTS OF Cheshire, Shropshire, Flintshire and Denbighshire.	Not given	6.11	OSD1	Route shown un-coloured on Ordnance Surveyors Drawing Route shown un-coloured on Ordnance Surveyors Drawing
		3			OSD4	Route un- named on Ordnance Surveyor's Drawing

Evidence of class:

This evidence refers to the type of rights enjoyed over the case file route. Evidence is recorded according to the traditional classes of public right of way recorded in documentary evidence: i.e. footpath, bridleway or carriageway. The status and class together may be identified clearly in a document (e.g. public footpath, private carriageway, etc.), but in other cases information on class may not be specified (e.g. "highway").

The following items of evidence were found to relate to the class of the case file route:

Document Group	Document	Date	Code	Code Description
	SHR Map R BAUGH			
	1808 sheet 1 To the			
	Right Honourable			
Non-OS Commercial	EDWARD EARL OF			
Mapping	POWLS Lord	1808	RC12	Road
Mapping	Lieutenant and			
	Custos Rotulorum of			
	the Counties of			
	SALOP AND			

	MONTGOMERY			
	This MAP of			
	SHROPSHIRE is			
	humbly and			
	respectfully			
	dedicated by his			
	LORDSHIPS obliged			
	and obedient			
	Servant ROBERT			
	BAUGH			
	SHR Map			
	GREENWOODS			
Non-OS Commercial	1827 - Map of the			
Mapping	County of SALOP	1827	RC12	Road
3	FROM AN ACTUAL			
	SURVEY BY C. & J.			
	GREENWOOD.			
Ordnance Survey	SHR Map Ordnance			
Records 1" Old	Survey Old Series	1833 - 1835	RC14	Unspecified
Series	1": 1mile - Folder 1	1000 - 1000	RC14	Onspecified
Selles	1833 - 1835			
	TNA Map IR			
	30/29/122 - MAP OF	1839	RC14	
	ELLESMERE IN			
	TWENTY FIVE			
	PARTS PART 21.			
o	PLAN OF THE			
Tithe Survey	TOWNSHIP OF			Unspecified
Records	COCKSHUTT AND			
	CROSEMERE IN			
	THE PARISH OF			
	ELLESMERE AND			
	COUNTY OF			
	SALOP.			
	BL Map Vol 687 (16)			
	- Shropshire			
	(Northern Division)	1874	RC14	Unspecified
	Sheet XIII.16 -			
	Ellesmere Parish			
Ordnance Survey	BL - Book of			
Records 25" 1st	Reference to the			
Edition	Plan of the Parish of			
	Ellesmere (Part of),	1876	RC12	Road
	Hundreds of	1070	1.012	Nodu
	Oswestry and			
	-			
	Pimhill, Shropshire			
Ordnance Survey	BL Map 1599 (16) -		RC14	Unspecified
Records 25" 2nd	SECOND EDITION	1900		
Edition	1901 SHROPSHIRE		RC12	Road
	SHEET XIII. 16.			

Ordnance Survey	BL Maps 1175			
Records 1" New	(134.) sheet 138 -	1902	RC12	Road
Series	OS of England WEM			
	TNA Map IR			
Finance Act Cumreu	132/4/117 -			
Finance Act Survey Records	Shropshire Sheet	1909/1910	RC14	Unspecified
	XIII.16 -Second			
	Edition 1901			
	BL Map 316 -			
Ordnance Survey	PARTS OF			
,	Cheshire,	Not given	DO44	l la annaifia d
Records Surveyors Drawings	Shropshire,	Not given	RC14	Unspecified
	Flintshire and			
	Denbighshire.			

Evidence of physical characteristics:

This evidence relates to the physical appearance of the case file route as recorded in documentary sources, even if these sources do not themselves contain evidence of the route's status or class.

Items of evidence relating to physical characteristics are recorded using a series of 'physical appearance' codes.

The following items of evidence were found to relate to the physical characteristics of the case file route:

Document Group	Document	Date	Code	Code Description
Non-OS Commercial Mapping	SHR Map R BAUGH 1808 sheet 1 To the Right Honourable EDWARD EARL OF POWLS Lord Lieutenant and Custos Rotulorum of the Counties of SALOP AND MONTGOMERY This MAP of SHROPSHIRE is humbly and respectfully dedicated by his LORDSHIPS obliged and obedient Servant ROBERT BAUGH	1808	PA1	two parallel solid black lines
Non-OS Commercial Mapping	SHR Map GREENWOODS 1827 - Map of the County of SALOP FROM AN	1827	PA1	two parallel solid black lines

	ACTUAL SURVEY BY			
	C. & J. GREENWOOD.			
Ordnance Survey Records 1" Old Series	SHR Map Ordnance Survey Old Series 1": 1mile - Folder 1 1833 - 1835	1833 - 1835	PA1	two parallel solid black lines
	TNA Map IR 30/29/122 -			
	MAP OF ELLESMERE			
	IN TWENTY FIVE			
	PARTS PART 21. PLAN			
Tithe Survey	OF THE TOWNSHIP OF	4000	DA4	two parallel solid
Records	COCKSHUTT AND	1839	PA1	black lines
	CROSEMERE IN THE			
	PARISH OF			
	ELLESMERE AND			
	COUNTY OF SALOP.			
	BL Map Vol 687 (16) -			
Ordnance Survey	Shropshire (Northern	1874	PA1	two parallel solid
Records 25" 1st	Division) Sheet XIII.16 -			black lines
Edition	Ellesmere Parish			
	DI Man 4500 (40)		DA4	two parallel solid
Ordnance Survey	BL Map 1599 (16) -		PA1	black lines
Records 25" 2nd	SECOND EDITION 1901	1900		one bold and one
Edition	SHROPSHIRE SHEET		PA11	fine solid parallel
	XIII. 16.			black lines
Ordnance Survey	BL Maps 1175 (134.)			two porallel collid
Records 1" New	sheet 138 - OS of	1902	PA1	two parallel solid black lines
Series	England WEM			Diack lines
Finance Act Survey	TNA Map IR 132/4/117 -			two parallel solid
Finance Act Survey Records	Shropshire Sheet XIII.16	1909/1910	PA1	black lines
	-Second Edition 1901			black lines
Ordnance Survey Records Surveyors	BL Map 316 - PARTS			
	OF Cheshire,	Not given	DA4	two parallel solid
	Shropshire, Flintshire	Not given	PA1	black lines
Drawings	and Denbighshire.			
L			L	1

Evidence of width:

This evidence relates to the legal width of the case file route – for example, legally defined widths (e.g. in Inclosure Awards).

There is no evidence to support a specific legal width for the route.

8. Overall Evaluation of Evidence

The evaluation of the evidence has been carried out in accordance with the Discovering Lost Ways Project's series of Research Standards (for specific references see Appendix A below).

Findings from the main documentary sources:

1. Tithe Survey Records

The Tithe Survey map demonstrates evidence for the route. The route is shown un-numbered and not within a numbered parcel therefore there is no evidence for the route is the associated apportionment.

2. Finance Act Survey Records

The Finance Act Survey map demonstrates evidence for the route. The route is shown on the map uncoloured and excluded from hereditaments. This suggests that the route was considered to be a public highway at the time of the Finance Act survey, but does not in itself provide evidence about the class of rights that existed over it.

3. Non-Ordnance Survey Commercial Mapping

The route is shown on two Non-Ordnance Survey Commercial maps. One Non-Ordnance Survey Commercial map (Greenwood's) demonstrates evidence for the route. The route is shown on the map and described in the map key under the heading "Cross Roads". For the purposes of DLW research, the identification of a route as a cross road is taken as evidence of reputation of the route as a highway, but is not taken in itself to provide evidence of the class of these rights above that of a bridleway. The other Non-OS Commercial map (Baugh's) describes the route under the heading "By-roads" in the map key.

4. Ordnance Survey Records

a. Ordnance Survey Surveyors Drawings

The Ordnance Survey Surveyors Drawings demonstrates evidence for the route. The route is shown uncoloured and un-named therefore the drawing only provides evidence for the physical presence of the route.

b. Ordnance Survey 1" Old Series

The Ordnance Survey 1" Old Series map demonstrates evidence for the route the physical presence of the route only.

c. Ordnance Survey 25" 1st Edition

The Ordnance Survey 25" 1st Edition demonstrates evidence for the route. The route is shown on the map specifically numbered with corresponding entry in the accompanying book of reference describing the route in a manner which fails to confer any indication of status, i.e. as a "Road".

d. Ordnance Survey 25" 2nd Edition

The Ordnance Survey 25" 2nd Edition demonstrates evidence for the route. The route is shown on the map and part of the length is described under the heading "Main Roads" in the 25" Ordnance Survey Characteristics Sheet. This is interpreted as providing neutral evidence of both status and class.

e. Ordnance Survey 1" Revised New Series

The Ordnance Survey 1" Revised New Series map demonstrates evidence for the route. The route is shown on the map and is described in the key under the heading "3rd Class Metalled Road". For the purpose of the Discovering Lost Ways Project research it has been agreed that the showing of routes as 1st, 2nd or 3rd class metalled roads on OS 1" Revised New Series maps will be taken as evidence of the existence of public vehicular rights. It is considered therefore that a public vehicular right of way existed over the route at the time of the survey.

Alignment of the case file route:

From the analysis of the early Non-Ordnance Survey Commercial map and modern Ordnance Survey maps the route does not appear to have changed alignment.

Evidence of Width:

There is no evidence to support a specific legal width for the route.

Contradictory evidence:

No contradictory evidence was found for the route.

Outcome of the evaluation:

Case file SH-057-001 was included in the research scope by the Discovering of Lost

Ways Project as the route is shown on the Ordnance Survey Explorer Mapping as an "Other Route with Public Access". The route is not currently recorded on the Definitive Map and Statement, but is adopted by Shropshire County Council and recorded on the List of Streets with the reference U1216/10.

From the documents examined it is possible to establish that the case file route is shown on the Finance Act Survey map uncoloured and excluded from hereditaments. This suggests that the route was considered to be a public highway at the time of the Finance Act Survey, but does not in itself provide evidence about the class of rights that existed over it. One Non-Ordnance Survey Commercial map (Greenwood's) describes the route under the heading "Cross Roads" in the map key. For the purposes of DLW research, the identification of a route as a cross road is taken as evidence of reputation of the route as a highway, but is not taken in itself to provide evidence of the class of these rights above that of a bridleway. The route is described under the heading "By-roads" on a further Non-Ordnance Survey Commercial map (Baugh's). The Ordnance Survey Records also support the existence of the route.

The Ordnance Survey 1" Revised New Series map demonstrates evidence for the route. The route is shown on the map and is described in the key under the heading "3rd Class Metalled Roads". For the purpose of the Discovering Lost Ways Project research it has been agreed that the showing of routes as 1st, 2nd or 3rd class metalled roads on OS 1" Revised New Series maps will be taken as evidence of the existence of public vehicular rights. It is considered therefore that a public vehicular right of way existed over the route at the time of the survey.

The evidence found meets the standards set out in Section 53 of the Wildlife & Countryside Act, 1981 that a public right of way subsists or is reasonably alleged to subsist and has therefore been categorised as "Strong", supporting the making of a definitive map modification order application to add the route to the Definitive Map.

Appendix A - Methodological Statement

A series of technical papers describing the standard for research carried out by the Archive Research Unit have been developed. The DLW Research Standards provide a basis for quality assurance of evidence reports produced by the ARU and the accreditation of any lost ways claims made by Natural England.

The following Research Standard technical papers were used to develop this evidence report:

Technical paper

Discovering Lost Ways Research Standard 2.0: Research Scope

Discovering Lost Ways Research Standard 3.2: Tithe Survey Records

Discovering Lost Ways Research Standard 3.3: Finance Act Survey Records

Discovering Lost Ways Research Standard 3.7: Ordnance Survey Records

Discovering Lost Ways Research Standard 3.8: Non-OS Commercial Mapping

Discovering Lost Ways Research Standard 4.0: Combining & Evaluating Evidence

Appendix B - Acknowledgements

In reproducing certain images from historic documents contained within this report

the following copyright terms and conditions apply:

The National Archives

Images reproduced by courtesy of The National Archives, London, England.

www.nationalarchives.gov.uk

The National Archives gives no warranty as to the accuracy, completeness or fitness

for the purpose of the information provided.

Images may be used only for purposes of research, private study or

education. Applications for any other use should be made to The National Archives

Image Library, Kew, Richmond, Surrey, TW9 4DU. Infringement of the above

condition may result in legal action.

Landmark Information Group

© And database right "Crown copyright and Landmark Information Group Ltd" (all

rights reserved 2007).

Historic Ordnance Survey

Where out of copyright images are reproduced from historic Ordnance Survey

material the appropriate catalogue reference number and date of publication are

indicated.

Case File: SH/057/001, Surveying Authority: Shropshire County Council

30