

#### APPLICATION FORM

## FOR A MODIFICATION TO THE DEFINITIVE MAP AND STATEMENT WILDLIFE AND COUNTRYSIDE ACT 1981

To: The Outdoor Recreation Manager, Outdoor Recreation, Shropshire Council, Shirehall, Abbey Foregate, Shrewsbury. SY2 6ND

I, Will Steel, for and on behalf of the British Horse Society, of Abbey Park, Stareton, Kenilworth, Warwickshire. CV8 2XZ.

hereby apply for an order under Section 53(2) of the Wildlife and Countryside Act 1981 modifying the Definitive Map and Statement for the area by:-

**Adding** the *bridleway* which runs from Point A (OSGR SJ4352 2740) to Point B (OSGR SJ4382 2834) **and** shown on the map accompanying this application.

I attach copies of the following documentary evidence [including statement of witnesses] in support of this application:-

- Natural England Discovering Lost Ways Case File DWL SH-057-005BHS which contains copies of the following documents or extracts thereof:
- Ordnance Survey Surveyors Drawings, BL 320 (E), entitled "PART of SHROPSHIRE", dated 1827
- Tithe Map, TNA IR 30/29/122, entitled "MAP OF ELLESMERE IN TWENTY FIVE PARTS PART 21. PLAN OF THE TOWNSHIP OF COCKSHUTT AND CROSEMERE IN THE PARISH OF ELLESMERE AND COUNTY OF SALOP.", dated 1839
- Ordnance Survey 25" 1st Edition, BL Vol 698 (4), entitled "Shropshire (Northern Division) Sheet XX.4 -Ellesmere Parish", dated 1874
- Ordnance Survey 25" 1st Edition Book of Reference, BL, entitled "Book of Reference to the Plan of the Parish of Ellesmere (Part of), Hundreds of Oswestry and Pimhill, Shropshire", dated 1876
- Ordnance Survey 25" 1st Edition Book of Reference, BL, entitled "Book of Reference to the Plan of the Parish of Ellesmere (Part of), Hundreds of Oswestry and Pimhill, Shropshire", dated 1876
- Ordnance Survey 25" 2nd Edition, BL 1600 (44), entitled "SECOND EDITION 1901 SHROPSHIRE SHEET XX. 4", dated 1900
- Ordnance Survey 1" New Series, BL Maps 1175 (134.) sheet 138, entitled "OS of England WEM", dated 1902
- Finance Act Survey Map, TNA IR 132/4/168, entitled "Shropshire Sheet XX.8 Second Edition 1902", dated 1909/1910

I/We understand that the information I/we have provided may be imparted to third parties.

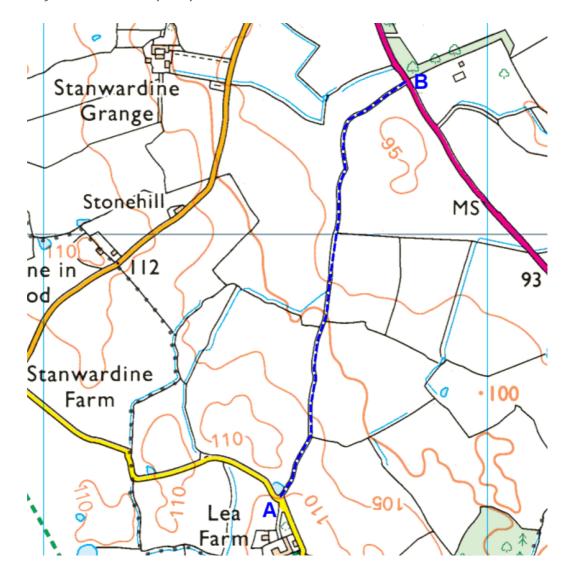
Signed:	Date:27/8/2020

#### Wildlife and Countryside Act 1981

# Map to Accompany Definitive Map Modification Order Application

For a route at Lea Farm in the Parish of Cockshutt, Shropshire to be shown as a Public Bridleway

Applicant's Reference: DLW SH/057/005



27 / 08 / 2020

Map produced from extract of Ordnance Survey 1:25,000 scale mapping. When printed on A4 paper, the scale will be not less than 1:25,000 and thus meets the requirement of regulation 2 and regulation 8(2) of The Wildlife and Countryside (Definitive Maps and Statements)



Client:

## Natural England Discovering Lost Ways Project

Case File Ref. No.	SH/057/005
Case File Rel. NO.	30/03//003
Name	Un-named
Historic County	Shropshire
Sub-Unit	Shropshire Sub-unit 1
Parish(es)	Cockshutt
Surveying Authority	Shropshire County Council
Definitive Map Ref. No.	None
Other Designation(s)	None
Ref. No.	INOTIC
Route Length	1051 metres
OS 1:10,000 Sheet(s)	SJ42NW
Grid Ref (start)	SJ4352 2740
Grid Ref (end)	SJ4382 2834
ARU ASSESSMENT OUT	СОМЕ
Status/Class	Public carriageway
Strength	Strong
Comment	Excluded from hereditaments on the Finance Act Survey map and described as a '3rd class metalled road' on the OS 1" New Series.

Date:

02 May 2008

LandAspects Rowan House Lloyd Drive Ellesmere Port Cheshire CH65 9HQ

### **Table of Contents**

1.	Summary of Findings	5
2.	Description of Route	6
3.	Location Plan	7
4.	Current Definitive Paths	8
5.	Case File Route Map	9
6.	Details of Documentary Evidence	10
7.	Interpretation of Evidence from Individual Records	25
8.	Overall Evaluation of Evidence	31
App	oendix A - Methodological Statement	34
App	pendix B - Acknowledgements	35

#### 1. Summary of Findings

Case file SH/057/005 was included in the research scope by the Discovering Lost Ways Project during the course of research due to the discovery of evidence suggesting the existence of a public right of way.

From the documents examined it is possible to establish that the case file route is shown on the Finance Act Survey map uncoloured and excluded from hereditaments. This suggests that the route was considered to be a public highway at the time of the Finance Act Survey, but does not in itself provide evidence about the class of rights that existed over it.

The Ordnance Survey 1" Revised New Series map demonstrates evidence for the route. The route is shown on the map and is described in the key under the heading "3rd class metalled road". For the purpose of the Discovering Lost Ways Project research it has been agreed that the showing of routes as 1<sup>st</sup>, 2nd and 3rd class metalled roads on OS 1" New Series maps will be taken as evidence of public vehicular rights. It is considered therefore that a public vehicular right of way existed over the route at the time of the survey. The class of public carriageway is therefore considered to be appropriate.

The evidence found meets the standards set out in Section 53 of the Wildlife & Countryside Act, 1981 that a public right of way subsists or is reasonably alleged to subsist and therefore been categorised as "Strong", supporting the making of a definitive map modification order application to add the route to the definitive map.

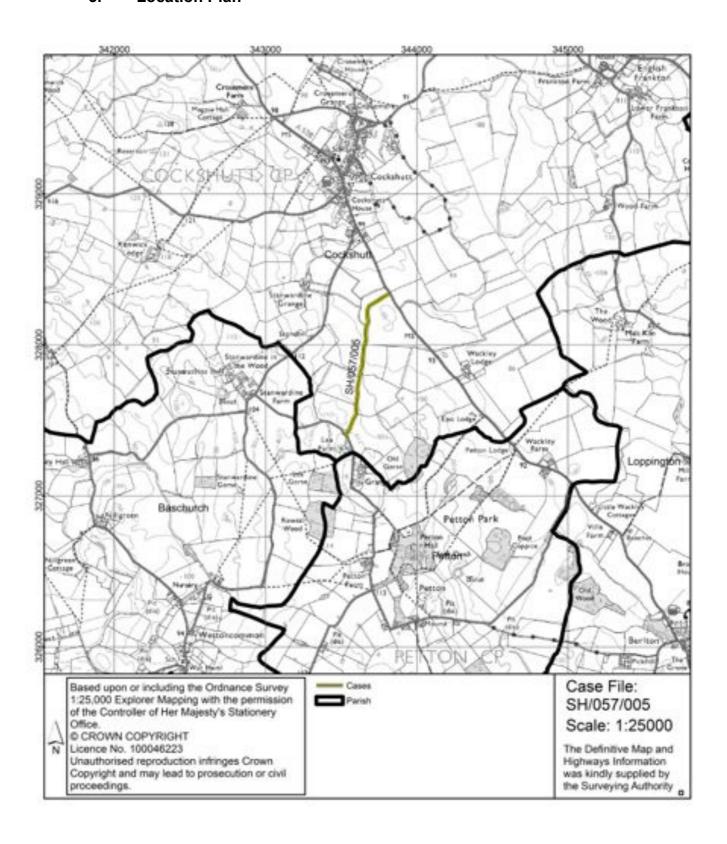
### 2. Description of Route

The route begins at a junction with U1324/10 (the reference given on Shropshire County Council's List of Streets) at coordinate SJ4352 2740 (point A on the Case File Route Map). The route then heads in a northerly direction, to where it terminates at a junction with the A528 (which has been given the reference A528/100 on Shropshire County Council's List of Streets) at coordinate SJ4382 2834 (point B on the Case File Route Map).

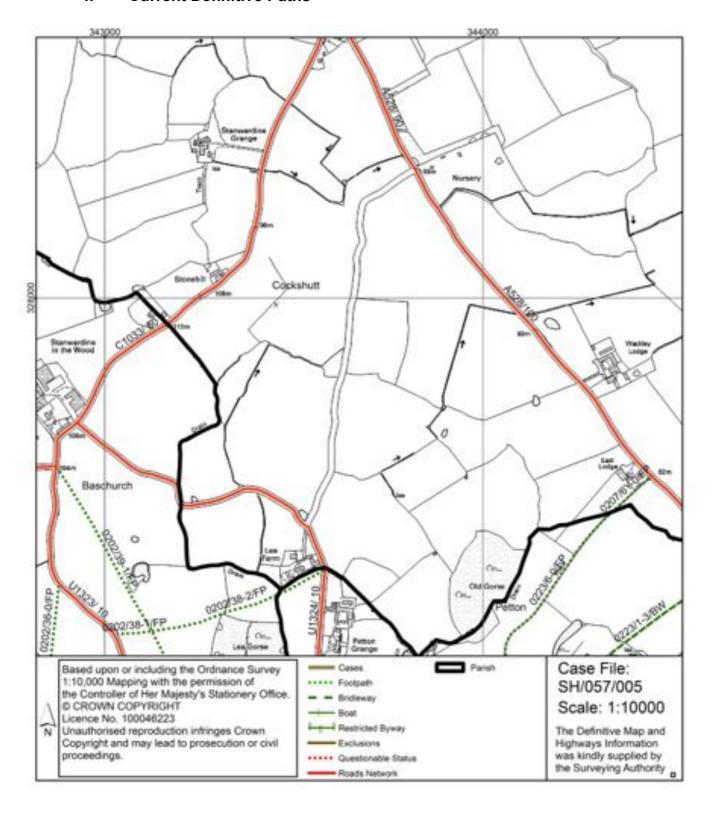
The route has a length of 1051 metres.

During the research process, the whole of the case file reference number SH/057/005 was identified with the case route number T000665. Both references are used in section 6 of this report. Where supporting evidence or conflicting evidence is being described, the case route number is used (in bold). Where there is no evidence the case file reference number is used (plain text).

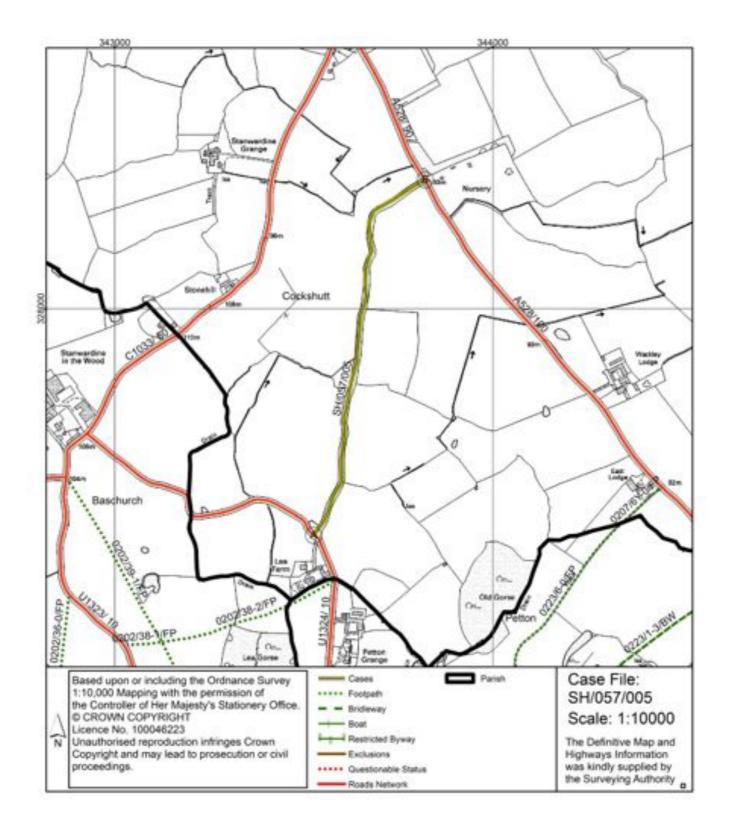
#### 3. Location Plan



#### 4. Current Definitive Paths



## 5. Case File Route Map



## 6. Details of Documentary Evidence

Records were examined at the locations detailed in the following table. A reference code has been allocated to each archive.

Archive	Address	Reference code
British Library	The British Library, St Pancras, 96	BL
Difficial Cibrary	Euston Road, London, NW1 2DB	BL .
Shropshire Record	Castle Gates,	
Office	Shrewsbury,	SHR
Office	SY1 2AQ.	
House of Lords	Parliamentary Archives, HLRO,	
Records Office	London, SW1A 0PW, United	HLRO
Records Office	Kingdom	
	LandAspects, Rowan House, Lloyd	
LandAspects	Drive. Ellesmere Port, Cheshire,	LA
	CH65 9HQ	
The National Archives	The National Archives, Kew,	TNA
The National Alchives	Richmond, Surrey, TW9 4DU	IIVA

The following records were examined as part of the research programme. The documents are listed in chronological order. Those documents that are considered to contain relevant evidence for case SH/057/005 are shown in **bold**. This information is arranged in a standard format as follows:

Document Type, the Archive Reference Code, followed by the Document Reference Code, the Title and Date.

Where a document was researched at the British Library (with an archive reference code BL) no digital image was captured.

The Ordnance Survey 25" 1st and 2nd Edition image tiles (© And database right "Crown copyright and Landmark Information Group Ltd" all rights reserved 2007) included within each case file may not, on occasions, exactly reflect the original versions that have been used for research purposes. The original maps held at the British Library may not always be identical in extent and content to the image tiles

provided by Landmark. The image tiles can therefore only be used as a guide as to what the original document held at the British Library depicted. If the reader of the case files wishes to qualify any statements that have been in the file then they should consult versions held at the British Library.

1. Non-Ordnance Survey Commercial Map, SHR R BAUGH 1808 sheet 1, entitled "To the Right Honourable EDWARD EARL OF POWIS Lord Lieutenant and Custos Rotulorum of the Counties of SALOP AND MONTGOMERY This MAP of SHROPSHIRE is humbly and respectfully dedicated by his LORDSHIPS obliged and obedient Servant ROBERT BAUGH", dated 1808, covers the area but demonstrates no evidence for case SH/057/005.



2. Non-Ordnance Survey Commercial Map, SHR GREENWOODS 1827, entitled "Map of the County of SALOP FROM AN ACTUAL SURVEY Made in the Years 1826 & 1827 BY C. & J. GREENWOOD, Most Respectfully Dedicated To The NOBILITY, CLERGY & GENTRY OF Shropshire, By THE PROPRIETORS GREENWOOD, PRINGLE & Co. Regent Street. Pall Mall.... ", dated 1827, covers the area but demonstrates no evidence for case SH/057/005.




- 3. Ordnance Survey Surveyors Drawings, BL 320 (E), entitled "PART of SHROPSHIRE", dated 1827, demonstrates evidence for all of route T000665. The route is observed to commence at a point south of "Cockshutt" on the map. The route is shown uncoloured and un-named on the Ordnance Surveyor's Drawings and is depicted as consisting of two parallel solid black lines. The route is observed to terminate at a point north east of the commencement point.
- 4. Ordnance Survey 1" Old Series, SHR Ordnance Survey Old Series 1": 1mile, entitled "Folder 1 1833 1835", dated 1833 1835, demonstrates evidence for all of route T000665. The route is observed to commence at a point south west of "The Lea" marked on the map. The route is shown on the map and is depicted as consisting of two parallel solid black lines. The route is observed to terminate at its junction with the main route running south east from "Cockshut" on the map.





5. Tithe Map, TNA IR 30/29/122, entitled "MAP OF ELLESMERE IN TWENTY FIVE PARTS PART 21. PLAN OF THE TOWNSHIP OF COCKSHUTT AND CROSEMERE IN THE PARISH OF ELLESMERE AND COUNTY OF SALOP.", dated 1839, demonstrates evidence for part of route T000665. The route is

observed to commence at the south eastern corner of parcel number "75" on the map. The route is shown but is un-numbered and not within a numbered parcel and is depicted as consisting of two parallel solid black lines. The route is observed to terminate at a junction with another route at the northernmost point of parcel number "55" on the map.

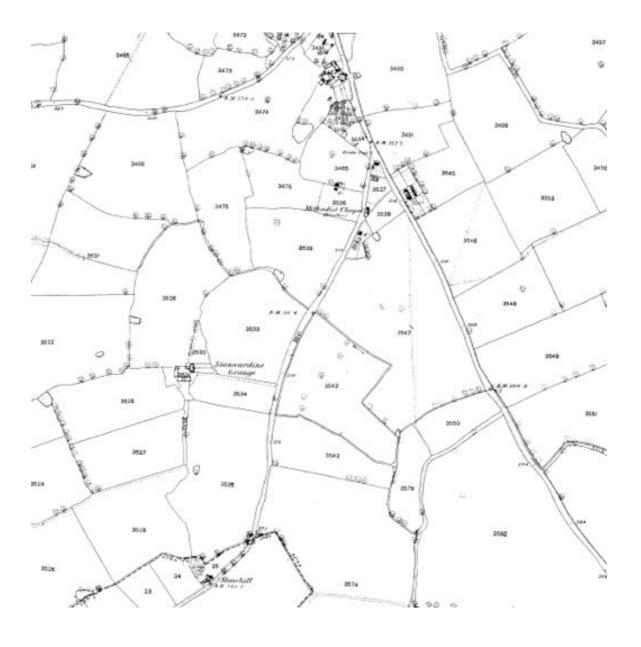


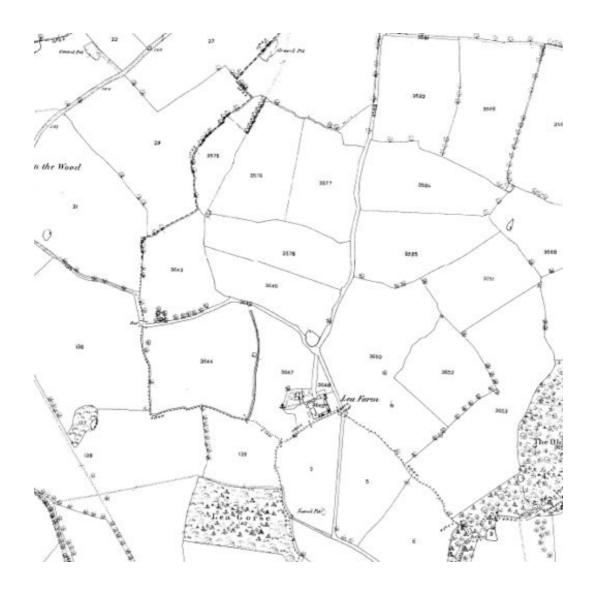
6. Tithe Apportionment, TNA IR 29/29/122, entitled "APPORTIONMENT of the RENT-CHARGE in lieu of TITHES in the Parish of Ellesmere in the County of Salop.", dated 1839, covers the area but demonstrates no evidence for case SH/057/005.



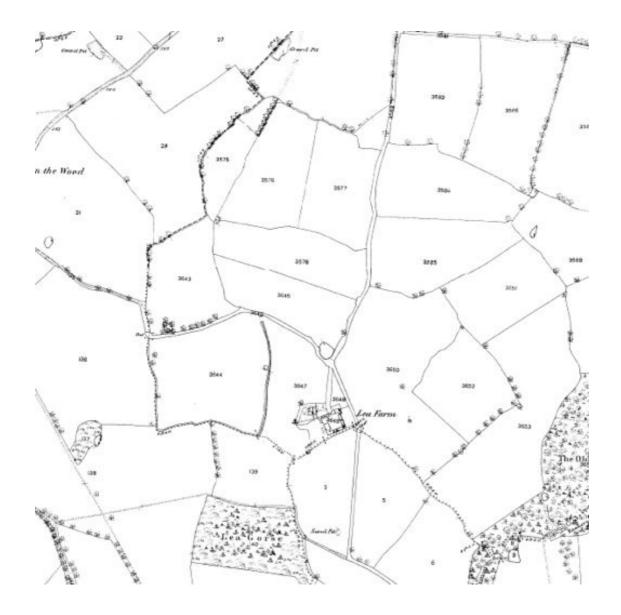


7. Ordnance Survey 25" 1st Edition, BL Vol 698 (4), entitled "Shropshire (Northern Division) Sheet XX.4 - Ellesmere Parish", dated 1874, demonstrates evidence for part of route T000665. The route is observed to commence to the east of parcel number "3578" on the map (map sheet 30SJ4327). The route is shown on the map and is depicted as consisting of two parallel solid black lines. The route is shown on the map and is specifically numbered "3583" but is un-named. The route is observed to terminate at the junction with another route on the east side of parcel number "3550" on the map (map sheet 30SJ4328).



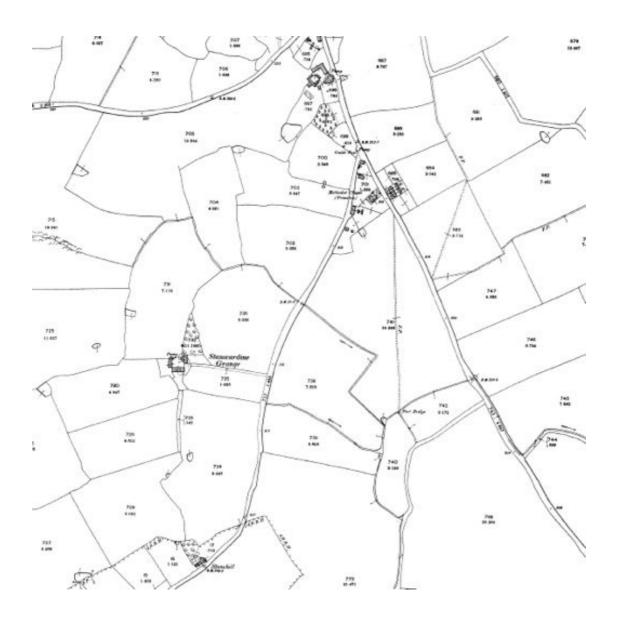


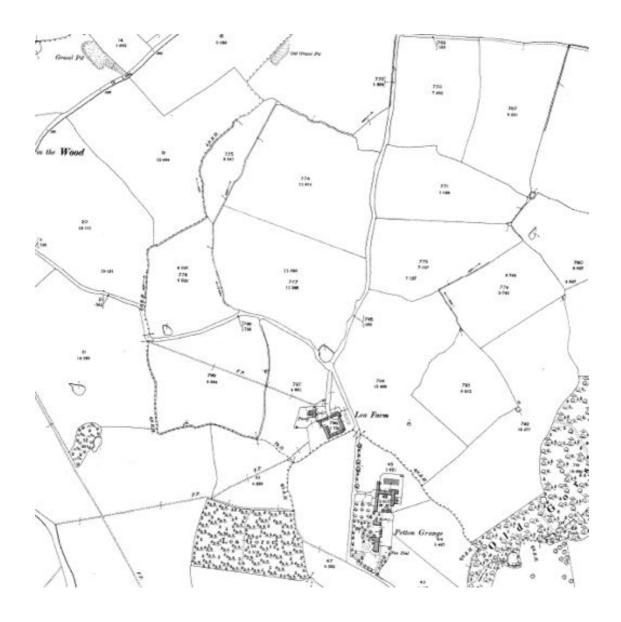
8. Ordnance Survey 25" 1st Edition, BL Vol 689 (11), entitled "Shropshire (Northern Division) Sheet XX.8 - Petton, Baschurch & Ellesmere Parishes", dated 1874 & 1880, demonstrates evidence for part of route T000665. The route is observed to commence at the westernmost point of parcel number "3650" on the map. The route is shown on the map and is depicted as consisting of two parallel solid black lines. The route is shown on the map and specifically numbered "3583" but is un-named. The route is observed to terminate at a point west of parcel number "3585" on the map.



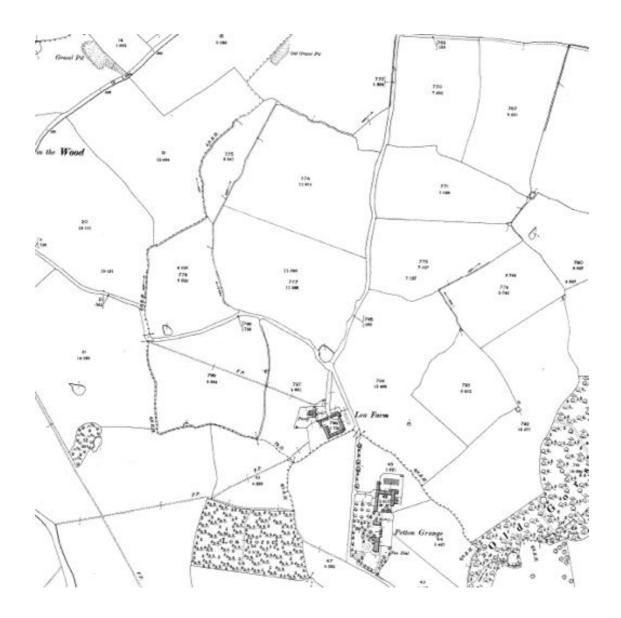
- 9. Ordnance Survey 25" 1st Edition Book of Reference, BL, entitled "Book of Reference to the Plan of the Parish of Ellesmere (Part of), Hundreds of Oswestry and Pimhill, Shropshire", dated 1876, demonstrates evidence for all of route T000665. The route is described in a manner which fails to confer any indication of status, i.e. as "Road" on page "48", in parcel number "3583".
- 10. Ordnance Survey 25" 1st Edition Book of Reference, BL, entitled "Book of Reference to the Plan of the Parish of Baschurch, Shropshire-(Northern Division)", dated 1882, covers the area but demonstrates no evidence for case SH/057/005.
- 11. Ordnance Survey 25" 2nd Edition, BL 1600 (44), entitled "SECOND EDITION 1901 SHROPSHIRE SHEET XX. 4", dated 1900, demonstrates evidence for part of route T000665. The route is observed to commence at a point east of parcel

number "777" on the map (map sheet 30SJ4327). The route is shown on the map and is depicted as consisting of two parallel solid black lines. The route is shown on the map but is un-named. The route is observed to terminate at the junction with another route at the eastern corner of parcel number "742" on the map (map sheet 30SJ4328).





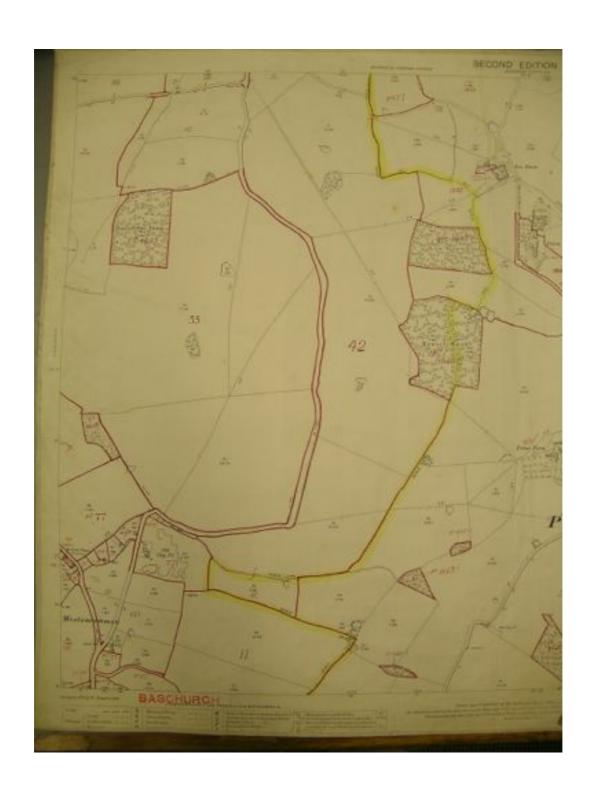
12. Ordnance Survey 25" 2nd Edition, BL 1600 (48), entitled "SECOND EDITION 1902 SHROPSHIRE SHEET XX. 8.", dated 1900, demonstrates evidence for part of route T000665. The route is observed to commence at the south east point of parcel number "777" on the map. The route is shown on the map un-named and is depicted as consisting of two parallel solid black lines. The route is observed to terminate at the eastern point of parcel number "777" on the map.



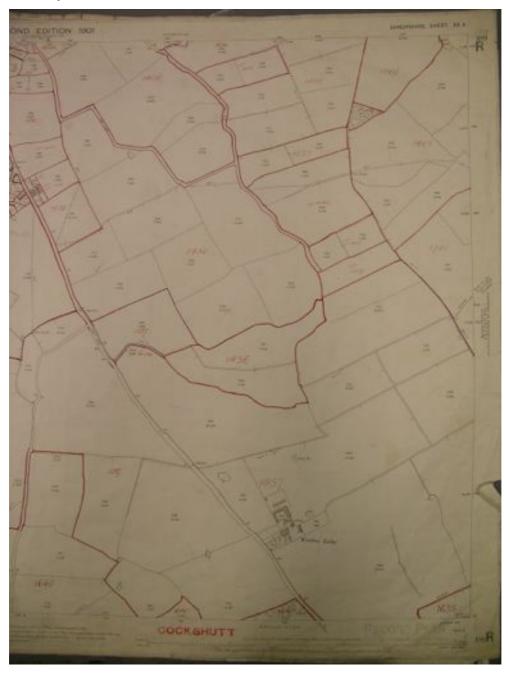
13. Ordnance Survey 1" New Series, BL Maps 1175 (134.) sheet 138, entitled "OS of England WEM", dated 1902, demonstrates evidence for all of route T000665. The route is observed to commence at "Lea Fm" on the map. The route is shown on the map and is depicted as consisting of two parallel solid black lines and is described in the key under the heading "3rd class metalled road". The route is shown on the map but is un-named. The route is observed to terminate at the "g" of "Grange" marked on the map.

14. Finance Act Survey Map, TNA IR 132/4/168, entitled "Shropshire Sheet XX.8 - Second Edition 1902", dated 1909/1910, demonstrates evidence for part of route T000665. The route is observed to commence at the westernmost point of OS parcel number "794" on the map. The route is shown uncoloured and excluded from hereditaments. The route is observed to terminate on this map at the north east corner of OS parcel number "777" on the map.





15. Finance Act Survey Map, TNA IR 132/4/194, entitled "Shropshire Sheet XX.4 - Second Edition 1901", dated 1909/1910, demonstrates evidence for part of route T000665. The route is observed to commence at the south west corner of OS parcel number "778" on the map. The route is shown uncoloured and excluded from hereditaments. The route is observed to terminate at the junction with another route at the east corner of OS parcel number "742" on the map.





#### 7. Interpretation of Evidence from Individual Records

#### **Evidence of status:**

This evidence concerns the existence of a public right of way. The ARU's research establishes whether a way is described as "public" or "private" and whether public rights can be inferred from other information provided within the documentary source. Evidence of status is categorised as follows:

Category	Name	Significance
Α	Express Dedication	Supporting evidence
B(i)	Surveyor's Opinion / Strong	
	Reputation	
B(ii)	Inferred Dedication / Reputation	
С	Neutral	Status neutral
D	Private	Contradictory evidence
E	Stopping Up	

The individual pieces of evidence which singly or together lead to a particular categorisation vary depending on the particular source being considered and are described in detail in Section 5 of the relevant Research Standard for that source.

The following items of evidence were found to relate to the status of the case file route:

Document Group	Evidence Cat.	Document	Date	See Section	Code	Code Description
Ordnance Survey Records Surveyors Drawings	C	SHR Map 320 (E) - PART of SHROPSHIR E	1827	6.3	OSD1	Route shown un-coloured on Ordnance Surveyors Drawing Route shown un-coloured on Ordnance Surveyors Drawing
					OSD4	Route un- named on Ordnance Surveyor's Drawing
Ordnance Survey Records 1" Old Series	С	SHR Map Ordnance Survey Old Series 1": 1mile - Folder 1 1833 - 1835	1833 - 1835	6.4	OSM5	Route shown on OS 1" Old Series map
Tithe Survey Records	С	TNA Map IR 30/29/122 - MAP OF ELLESMERE IN TWENTY FIVE PARTS PART 21. PLAN OF THE TOWNSHIP OF COCKSHUTT AND CROSEMER E IN THE PARISH OF ELLESMERE AND COUNTY OF SALOP.	1839	6.5	ТМЗ	Route shown on map not numbered specifically or within numbered parcel
		BL Map Vol 698 (4) - Shropshire (Northern Division)	1874	6.7	OSM6	Route Shown on OS 1st Edition 25" Map
Ordnance		Sheet XX.4 - Ellesmere Parish			OSM2	Route un- named on map
Survey Records 25" 1st Edition	С	BL Map Vol 689 (11) - Shropshire (Northern			OSM6	Route Shown on OS 1st Edition 25" Map
		Division) Sheet XX.8 - Petton, Baschurch & Ellesmere Parishes	1874 & 1880	6.8	OSM2	Route un- named on map
Ordnance Survey Records 25" 1st Edition BOR	С	BL Book - Book of Reference to the Plan of the Parish of Ellesmere (Part of),	1876	6.9	OSB5	Route described as non-status specific i.e 'Occupation Road' or 'Footpath'

		Hundreds of Oswestry and				
		Pimhill, Shropshire				
		BL Map 1600 (44) - SECOND EDITION	1900	6.11	OSM12	Route Shown on OS 2nd Edition 25" Map
Ordnance Survey	С	1901 SHROPSHIR E SHEET XX. 4	.000	J	OSM9	Route un- named on map
Records 25" 2nd Edition	C	BL Map 1600 (48) - SECOND EDITION	1900	6.12	OSM12	Route Shown on OS 2nd Edition 25" Map
		1902 SHROPSHIR E SHEET XX. 8.	0.12	OSM9	Route un- named on map	
Ordnance Survey Records 1" New Series	B(ii)	BL Maps 1175 (134.) sheet 138 - OS of England	1902	6.13	OSM26	Route described as '3rd class metalled road' on key or Characteristic s Sheet
		WEM			OSM20	Route un- named on map
Finance Act Survey Records	B(i)	TNA Map IR 132/4/168 - Shropshire Sheet XX.8 - Second Edition 1902	1909/1910	6.14	FA1	Route excluded from Hdtmt
Finance Act Survey Records	B(i)	TNA Map IR 132/4/194 - Shropshire Sheet XX.4 - Second Edition 1901	1909/1910	6.15	FA1	Route excluded from Hdtmt

#### **Evidence of class:**

This evidence refers of the type of rights enjoyed over the case file route. Evidence is recorded according to the traditional classes of public right of way recorded in documentary evidence: i.e. footpath, bridleway or carriageway. The status and class together may be identified clearly in a document (e.g. public footpath, private carriageway, etc.), but in other cases information on class may not be specified (e.g. "highway").

The following items of evidence were found to relate to the class of the case file route:

Document Group	Document	Date	Code	Code Description
Ordnance Survey	SHR Map 320 (E) -			
Records Surveyors	PART of	1827	RC14	Unspecified
Drawings	SHROPSHIRE			
Ordnance Survey	SHR Map Ordnance	1833 - 1835	RC14	Unspecified

Records 1" Old	Survey Old Series			
Series	1": 1mile - Folder 1			
	1833 - 1835			
	TNA Map IR			
	30/29/122 - MAP OF			
	ELLESMERE IN			
	TWENTY FIVE			
	PARTS PART 21.			
	PLAN OF THE			
Tithe Survey	TOWNSHIP OF	1839	RC14	Unspecified
Records	COCKSHUTT AND			
	CROSEMERE IN			
	THE PARISH OF			
	ELLESMERE AND			
	COUNTY OF			
	SALOP.			
	BL Map Vol 698 (4) -			
Ordnance Survey	Shropshire			
Records 25" 1st	(Northern Division)	1874	RC14	Unspecified
Edition	Sheet XX.4 -			2
	Ellesmere Parish			
	BL Map Vol 689 (11)			
	- Shropshire			
Ordnance Survey	(Northern Division)			
Records 25" 1st	Sheet XX.8 - Petton,	1874 & 1880	RC14	Unspecified
Edition	Baschurch &			
	Ellesmere Parishes			
	BL Book - Book of			
	Reference to the			
Ordnance Survey	Plan of the Parish of			
Records 25" 1st	Ellesmere (Part of),	1876	RC12	Road
Edition BOR	Hundreds of			. 1000
Edition Bort	Oswestry and			
	Pimhill, Shropshire			
	BL Map 1600 (44) -			
Ordnance Survey	SECOND EDITION			
Records 25" 2nd	1901 SHROPSHIRE	1900	RC14	Unspecified
Edition	SHEET XX. 4			
	BL Map 1600 (48) -			
Ordnance Survey	SECOND EDITION			
Records 25" 2nd	1902 SHROPSHIRE	1900	RC14	Unspecified
Edition	SHEET XX. 8.			
Ordnance Survey	BL Maps 1175			
Records 1" New	(134.) sheet 138 -	1902	RC12	Road
Series	OS of England WEM	1302	1.012	Noau
Genes	TNA Map IR			
	132/4/168 -			
Finance Act Survey		1909/1910	RC14	Unspecified
Records	Shropshire Sheet	1909/1910	KC14	onspecified
	XX.8 - Second Edition 1902			
	EuiliOII 1902			

	TNA Map IR			
Finance Act Survey	132/4/194 -			
Finance Act Survey	Shropshire Sheet	1909/1910	RC14	Unspecified
Records	XX.4 - Second			
	Edition 1901			

#### **Evidence of physical characteristics:**

This evidence relates to the physical appearance of the case file route as recorded in documentary sources, even if these sources do not themselves contain evidence of the route's status or class.

Items of evidence relating to physical characteristics are recorded using a series of 'physical appearance' codes.

The following items of evidence were found to relate to the physical characteristics of the case file route:

Document Group	Document	Date	Code	Code Description
Ordnance Survey	SHR Map 320 (E) -			two parallel solid
Records Surveyors	PART of	1827	PA1	black lines
Drawings	SHROPSHIRE			black lilles
Ordnance Survey	SHR Map Ordnance			
Records 1" Old	Survey Old Series	1833 - 1835	PA1	two parallel solid
Series	1": 1mile - Folder 1	1033 - 1033	PAI	black lines
Series	1833 - 1835			
	TNA Map IR			
	30/29/122 - MAP OF			
	ELLESMERE IN			
	TWENTY FIVE			
	PARTS PART 21.	1839 PA1		
Title - Owner	PLAN OF THE			two porallel colid
Tithe Survey	TOWNSHIP OF		two parallel solid	
Records	COCKSHUTT AND			black lines
	CROSEMERE IN			
	THE PARISH OF			
	ELLESMERE AND			
	COUNTY OF			
	SALOP.			
	BL Map Vol 698 (4) -			
Ordnance Survey	Shropshire			two porallal calid
Records 25" 1st	(Northern Division)	1874	PA1	two parallel solid
Edition	Sheet XX.4 -			black lines
	Ellesmere Parish			
Ordnance Survey	BL Map Vol 689 (11)			tuo parallal aclid
Records 25" 1st	- Shropshire	1874 & 1880	PA1	two parallel solid
Edition	(Northern Division)			black lines

	Sheet XX.8 - Petton, Baschurch & Ellesmere Parishes			
Ordnance Survey Records 25" 2nd Edition	BL Map 1600 (44) - SECOND EDITION 1901 SHROPSHIRE SHEET XX. 4	1900	PA1	two parallel solid black lines
Ordnance Survey Records 25" 2nd Edition	BL Map 1600 (48) - SECOND EDITION 1902 SHROPSHIRE SHEET XX. 8.	1900	PA1	two parallel solid black lines
Ordnance Survey Records 1" New Series	BL Maps 1175 (134.) sheet 138 - OS of England WEM	1902	PA1	two parallel solid black lines

#### **Evidence of width:**

This evidence relates to the legal width of the case file route – for example, legally defined widths (e.g. in Inclosure Awards).

There is no evidence to support a legal width for the route.

#### 8. Overall Evaluation of Evidence

The evaluation of the evidence has been carried out in accordance with the Discovering Lost Ways Project's series of Research Standards (for specific references see Appendix A below).

#### Findings from the main documentary sources:

#### 1. Tithe Survey Records

The Tithe Survey map demonstrates evidence for the route. The route is shown but is un-numbered and not within a numbered parcel therefore there is no evidence for the route in the associated apportionment.

#### 2. Finance Act Survey Records

The Finance Act Survey map demonstrates evidence for the route. The route is shown uncoloured and excluded from hereditaments. This suggests that the route was considered to be a public highway at the time of the Finance Act Survey, but does not in itself provide evidence about the class of rights that existed over it.

#### 3. Ordnance Survey Records

#### a. Ordnance Survey Surveyors Drawings

The Ordnance Survey Surveyors Drawing demonstrates evidence for the route as a physical feature only. The route is shown un-named and uncoloured on the Ordnance Surveyor's Drawing.

#### b. Ordnance Survey 1" Old Series

The Ordnance Survey 1" Old Series Map demonstrates evidence for the route. The route is shown on the map and is depicted as consisting of two parallel solid black lines.

#### c. Ordnance Survey 25" 1st Edition

The Ordnance Survey 25" 1st Edition demonstrates evidence for the route over two sheets. The route is shown on the map specifically numbered. The accompanying book of reference describes the route in a manner which fails to confer any indication of status, i.e. as "Road" on page "48", in parcel number "3583".

#### d. Ordnance Survey 25" 2nd Edition

The Ordnance Survey 25" 2nd Edition demonstrates evidence for the route over two sheets. The route is shown on the map un-named therefore the object name book has not been examined.

#### e. Ordnance Survey 1" Revised New Series

The Ordnance Survey 1" Revised New Series map demonstrates evidence for the route. The route is shown on the map and is described in the key under the heading "3rd class metalled road". For the purpose of the Discovering Lost Ways Project research it has been agreed that the showing of routes as 1<sup>st</sup>, 2nd and 3rd class metalled roads on OS 1" New Series maps will be taken as evidence of public vehicular rights. It is considered therefore that a public vehicular right of way existed over the route at the time of the survey.

#### Alignment of the case file route:

From the analysis of the Tithe Survey map and modern Ordnance Survey maps the route does not appear to have changed alignment.

#### **Evidence of Width:**

There is no evidence to support a legal width for the route.

#### **Contradictory evidence:**

No contradictory evidence was found for the route.

#### Outcome of the evaluation:

Case file SH/057/005 was included in the research scope by the Discovering Lost Ways Project during the course of research due to the discovery of evidence suggesting the existence of a public right of way.

From the documents examined it is possible to establish that the case file route is shown on the Finance Act Survey map uncoloured and excluded from hereditaments. This suggests that the route was considered to be a public highway at the time of the Finance Act Survey, but does not in itself provide evidence about the class of rights that existed over it.

The Ordnance Survey 1" Revised New Series map demonstrates evidence for the route. The route is shown on the map and is described in the key under the heading "3rd class metalled road". For the purpose of the Discovering Lost Ways Project research it has been agreed that the showing of routes as 1<sup>st</sup>, 2nd and 3rd class

metalled roads on OS 1" New Series maps will be taken as evidence of public vehicular rights. It is considered therefore that a public vehicular right of way existed over the route at the time of the survey. The class of public carriageway is therefore considered to be appropriate.

The evidence found meets the standards set out in Section 53 of the Wildlife & Countryside Act, 1981 that a public right of way subsists or is reasonably alleged to subsist and therefore been categorised as "Strong", supporting the making of a definitive map modification order application to add the route to the definitive map.

#### **Appendix A - Methodological Statement**

A series of technical papers describing the standard for research carried out by the Archive Research Unit have been developed. The DLW Research Standards provide a basis for quality assurance of evidence reports produced by the ARU and the accreditation of any lost ways claims made by Natural England.

The following Research Standard technical papers were used to develop this evidence report:

#### **Technical paper**

Discovering Lost Ways Research Standard 2.0: Research Scope

Discovering Lost Ways Research Standard 3.2: Tithe Survey Records

Discovering Lost Ways Research Standard 3.3: Finance Act Survey Records

Discovering Lost Ways Research Standard 3.7: Ordnance Survey Records

Discovering Lost Ways Research Standard 4.0: Combining & Evaluating Evidence

Appendix B - Acknowledgements

In reproducing certain images from historic documents contained within this report

the following copyright terms and conditions apply:

The National Archives

Images reproduced by courtesy of The National Archives, London, England.

www.nationalarchives.gov.uk

The National Archives gives no warranty as to the accuracy, completeness or fitness

for the purpose of the information provided.

Images may be used only for purposes of research, private study or

education. Applications for any other use should be made to The National Archives

Image Library, Kew, Richmond, Surrey, TW9 4DU. Infringement of the above

condition may result in legal action.

Landmark Information Group

© And database right "Crown copyright and Landmark Information Group Ltd" (all

rights reserved 2007).

Historic Ordnance Survey

Where out of copyright images are reproduced from historic Ordnance Survey

material the appropriate catalogue reference number and date of publication are

indicated.

Case File: SH/057/005, Surveying Authority: Shropshire County Council

35