# APPLICATION FORM FOR A MODIFICATION TO THE DEFINITIVE MAP AND STATEMENT WILDLIFE AND COUNTRYSIDE ACT 1981

「he

To: The Outdoor Recreation Manager, Outdoor Recreation, Shropshire Council, Shirehall, Abbey Foregate, Shrewsbury. SY2 6ND

I, Will Steel, for and on behalf of the British Horse Society, of Abbey Park, Stareton, Kenilworth, Warwickshire. CV8 2XZ.

hereby apply for an order under Section 53(2) of the Wildlife and Countryside Act 1981 modifying the Definitive Map and Statement for the area by:-

**Adding** the *bridleway* which runs from Point A (OSGR SJ3942 2754) to Point B (OSGR SJ3958 2761) **and** shown on the map accompanying this application.

I attach copies of the following documentary evidence [including statement of witnesses] in support of this application:-

- Natural England Discovering Lost Ways Case File SH/095/001BHS which contains copies of the following documents or extracts thereof:
- Non-Ordnance Survey Commercial Map, SHR GREENWOODS 1827, entitled "Map of the County of SALOP FROM AN ACTUAL SURVEY Made in the Years 1816 & 1827 (...)", dated 1827
- Ordnance Survey Surveyors Drawings, BL 320 (E), entitled "PART of SHROPSHIRE", dated 1827
- Ordnance Survey 1" Old Series, SHR Ordnance Survey Old Series 1": 1mile, entitled "Folder 1 1833 -1835", dated 1833 – 1835
- Tithe Map, TNA IR 30/29/169, entitled "Map of the PARISH of HORDLEY in the COUNTY of Salop", dated 1847
- Ordnance Survey 25" 1st Edition, BL Vol. 689 (8), entitled "SHROPSHIRE SHEET XX.6 PARISHES OF WEST FELTON, HORDLEY & RUYTON XI TOWNS", dated 1875
- Ordnance Survey 25" 1st Edition Book of Reference, BL, entitled "Book of Reference to the Plan of the Parish of Hordley (Hundred of Pimhill), Shropshire", dated 1876
- Ordnance Survey 25" 2nd Edition, BL 1600 (46), entitled "SECOND EDITION 1901 SHROPSHIRE SHEET XX. 6", dated 1900
- Ordnance Survey 1" New Series, BL Maps 1175 (134.) sheet 138, entitled "OS of England WEM", dated 1902
- Finance Act Survey Map, TNA IR 132/4/196, entitled "Shropshire Sheet XX.6 Second Edition 1901", dated 1909/1910

I/We understand that the information I/we have provided may be imparted to third parties.

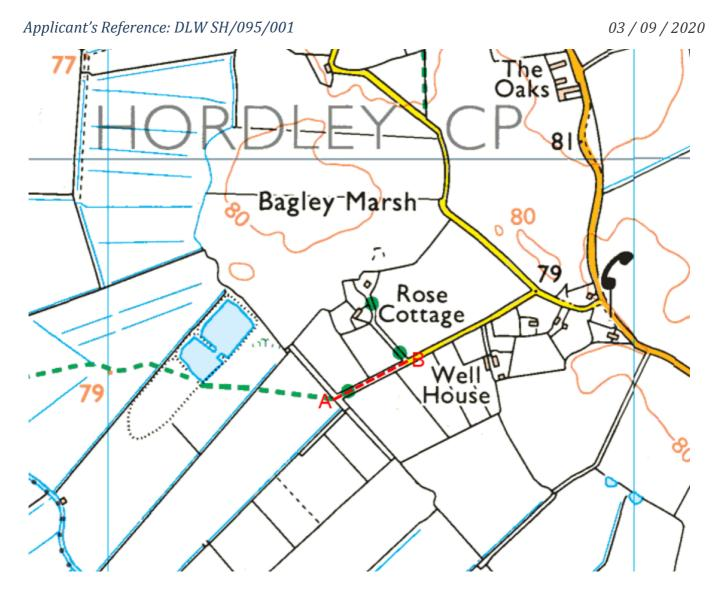
Signed: ..

Date: 03/09/2020

Wildlife and Countryside Act 1981

# Map to Accompany Definitive Map Modification Order Application

# For a route at Bagley Marsh in the Parish of Hordley, Shropshire to be shown as a Public Bridleway



Map produced from extract of Ordnance Survey 1:25,000 scale mapping. When printed on A4 paper, the scale will be not less than 1:25,000 and thus meets the requirement of regulation 2 and regulation 8(2) of The Wildlife and Countryside (Definitive Maps and Statements)



#### Client: Natural England Discovering Lost Ways Project

Case File Ref. No.	SH/095/001
Name	Un-named
Historic County	Shropshire
Sub-Unit	Shropshire Sub-unit 1
Parish(es)	Hordley
Surveying Authority	Shropshire County Council
Definitive Map Ref. No.	None
Other Designation(s) Ref. No.	List of Streets: U1951/10
Route Length	180 metres
OS 1:10,000 Sheet(s)	SJ32NE
Grid Ref (start)	SJ3942 2754
Grid Ref (end)	SJ3958 2761
ARU ASSESSMENT OUT	COME
Status/Class	Public carriageway
Strength	Strong
Comment	Shown uncoloured and excluded from hereditaments on the Finance Act Survey map, described as a 3rd Classed Metalled Road on the OS 1" New Series Map.

Date:

#### 02 May 2008

LandAspects Rowan House Lloyd Drive Ellesmere Port Cheshire CH65 9HQ

# Table of Contents

1.	Summary of Findings	5
2.	Description of Route	6
3.	Location Plan	7
4.	Current Definitive Paths	8
5.	Case File Route Map	9
6.	Details of Documentary Evidence	10
7.	Interpretation of Evidence from Individual Records	18
8.	Overall Evaluation of Evidence	24
App	endix A - Methodological Statement	27
Арре	endix B - Acknowledgements	28

## 1. Summary of Findings

Case SH/095/001 was included in the research scope by the Discovering of Lost Ways Project as the route is shown on the Ordnance Survey Explorer Mapping as an "Other Route with Public Access". The route is not currently recorded on the Definitive Map and Statement, but is recorded on the List of Streets with the reference U1951/10.

From the documents examined it is possible to establish that the case file route is part shown on the Finance Act Survey maps uncoloured and excluded from hereditaments. This suggests that the route was considered to be a public highway at the time of the Finance Act survey, but does not in itself provide evidence about the class of rights that existed over it. On Greenwood's Non-Ordnance Survey Commercial map the route is described under the heading "Cross Roads" in the map key. For the purposes of Discovering Lost Ways research, the identification of a route as a cross road is taken as evidence of reputation of the route as a highway, but is not taken in itself to provide evidence of the class of these rights above that of a bridleway.

The Ordnance Survey 1" Revised New Series map demonstrates evidence for the route. The route is shown on the map and is described in the key under the heading "3rd class metalled road". For the purpose of the Discovering Lost Ways Project research it has been agreed that the showing of routes as 1<sup>st</sup>, 2nd and 3rd class metalled roads on Ordnance Survey 1" New Series maps will be taken as evidence of public vehicular rights. It is considered therefore that a public vehicular right of way existed over the route at the time of the survey. The class of public carriageway is therefore considered to be appropriate.

The evidence found meets the standards set out in Section 53 of the Wildlife & Countryside Act, 1981 that a public right of way subsists or is reasonably alleged to subsist and has therefore been categorised as "Strong", supporting the making of a definitive map modification order application to add the route to the definitive map.

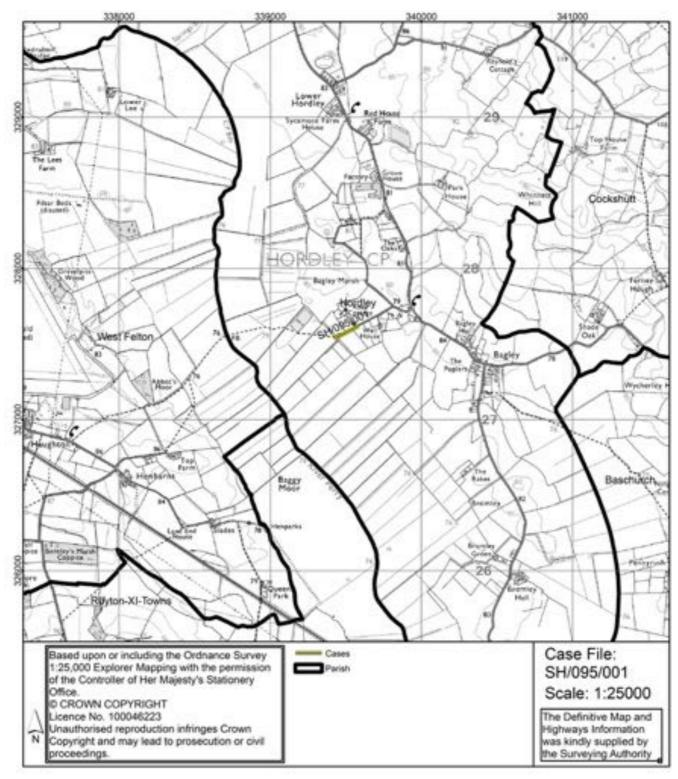
# 2. Description of Route

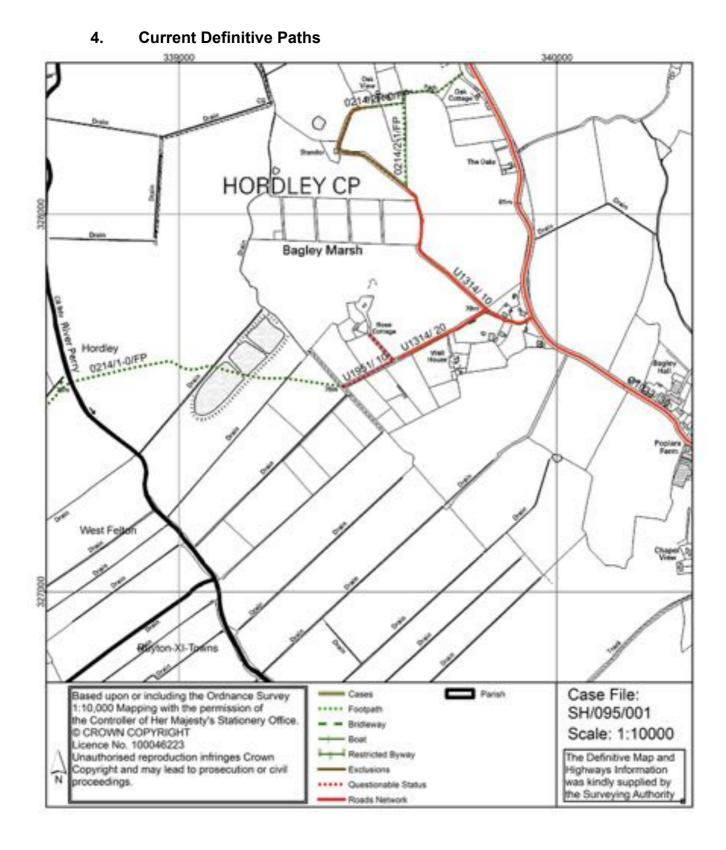
The route begins at a junction with public footpath 0214/1-0/FP at coordinate SJ3942 2754 (point A on the Case File Route Map). The route then heads in a north easterly direction, to where it terminates at a junction with Bagley Marsh Road (which has been given the reference U1314/20 on Shropshire County Council's List of Streets) at coordinate SJ3958 2761 (point B on the Case File Route Map).

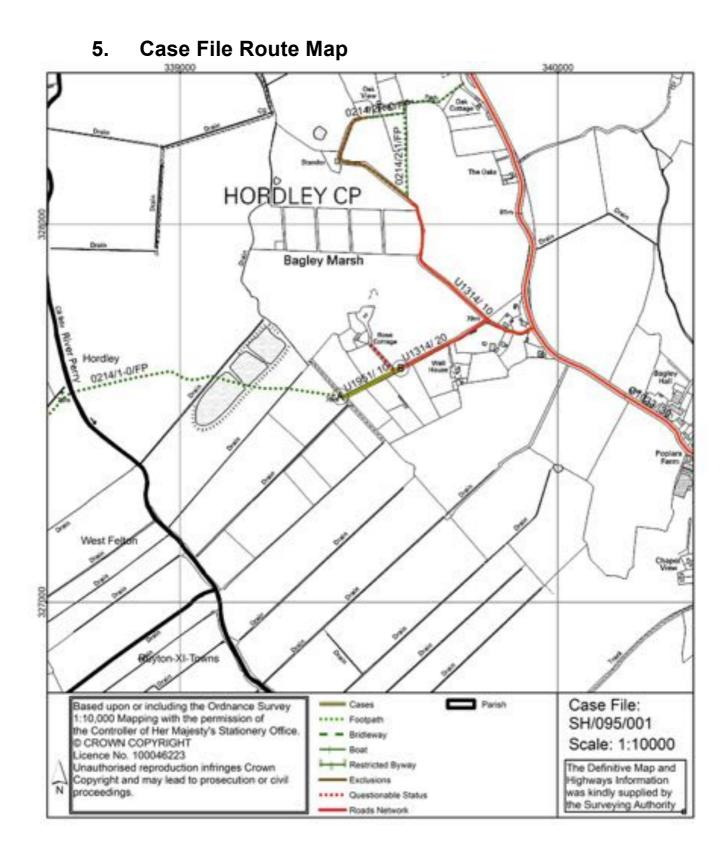
The route has a length of 180 metres.

During the research process, the whole of the case file reference number SH/095/001 was identified with the case route number T000640. Both references are used in section 6 of this report. Where documents are considered to contain relevant evidence the case route number is used (in bold). Where there is no evidence the case file reference number is used (plain text).

#### 3. Location Plan







# 6. Details of Documentary Evidence

Records were examined at the locations detailed in the following table. A reference code has been allocated to each archive.

Archive	Address	Reference code
British Library	The British Library, St Pancras, 96 Euston Road, London, NW1 2DB	BL
Shropshire Record Office	Castle Gates, Shrewsbury, SY1 2AQ.	SHR
House of Lords Records Office	Parliamentary Archives, HLRO, London, SW1A 0PW, United Kingdom	HLRO
LandAspects	LandAspects, Rowan House, Lloyd Drive. Ellesmere Port, Cheshire, CH65 9HQ	LA
The National Archives	The National Archives, Kew, Richmond, Surrey, TW9 4DU	TNA

The following records were examined as part of the research programme. The documents are listed in chronological order. Those documents that are considered to contain relevant evidence for case SH/095/001 are shown in **bold**. This information is arranged in a standard format as follows:

Document Type, the Archive Reference Code, followed by the Document Reference Code, the Title and Date.

Where a document was researched at the British Library (with an archive reference code BL) no digital image was captured.

The Ordnance Survey 25" 1<sup>st</sup> and 2<sup>nd</sup> Edition image tiles (© And database right "Crown copyright and Landmark Information Group Ltd" all rights reserved 2007) included within each case file may not, on occasions, exactly reflect the original versions that have been used for research purposes. The original maps held at the British Library may not always be identical in extent and content to the image tiles

provided by Landmark. The image tiles can therefore only be used as a guide as to what the original document held at the British Library depicted. If the reader of the case files wishes to qualify any statements that have been in the file then they should consult versions held at the British Library.

1. Non-Ordnance Survey Commercial Map, SHR R BAUGH 1808 sheet 1, entitled "To the Right Honourable EDWARD EARL OF POWIS Lord Lieutenant and Custos Rotulorum of the Counties of SALOP AND MONTGOMERY This MAP of SHROPSHIRE is humbly and respectfully dedicated by his LORDSHIPS obliged and obedient Servant ROBERT BAUGH", dated 1808, covers the area but demonstrates no evidence for case SH/095/001.



2. Non-Ordnance Survey Commercial Map, SHR GREENWOODS 1827, entitled "Map of the County of SALOP FROM AN ACTUAL SURVEY Made in the Years 1826 & 1827 BY C. & J. GREENWOOD, Most Respectfully Dedicated To The NOBILITY, CLERGY & GENTRY OF Shropshire, By THE PROPRIETORS GREENWOOD, PRINGLE & Co. Regent Street. Pall Mall.... ", dated 1827, demonstrates evidence for all of route T000640. The route is observed to commence north west of the "B" of "Bagley" on the map. The route is shown on the map and described under the heading "Cross Roads" in the map key. The route is depicted as consisting of two parallel solid black lines. The route

OWALA Y instations .

is observed to terminate north of the "B" of "Bagley" on the map.

Boundaries of Communicas Churches & Chapels Boundaries of Humbreds Constles of Drevenes Boundaries of Paristers House Muchel Towns us Heather & Commons Purches in Rivers & Buchs Tellarges and other Prover us - Surgalle Canals Places that would Hembers Railways -10 Partinment Jurnpike Reads Parks & Pleasure Grounds Cross Ronds Hills & Rising Grounds Poll Praxs Houd & Mates . Mills TALL OF ATAYOUR MILES. 1 1 1

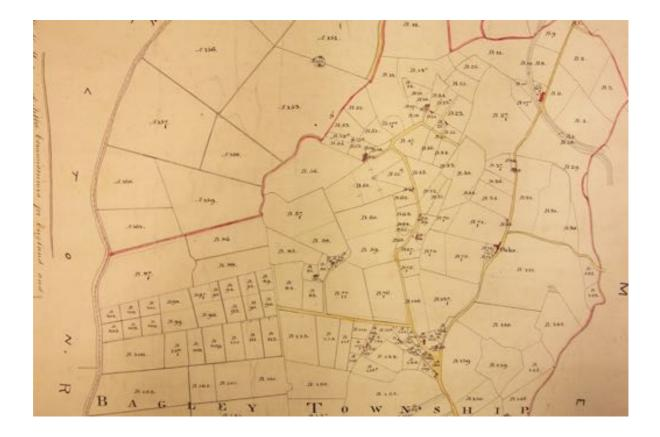
3. Ordnance Survey Surveyors Drawings, BL 320 (E), entitled "PART of SHROPSHIRE", dated 1827, demonstrates evidence for all of route T000640. The route is observed to commence west of "Bagley" on the map. The route is

shown uncoloured on the Ordnance Surveyor's Drawings and is depicted as consisting of two parallel solid black lines. The route is shown un-named on the Ordnance Surveyor's Drawing. The route is observed to terminate at a point north east of the commencement point.


4. Ordnance Survey 1" Old Series, SHR Ordnance Survey Old Series 1": 1mile, entitled "Folder 1 1833 - 1835", dated 1833 - 1835, demonstrates evidence for all of route T000640. The route is observed to commence north of the "B" of "Bagley Moors" on the map. The route is shown on the map and is depicted as consisting of two parallel solid black lines. The route is observed to terminate north of the "I" of "Bagley Moors" on the map.



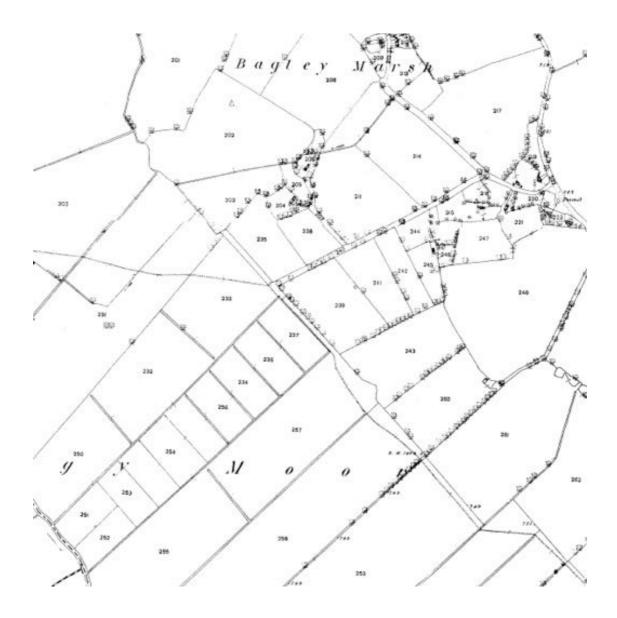
5. Tithe Map, TNA IR 30/29/169, entitled "Map of the PARISH of HORDLEY in the COUNTY of Salop", dated 1847, demonstrates evidence for all of route T000640. The route is observed to commence at a junction with another route at the south west corner of parcel "B.84" on the map. The route is shown but is un-numbered and not within a numbered parcel and is depicted as consisting of two parallel solid black lines. The route is observed to terminate at a junction with another route at the south east corner of parcel "B.83" on the map.



6. Tithe Apportionment, TNA IR 29/29/169, entitled "APPORTIONMENT of the RENT-CHARGE in lieu of TITHES in the Parish of Hordley in the County of Salop", dated 30<sup>th</sup> December 1848, covers the area but demonstrates no evidence for case SH/095/001.



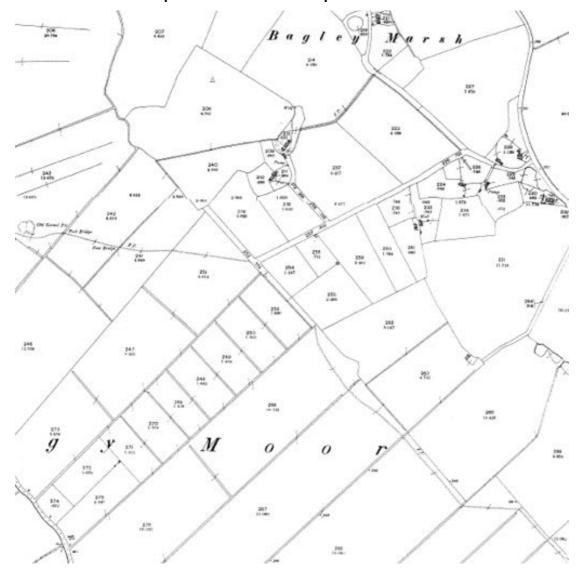
7. Ordnance Survey 25" 1st Edition, BL Vol. 689 (8), entitled "SHROPSHIRE SHEET XX.6 - PARISHES OF WEST FELTON, HORDLEY & RUYTON XI TOWNS", dated 1875, demonstrates evidence for all of route T000640. The route is observed to commence at a junction with another route at the north west corner of parcel "239" on the map. The route is shown specifically numbered on the map as "240" and is depicted as consisting of two parallel solid black lines. The route is shown on the map but is un-named. The route is observed to terminate at a junction with another route at the south west corner of parcel "211" on the map.



8. Ordnance Survey 25" 1st Edition Book of Reference, BL, entitled "Book of Reference to the Plan of the Parish of Hordley (Hundred of Pimhill), Shropshire", dated 1876, demonstrates evidence for all of route T000640. The

route is described in a manner which fails to confer any indication of status, i.e. as "Road" on page "3", in parcel number "240".

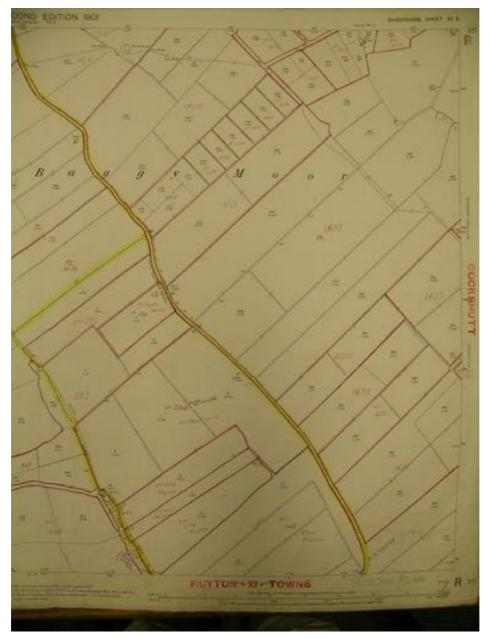
9. Ordnance Survey 25" 2nd Edition, BL 1600 (46), entitled "SECOND EDITION 1901 SHROPSHIRE SHEET XX. 6", dated 1900, demonstrates evidence for all of route T000640. The route is observed to commence at a junction with another route to the south west corner of parcel "239" on the map. The route is shown un-named on the map and is depicted as consisting of two parallel solid black lines. The route is observed to terminate at a junction with another route at the south west corner of parcel "237" on the map.



10. Ordnance Survey 1" New Series, BL Maps 1175 (134.) sheet 138, entitled "OS of England WEM", dated 1902, demonstrates evidence for all of route T000640. The route is observed to commence south of the "r" of "Marsh" on

the map. The route is shown on the map and is depicted as consisting of two parallel solid black lines and is described in the map key under the heading "3rd class metalled road". The route is observed to terminate south of the "s" of "Marsh" on the map.

11. Finance Act Survey Map, TNA IR 132/4/196, entitled "Shropshire Sheet XX.6 - Second Edition 1901", dated 1909/1910, demonstrates evidence for all of route T000640. The route is observed to commence at a junction with another route to the south west corner of parcel "239" on the map. The route is shown uncoloured and excluded from hereditaments. The route is observed to terminate at a junction with another route at the south west corner of parcel "237" on the map.



# 7. Interpretation of Evidence from Individual Records

#### **Evidence of status:**

This evidence concerns the existence of a public right of way. The ARU's research establishes whether a way is described as "public" or "private" and whether public rights can be inferred from other information provided within the documentary source. Evidence of status is categorised as follows:

Category	Name	Significance
Α	Express Dedication	Supporting evidence
B(i)	Surveyor's Opinion / Strong	
	Reputation	
B(ii)	Inferred Dedication / Reputation	
С	Neutral	Status neutral
D Private		Contradictory evidence
E	Stopping Up	

The individual pieces of evidence which singly or together lead to a particular categorisation vary depending on the particular source being considered and are described in detail in Section 5 of the relevant Research Standard for that source.

The following items of evidence were found to relate to the status of the case file route:

Document Group	Evidence Cat.	Document	Date	See Section	Code	Code Description
Non-OS Commercial Mapping	B(ii)	SHR Map GREENWOO DS 1827 - Map of the County of SALOP FROM AN ACTUAL SURVEY Made in the Years 1826 & 1827 BY C. & J. GREENWOO D, Most Respectfully Dedicated To The NOBILITY, CLERGY & GENTRY OF Shropshire, By THE PROPRIETO RS GREENWOO D, PRINGLE & Co. Regent Street. Pall	1827	6.2	NOS16	Shown on map and depicted or described as driving road or crossroads in key

		Mall				
Ordnance Survey Records Surveyors Drawings	BL Map 320 (E) - PART of SHROPSHIR E	1827	6.3	OSD1	Route shown un-coloured on Ordnance Surveyors Drawing Route shown un-coloured on Ordnance Surveyors Drawing	
					OSD4	Route un- named on Ordnance Surveyor's Drawing
Ordnance Survey Records 1" Old Series	С	SHR Map Ordnance Survey Old Series 1": 1mile - Folder 1 1833 - 1835	1833 - 1835	6.4	OSM5	Route shown on OS 1" Old Series map
Tithe Survey Records	С	TNA Map IR/30/29/169 - Map of the PARISH of HORDLEY in the COUNTY of Salop	1847	6.5	ТМЗ	Route shown on map not numbered specifically or within numbered parcel
	nce BL M 68 SHR E S X PAF OF FE HOR 5 25" C RUY 5 25" C RUY 5 25" C RUY TC BL - Refe the the the FE HOR FE FE HOR FE FE FE HOR FE HOR FE HOR FE FE HO	BL Map Vol. 689 (8) - SHROPSHIR E SHEET	1875		OSM23	Route specifically numbered on plan
Ordnance Survey Records 25"		XX.6 - PARISHES OF WEST FELTON, HORDLEY & C RUYTON XI TOWNS		6.7	OSM2	Route un- named on map
1st Edition			BL - Book of Reference to the Plan of the Parish of Hordley (Hundred of Pimhill), Shropshire	1876	6.8	OSB5
Ordnance Survey Records 25"	С	BL Map 1600 (46) - SECOND EDITION	1900	6.9	OSM12	Route Shown on OS 2nd Edition 25" Map
2nd Edition	SHROPSHIR E SHEET XX.	SHROPSHIR E SHEET XX. 6.			OSM9	Route un- named on map
Ordnance Survey Records 1" New Series	B(ii)	BL Maps 1175 (134.) sheet 138 - OS of England	1902	6.10	OSM26	Route described as '3rd class metalled road' on key or Characteristic s Sheet
		WEM			OSM20	Route un- named on map
Finance Act Survey Records	B(i)	TNA Map IR 132/4/196 - Shropshire Sheet XX.6 - Second Edition 1901	1909/1910	6.11	FA1	Route excluded from Hdtmt

#### Evidence of class:

This evidence refers to the type of rights enjoyed over the case file route. Evidence is recorded according to the traditional classes of public right of way recorded in documentary evidence: i.e. footpath, bridleway or carriageway. The status and class together may be identified clearly in a document (e.g. public footpath, private carriageway, etc.), but in other cases information on class may not be specified (e.g. "highway").

The following items of evidence were found to relate to the class of the case file route:

Document Group	Document	Date	Code	Code Description
Non-OS Commercial Mapping	SHR Map GREENWOODS 1827 - Map of the County of SALOP FROM AN ACTUAL SURVEY Made in the Years 1826 & 1827 BY C. & J. GREENWOOD, Most Respectfully Dedicated To The NOBILITY, CLERGY & GENTRY OF Shropshire, By THE PROPRIETORS GREENWOOD, PRINGLE & Co. Regent Street. Pall Mall	1827	RC12	Road
Ordnance Survey Records Surveyors Drawings	BL Map 320 (E) - PART of SHROPSHIRE	1827	RC14	Unspecified
Ordnance Survey Records 1" Old Series	SHR Map Ordnance Survey Old Series 1": 1mile - Folder 1 1833 - 1835	1833 - 1835	RC14	Unspecified
Tithe Survey Records	TNA Map IR/30/29/169 - Map of the PARISH of HORDLEY in the COUNTY of Salop	1847	RC14	Unspecified

Ordnance Survey Records 25" 1st Edition	BL Map Vol. 689 (8) - SHROPSHIRE SHEET XX.6 - PARISHES OF WEST FELTON, HORDLEY & RUYTON XI TOWNS	1875	RC14	Unspecified
	BL - Book of Reference to the Plan of the Parish of Hordley (Hundred of Pimhill), Shropshire	1876	RC12	Road
Ordnance Survey Records 25" 2nd Edition	BL Map 1600 (46) - SECOND EDITION 1901 SHROPSHIRE SHEET XX. 6.	1900	RC14	Unspecified
Ordnance Survey Records 1" New Series	BL Maps 1175 (134.) sheet 138 - OS of England WEM	1902	RC12	Road
Finance Act Survey Records	TNA Map IR 132/4/196 - Shropshire Sheet XX.6 - Second Edition 1901	1909/1910	RC14	Unspecified

## **Evidence of physical characteristics:**

This evidence relates to the physical appearance of the case file route as recorded in documentary sources, even if these sources do not themselves contain evidence of the route's status or class.

Items of evidence relating to physical characteristics are recorded using a series of 'physical appearance' codes.

The following items of evidence were found to relate to the physical characteristics of the case file route:

Document Group	Document	Date	Code	Code Description
	SHR Map			
	GREENWOODS			
	1827 - Map of the			
Non-OS Commercial Mapping	County of SALOP	1827	PA1	Two parallel solid black lines
	FROM AN ACTUAL			
	SURVEY Made in			
	the Years 1826 &			
	1827 BY C. & J.			

гт				
	GREENWOOD,			
	Most Respectfully			
	Dedicated To The			
	NOBILITY, CLERGY			
	& GENTRY OF			
	Shropshire, By THE			
	PROPRIETORS			
	GREENWOOD,			
	PRINGLE & Co.			
	Regent Street. Pall			
	Mall			
Ordnance Survey	BL Map 320 (E) -			Two nonellal calid
Records Surveyors	PART of	1827	PA1	Two parallel solid
Drawings	SHROPSHIRE			black lines
Outland C	SHR Map Ordnance			
Ordnance Survey	Survey Old Series			Two parallel solid
Records 1" Old	1": 1mile - Folder 1	1833 - 1835	PA1	black lines
Series	1833 - 1835			
	TNA Map			
	IR/30/29/169 - Map	1847		
Tithe Survey	of the PARISH of		PA3	Two parallel solid black lines (in-filled)
Records	HORDLEY in the			
	COUNTY of Salop			
	BL Map Vol. 689 (8)			
	- SHROPSHIRE			
	SHEET XX.6 -			
Ordnance Survey	PARISHES OF			Two parallel solid
Records 25" 1st	WEST FELTON,	1875	PA1	black lines
Edition	HORDLEY &			black lines
	RUYTON XI			
	TOWNS			
Ordnance Survey	BL Map 1600 (46) -			Two nonellal calid
Records 25" 2nd	SECOND EDITION	1900	PA1	Two parallel solid
Edition	1901 SHROPSHIRE			black lines
	SHEET XX. 6.			
Ordnance Survey	BL Maps 1175	(		Two parallel solid
Records 1" New	(134.) sheet 138 -	1902	PA1	black lines
Series	OS of England WEM			
	TNA Map IR			
Finance Act Survey Records	132/4/196 -		PA1	Two parallel solid
	Shropshire Sheet	1909/1910		black lines
	XX.6 - Second			
	Edition 1901			

#### Evidence of width:

This evidence relates to the legal width of the case file route – for example, legally defined widths (e.g. in Inclosure Awards).

There is no evidence to support a legal width for the route.

# 8. Overall Evaluation of Evidence

The evaluation of the evidence has been carried out in accordance with the Discovering Lost Ways Project's series of Research Standards (for specific references see Appendix A below).

#### Findings from the main documentary sources:

#### 1. Tithe Survey Records

The Tithe Survey map demonstrates evidence for the route. The route is shown but is un-numbered and not within a numbered parcel therefore there is no evidence in the associated apportionment.

#### 2. Finance Act Survey Records

The Finance Act Survey map demonstrates evidence for the route. It is shown uncoloured and excluded from hereditaments. This suggests that the route was considered to be a public highway at the time of the Finance Act Survey, but does not in itself provide evidence about the class of rights that existed over it.

#### 3. Non-Ordnance Survey Commercial Mapping

One Non-Ordnance Survey Commercial map (Greenwood's map) demonstrates evidence part of route on the map. The route is described under the heading "Cross Roads" in the map key. For the purposes of Discovering Lost Ways research the identification of a route as a cross road is taken as evidence of reputation of the route as a highway, but is not taken in itself to provide evidence of the class of these rights above that of a bridleway.

#### 4. Ordnance Survey Records

#### a. Ordnance Survey Surveyor's Drawings

The route is shown on the Ordnance Survey Surveyor's Drawing as a physical feature only.

#### b. Ordnance Survey 1" Old Series

The Ordnance Survey 1" Old Series map demonstrates evidence for the route as a physical feature only.

#### c. Ordnance Survey 25" 1st Edition

The Ordnance Survey 25" 1st Edition map demonstrates evidence for the route. The route is shown specifically numbered on the map and with the corresponding entry in the book of reference describing the route in a manner which fails to confer any indication of status, in this case. as a "Road".

#### d. Ordnance Survey 25" 2nd Edition

The Ordnance Survey 25" 2nd Edition map demonstrates evidence for the route as a physical feature only. The route is shown un-named on the map therefore the object name book has not been examined.

#### e. Ordnance Survey 1" Revised New Series Map

The Ordnance Survey 1" Revised New Series map demonstrates evidence for the route. The route is shown on the map and is described in the key under the heading "3rd class metalled road". For the purpose of the Discovering Lost Ways Project research it has been agreed that the showing of routes as 1<sup>st</sup>, 2nd and 3rd class metalled roads on OS 1" New Series maps will be taken as evidence of public vehicular rights. It is considered therefore that a public vehicular right of way existed over the route at the time of the survey.

#### Alignment of the case file route:

From the analysis of the Tithe Survey map and modern Ordnance Survey maps the route does not appear to have changed alignment.

#### **Evidence of Width:**

There is no evidence to support a legal width for the route.

#### **Contradictory evidence:**

No contradictory evidence was found for the route.

#### Outcome of the evaluation:

Case SH/095/001 was included in the research scope by the Discovering of Lost Ways Project as the route is shown on the Ordnance Survey Explorer Mapping as an "Other Route with Public Access". The route is not currently recorded on the Definitive Map and Statement, but is recorded on the List of Streets with the reference U1951/10.

From the documents examined it is possible to establish that the case file route is part shown on the Finance Act Survey maps uncoloured and excluded from hereditaments. This suggests that the route was considered to be a public highway at the time of the Finance Act survey, but does not in itself provide evidence about the class of rights that existed over it. On Greenwood's Non-Ordnance Survey Commercial map the route is described under the heading "Cross Roads" in the map key. For the purposes of Discovering Lost Ways research, the identification of a route as a cross road is taken as evidence of reputation of the route as a highway, but is not taken in itself to provide evidence of the class of these rights above that of a bridleway.

The Ordnance Survey 1" Revised New Series map demonstrates evidence for the route. The route is shown on the map and is described in the key under the heading "3rd class metalled road". For the purpose of the Discovering Lost Ways Project research it has been agreed that the showing of routes as 1<sup>st</sup>, 2nd and 3rd class metalled roads on OS 1" New Series maps will be taken as evidence of public vehicular rights. It is considered therefore that a public vehicular right of way existed over the route at the time of the survey. The class of public carriageway is therefore considered to be appropriate.

The evidence found meets the standards set out in Section 53 of the Wildlife & Countryside Act, 1981 that a public right of way subsists or is reasonably alleged to subsist and has therefore been categorised as "Strong", supporting the making of a definitive map modification order application to add the route to the definitive map.

# **Appendix A - Methodological Statement**

A series of technical papers describing the standard for research carried out by the Archive Research Unit have been developed. The DLW Research Standards provide a basis for quality assurance of evidence reports produced by the ARU and the accreditation of any lost ways claims made by Natural England.

The following Research Standard technical papers were used to develop this evidence report:

#### **Technical paper**

Discovering Lost Ways Research Standard 2.0: Research Scope Discovering Lost Ways Research Standard 3.2: Tithe Survey Records Discovering Lost Ways Research Standard 3.3: Finance Act Survey Records Discovering Lost Ways Research Standard 3.7: Ordnance Survey Records Discovering Lost Ways Research Standard 3.8: Non-OS Commercial Mapping Discovering Lost Ways Research Standard 4.0: Combining & Evaluating Evidence

# **Appendix B - Acknowledgements**

In reproducing certain images from historic documents contained within this report the following copyright terms and conditions apply:

#### The National Archives

Images reproduced by courtesy of The National Archives, London, England.

#### www.nationalarchives.gov.uk

The National Archives gives no warranty as to the accuracy, completeness or fitness for the purpose of the information provided.

Images may be used only for purposes of research, private study or education. Applications for any other use should be made to The National Archives Image Library, Kew, Richmond, Surrey, TW9 4DU. Infringement of the above condition may result in legal action.

#### Landmark Information Group

© And database right "Crown copyright and Landmark Information Group Ltd" (all rights reserved 2007).

#### Historic Ordnance Survey

Where out of copyright images are reproduced from historic Ordnance Survey material the appropriate catalogue reference number and date of publication are indicated.