

APPLICATION FORM

FOR A MODIFICATION TO THE DEFINITIVE MAP AND STATEMENT WILDLIFE AND COUNTRYSIDE ACT 1981

To: The Outdoor Recreation Manager, Outdoor Recreation, Shropshire Council, Shirehall, Abbey Foregate, Shrewsbury. SY2 6ND

I, Will Steel, for and on behalf of the British Horse Society, of Abbey Park, Stareton, Kenilworth, Warwickshire. CV8 2XZ.

hereby apply for an order under Section 53(2) of the Wildlife and Countryside Act 1981 modifying the Definitive Map and Statement for the area by:-

Adding the *bridleway* which runs from Point A (OSGR SJ5219 3352) to PointB (OSGR SJ5262 3402) **and** shown on the map accompanying this application.

I attach copies of the following documentary evidence [including statement of witnesses] in support of this application:-

- Natural England Discovering Lost Ways Case File SH/182/001BHS which contains copies of the following documents or extracts thereof:
- Ordnance Survey Surveyors Drawings, SHR 326, entitled "PARTS OF Shropshire Cheshire and Flintshire", dated 1829
- Ordnance Survey 1" Old Series, SHR Ordnance Survey Old Series 1": 1 mile, entitled "Folder 1 1833-35", dated 1833-35
- Tithe Map, TNA IR 30/29/334, entitled "Map of the Township of Edstaston and Coton in the Parish of Wem in the County of Salop", dated 1842
- Ordnance Survey 25" 1st Edition, BL Vol 687 (25), entitled "Shropshire (Northern Division) Sheet XIV.8 -Wem & Prees Parishes", dated 1880
- Ordnance Survey 25" 1st Edition, BL Vol 687 (20), entitled "Shropshire (Northern Division) Sheet XIV.4 -Wem & Prees Parishes & Prees Parish (Det)", dated 1880
- Ordnance Survey 25" 2nd Edition, BL 1599(20), entitled "SECOND EDITION 1901 SHROPSHIRE SHEET XIV. 4", dated 1899
- Ordnance Survey 25" 2nd Edition, BL 1599(23), entitled "SECOND EDITION 1901 SHROPSHIRE SHEET XIV. 8", dated 1900
- Finance Act Survey Map, TNA IR 132/4/125, entitled "Shropshire Sheet XIV.8 Second Edition 1901", dated 1909/1910
- Finance Act Survey Map, TNA IR 132/4/121, entitled "Shropshire Sheet XIV.4 Second Edition 1901", dated 1909/1910

I/We understand that the information I/we have provided may be imparted to third parties.

Signed: .

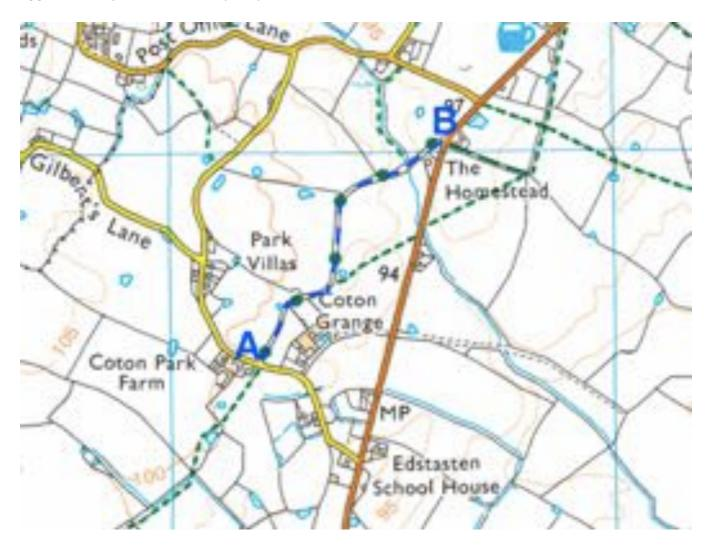
Date: 23/09/2020

Wildlife and Countryside Act 1981

Map to Accompany Definitive Map Modification Order Application

For a route at Cotton Park Farm in the Parish of Wem Rural, Shropshire to be shown as a Public Bridleway

Applicant's Reference: DLW SH/183/001



23 /09 / 2020

Map produced from extract of Ordnance Survey 1:25,000 scale mapping. When printed on A4 paper, the scale will be not less than 1:25,000 and thus meets the requirement of regulation 2 and regulation 8(2) of The Wildlife and Countryside (Definitive Maps and Statements)



Client:

Natural England Discovering Lost Ways Project

Case File Ref. No.	SH/183/001
Case i lie ivel. ivo.	311/103/001
Name	Un-named
Historic County	Shropshire
Sub-Unit	Shropshire Sub-unit 1
Parish(es)	Wem Rural
Surveying Authority	Shropshire County Council
Definitive Map Ref. No.	None
Other Designation(s)	None
Ref. No.	None
Route Length	738 metres
OS 1:10,000 Sheet(s)	SJ53SW
Grid Ref (start)	SJ5219 3352
Grid Ref (end)	SJ5262 3402
ARU ASSESSMENT OUT	СОМЕ
Status/Class	Public carriageway
Strength	Strong
Comment	Shown excluded from the hereditaments on Finance Act Map. Described as 3rd class road on 1" New Series OS Map

Date:

02 May 2008

LandAspects Rowan House Lloyd Drive Ellesmere Port Cheshire CH65 9HQ

Table of Contents

1.	Summary of Findings	5
2.	Description of Route	6
3.	Location Plan	7
4.	Current Definitive Paths	8
5.	Case File Route Map	g
6.	Details of Documentary Evidence	10
7.	Interpretation of Evidence from Individual Records	21
8.	Overall Evaluation of Evidence	27
App	oendix A - Methodological Statement	30
App	pendix B - Acknowledgements	31

1. Summary of Findings

Case file SH/183/001 was included in the research scope by the Discovering of Lost Ways Project as the route is shown on the Ordnance Survey Explorer Mapping as an "Other Route with Public Access". The route is not currently recorded on the Definitive Map and Statement.

From the documents evidence examined it is possible to establish that the route is shown on the Finance Act Map uncoloured and excluded from hereditaments. This suggests that the route was considered to be a public highway at the time of the Finance Act survey, but does not in itself provide evidence about the class of rights that existed over it. The route is shown as a physical feature on the Tithe Survey map that was examined. The route is also shown on a number of Ordnance Survey maps, but there provide no evidence of status.

The Ordnance Survey 1" Revised New Series map demonstrates evidence for the route. The route is described in the key under the heading "3rd Class Metalled Roads". For the purpose of the Discovering Lost Ways Project research it has been agreed that the showing of routes as 1st, 2nd or 3rd class metalled roads on OS 1" Revised New Series maps will be taken as evidence of the existence of public vehicular rights. It is considered therefore that a public vehicular right of way existed over the route at the time of the survey.

The evidence found meets the standards set out in Section 53 of the Wildlife & Countryside Act, 1981 that a public right of way subsists or is reasonably alleged to subsist and has therefore been categorised as "Strong", supporting the making of a definitive map modification order application to add the route to the Definitive Map.

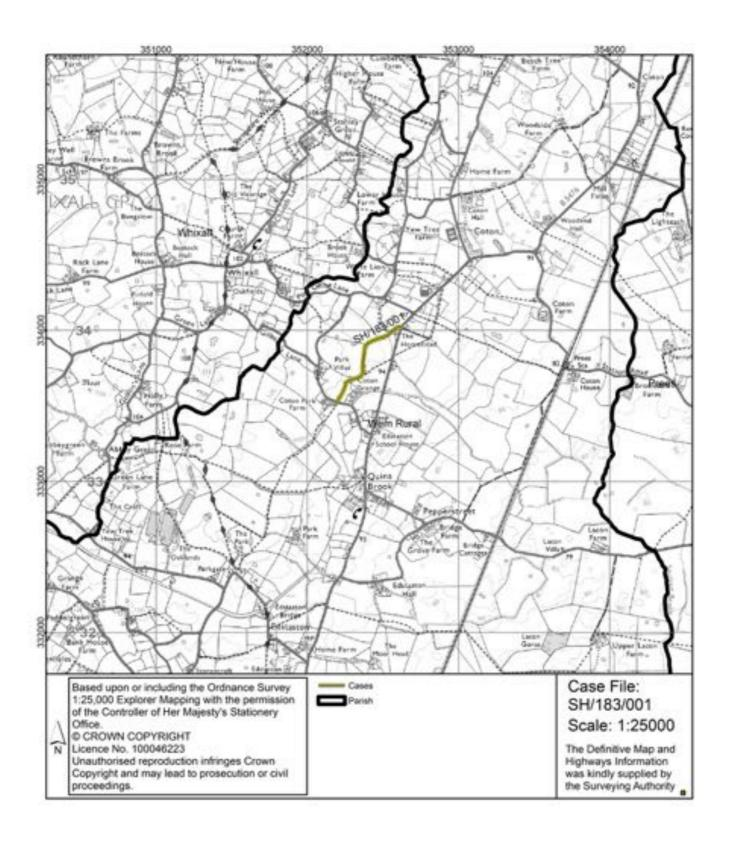
2. Description of Route

The route begins at the junction with Gilberts Lane (which has been given the reference C2069/60 on Shropshire County Council's List of Streets) at coordinate SJ5219 3352 (point A on the Case File Route Map). The route continues in a north easterly direction to the junction with Post Office Lane (which has been given the reference B5476/120 on Shropshire County Council's List of Streets) at coordinate SJ5262 3402, where this route terminates (point B on the Case File Route Map).

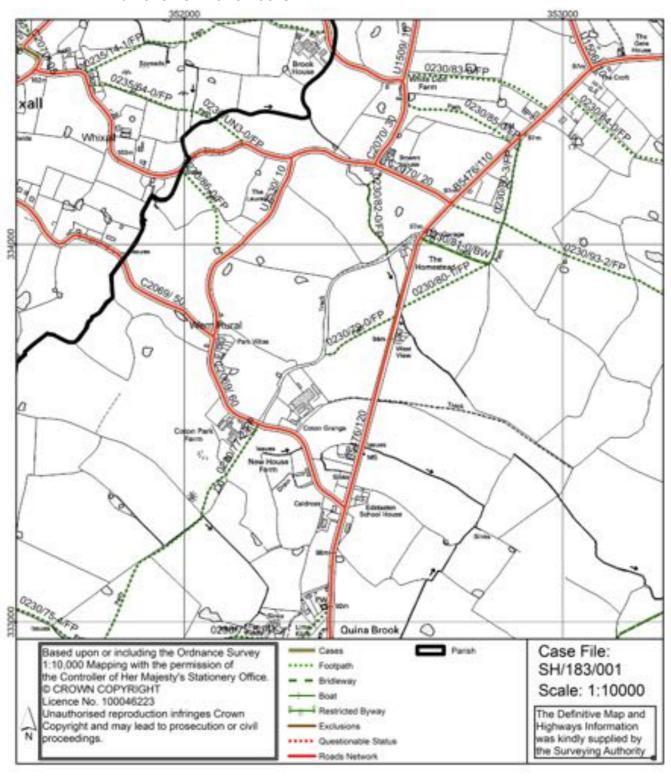
The route has a length of 738 metres.

During the research process, the whole of the case file reference number SH/183/001 was identified with the case route number T000607. Both references are used in section 6 of this report. Where documents are considered to contain relevant evidence the case route number is used (in bold). Where there is no evidence the case file reference number is used (plain text).

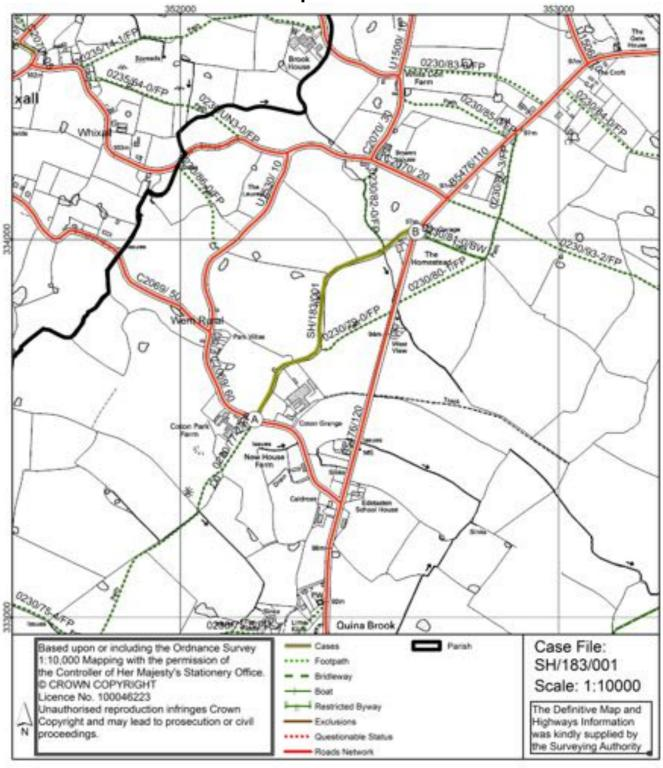
3. Location Plan



4. Current Definitive Paths



5. Case File Route Map



6. Details of Documentary Evidence

Records were examined at the locations detailed in the following table. A reference code has been allocated to each archive.

Archive	Address	Reference code
British Library	The British Library, St Pancras, 96 Euston Road, London, NW1 2DB	BL
Shropshire Record Office Castle Gates, Shrewsbury, SY1 2AQ.		SHR
House of Lords Records Office	Parliamentary Archives, HLRO, London, SW1A 0PW, United Kingdom	HLRO
LandAspects	LandAspects, Rowan House, Lloyd Drive. Ellesmere Port, Cheshire, CH65 9HQ	LA
The National Archives	The National Archives, Kew, Richmond, Surrey, TW9 4DU	TNA

The following records were examined as part of the research programme. The documents are listed in chronological order. Those documents that are considered to contain relevant evidence for case SH/183/001 are shown in **bold**. This information is arranged in a standard format as follows:

Document Type, the Archive Reference Code, followed by the Document Reference Code, the Title and Date.

Where a document was researched at the British Library (with an archive reference code BL) no digital image was captured.

The Ordnance Survey 25" 1st and 2nd Edition image tiles (© And database right "Crown copyright and Landmark Information Group Ltd" all rights reserved 2007) included within each case file may not, on occasions, exactly reflect the original versions that have been used for research purposes. The original maps held at the British Library may not always be identical in extent and content to the image tiles provided by Landmark. The image tiles can therefore only be used as a guide as to

what the original document held at the British Library depicted. If the reader of the case files wishes to qualify any statements that have been in the file then they should consult versions held at the British Library.

- 1. Non-Ordnance Survey Commercial Map, SHR R BAUGH 1808 sheet 2, entitled "To the Right Honourable EDWARD EARL OF POWLS Lord Lieutenant and Custos Rotulorum of the Counties of SALOP AND MONTGOMERY This MAP of SHROPSHIRE is humbly and respectfully dedicated by his LORDSHIPS obliged and obedient Servant ROBERT BAUGH", dated 1808, covers the area but demonstrates no evidence for case SH/183/001.
- 2. Non-Ordnance Survey Commercial Map, SHR GREENWOODS 1827, entitled "Map of the County of SALOP FROM AN ACTUAL SURVEY BY C. & J. GREENWOOD.", dated 1827, covers the area but demonstrates no evidence for case SH/183/001.
- 3. Ordnance Survey Surveyors Drawings, SHR 326, entitled "PARTS OF Shropshire Cheshire and Flintshire", dated 1829, demonstrates evidence for all of route T000607. The route is observed to commence at the point labelled "Coiton" or "Cotton" on the map. The route is shown un-named and uncoloured on the Ordnance Surveyor's Drawings and is depicted as consisting of two parallel solid black lines. The route is observed to terminate at a point north east of the commencement point where it joins another route on the map.



4. Ordnance Survey 1" Old Series, SHR Ordnance Survey Old Series 1": 1mile, entitled "Folder 1 1833 - 1835", dated 1833 - 1835, demonstrates evidence for all of route T000607. The route is observed to commence to the south of "Whixall" at a point that lies east of "Cotton" marked on the map. The route is shown on the map and is depicted as consisting of two parallel solid black lines. The route is observed to terminate at a cross roads to the west of the "Stone & Cross" marked on the map.

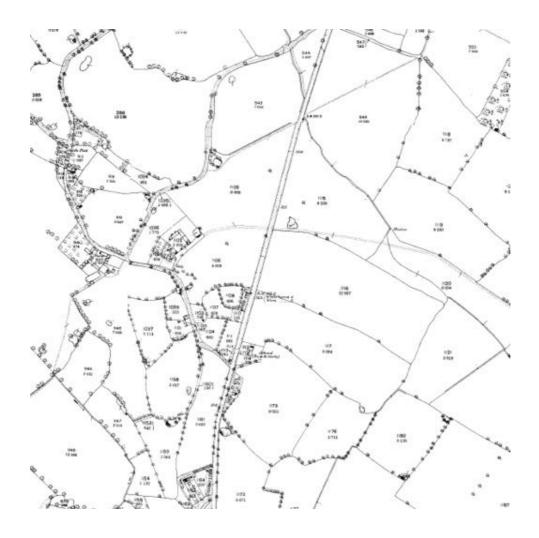


5. Tithe Apportionment, TNA IR 29/29/334, entitled "APPORTIONMENT of the RENT-CHARGE in lieu of TITHES in the Parish of Wem in the County of Salop", dated 1841, covers the area but demonstrates no evidence for case SH/183/001.

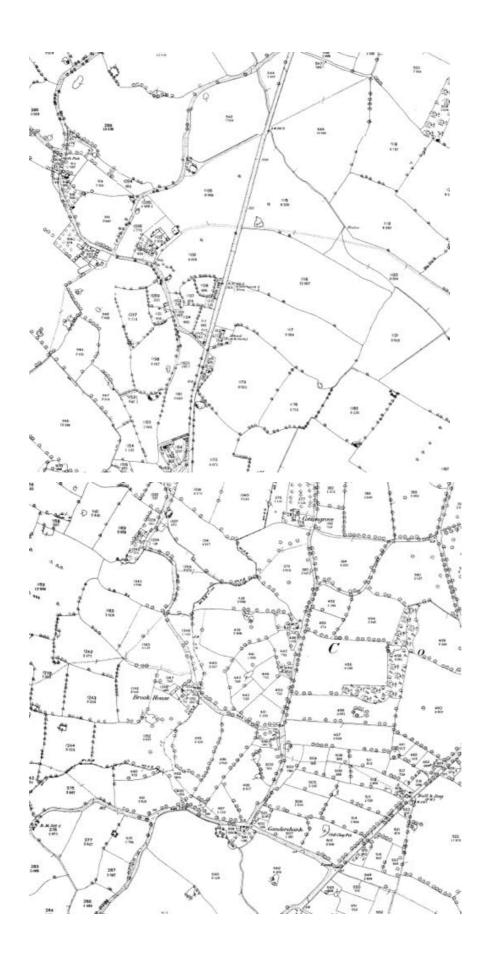
6. Tithe Map, TNA IR 30/29/334, entitled "Map of the Township of Edstaston and Coton in the Parish of Wem in the County of Salop", dated 1842, demonstrates evidence for all of route T000607. The route is observed to commence in the south east corner of parcel number "2315" on the map. The route is shown on the map un-numbered and not within a numbered parcel and is depicted as consisting of two solid parallel black lines. The route is observed to terminate midway along the eastern boundary of parcel number "2224" on the map.



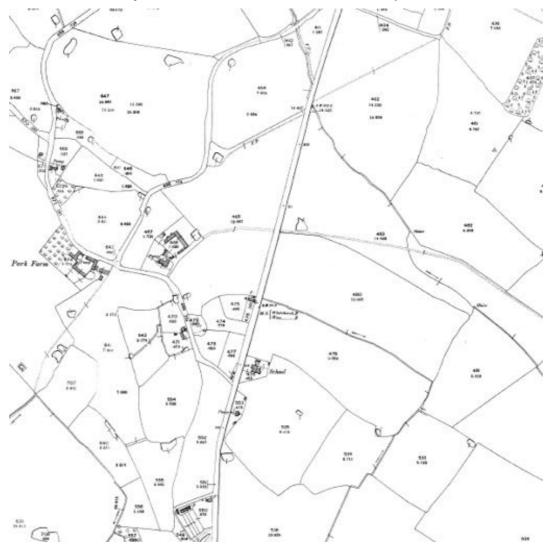
7. Ordnance Survey 25" 1st Edition, BL Vol 687 (25), entitled "Shropshire (Northern Division) Sheet XIV.8 - Wem & Prees Parishes", dated 1880, demonstrates evidence for part of route T000607. The route is observed to commence at the south east corner of parcel number "919" on the map. The route is shown specifically numbered on the map as number "1095" and is depicted as consisting of two parallel solid black lines with two dashed black lines along the centre. The route is observed to terminate midway along the western boundary of parcel number "543" on the map where it continues onto map sheet XIV.4.

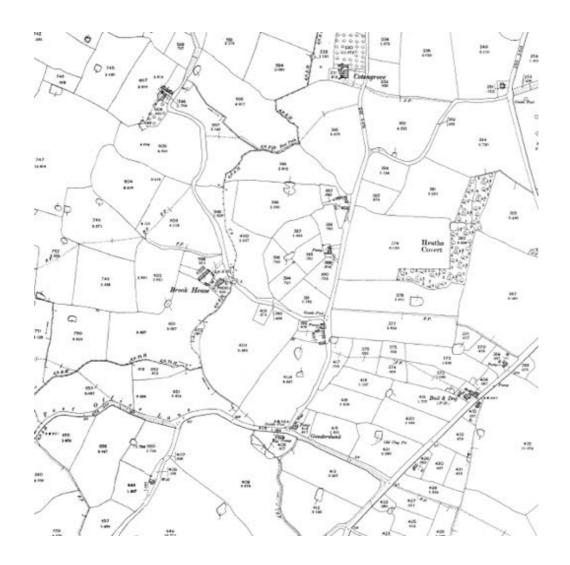


- 8. Ordnance Survey 25" 1st Edition Book of Reference, BL, entitled "Book of Reference to the Plan of the Parish of Prees in Shropshire", dated 1880, covers the area but demonstrates no evidence for case SH/183/001.
- 9. Ordnance Survey 25" 1st Edition, BL Vol 687 (20), entitled "Shropshire (Northern Division) Sheet XIV.4 Wem & Prees Parishes & Prees Parish (Det)", dated 1880, demonstrates evidence for part of route T000607. The route is observed to commence midway along the western boundary of parcel number "543" on the map where it continues on from map sheet XIV.8. The route is shown specifically numbered on the map as number "1095" and is depicted as consisting of two parallel solid black lines with two dashed black lines along the centre. The route is observed to terminate at the north east corner of parcel number "544" on the map (the termination point is shown on 30SJ5234 but the parcel number is shown on 30SJ5233).

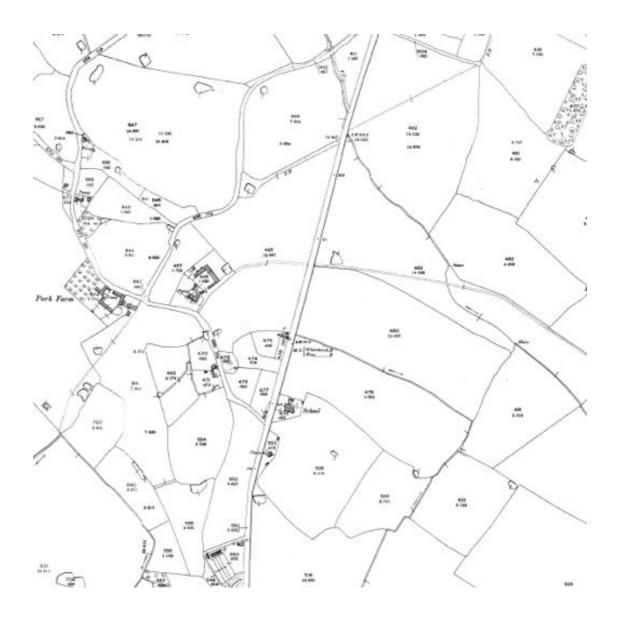


- 10. Ordnance Survey 25" 1st Edition Book of Reference, BL, entitled "Book of Reference to the Plan of the Parish of Wem, Shropshire-(Northern Division)", dated 1881, covers the area but demonstrates no evidence for case SH/183/001.
- 11. Ordnance Survey 25" 2nd Edition, BL 1599(20), entitled "SECOND EDITION 1901 SHROPSHIRE SHEET XIV. 4", dated 1899, demonstrates evidence for part of route T000607. The route is observed to commence midway along the western boundary of parcel number "464" on the map where it continues on from map sheet XIV.8. The route is shown on the map un-named and is depicted as consisting of two parallel solid black lines. The route is observed to change characteristics at the north east corner of parcel number "647" on the map. From here the route is depicted as consisting of two parallel black lines (solid and dashed). The route is observed to terminate at the north east corner of parcel number "411" on the map (the termination point is shown on 30SJ5234 but the parcel number is shown on 30SJ5233).





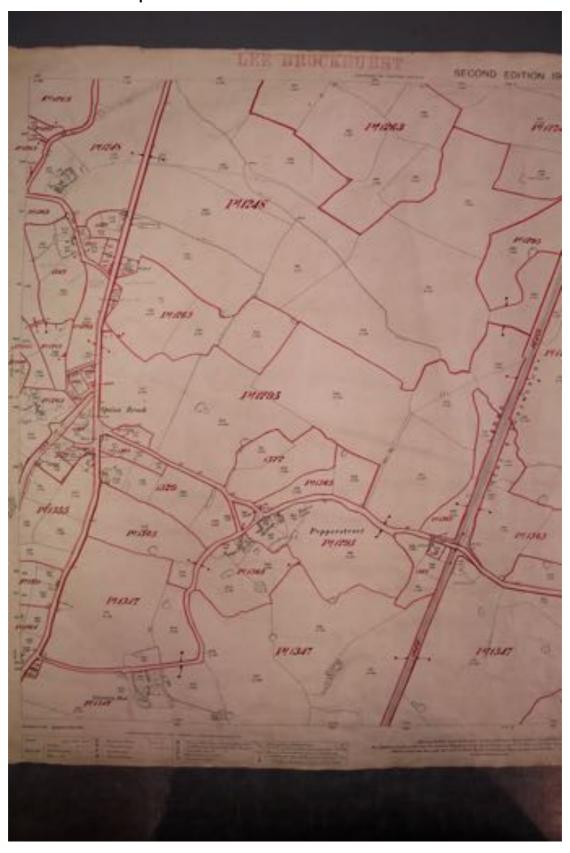
12. Ordnance Survey 25" 2nd Edition, BL 1599(23), entitled "SECOND EDITION 1901 SHROPSHIRE SHEET XIV. 8", dated 1900, demonstrates evidence for part of route T000607. The route is observed to commence at the south west corner of parcel number "467" on the map. The route is shown on the map un-named and is depicted as consisting of two parallel solid black lines. The route is observed to terminate midway along the western boundary of parcel number "464" on the map where it continues onto map sheet XIV. 4.



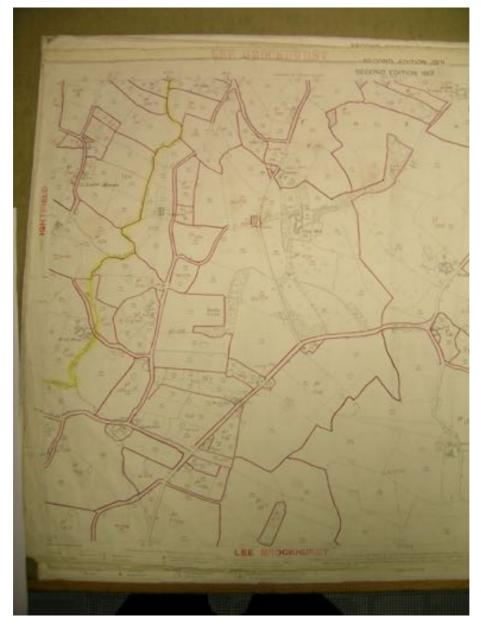
13. Ordnance Survey 1" New Series, BL Maps 1175 (134.) sheet 138, entitled "OS of England WEM", dated 1902, demonstrates evidence for all of route T000607. The route is observed to commence at a point north west of the "School" on the map. The route is shown on the map and is described in the key under the heading "3rd Class Metalled Road". The route is depicted as consisting of two parallel solid black lines. The route is observed to terminate at a point north east of the commencement point where it joins another route on the map.

14. Finance Act Survey Map, TNA IR 132/4/125, entitled "Shropshire Sheet XIV.8 - Second Edition 1901", dated 1909/1910, demonstrates evidence for part of route T000607. The route is observed to commence at the south west corner of OS parcel number "467" on the map. The route is shown uncoloured and

excluded from hereditaments. The route is observed to terminate midway along the western boundary of parcel number "464" on the map where it continues onto map sheet XIV. 4.



15. Finance Act Survey Map, TNA IR 132/4/121, entitled "Shropshire Sheet XIV.4 - Second Edition 1901", dated 1909/1910, demonstrates evidence for part of route T000607. The route is observed to commence midway along the western boundary of parcel number "464" on the map where it continues on from map sheet XIV.8. The route is shown uncoloured and excluded from hereditaments. The route is observed to terminate at the north east corner of parcel number "411" on the map.



16. Finance Act Survey Field Book, TNA IR 58/75865, entitled "Lee Brockhurst (Wem) Assessment No. 1201-1300", covers the area but demonstrates no evidence for case SH/183/001.

7. Interpretation of Evidence from Individual Records

Evidence of status:

This evidence concerns the existence of a public right of way. The ARU's research establishes whether a way is described as "public" or "private" and whether public rights can be inferred from other information provided within the documentary source. Evidence of status is categorised as follows:

Category	Name	Significance
Α	Express Dedication	Supporting evidence
B(i)	Surveyor's Opinion / Strong	
	Reputation	
B(ii)	Inferred Dedication / Reputation	
С	Neutral	Status neutral
D	Private	Contradictory evidence
E	Stopping Up	

The individual pieces of evidence which singly or together lead to a particular categorisation vary depending on the particular source being considered and are described in detail in Section 5 of the relevant Research Standard for that source.

The following items of evidence were found to relate to the status of the case file route:

Document Group	Evidence Cat.	Document	Date	See Section	Code	Code Description
Ordnance Survey Records Surveyors Drawings	С	SHR Map 326 - PARTS OF Shropshire Cheshire and Flintshire	- PARTS OF ropshire shire and	6.3	OSD1	Route shown un-coloured on Ordnance Surveyors Drawing Route shown un-coloured on Ordnance Surveyors Drawing
					OSD4	Route un- named on Ordnance Surveyor's Drawing
Ordnance Survey Records 1" Old Series	С	SHR Map Ordnance Survey Old Series 1": 1mile - Folder 1 1833 - 1835	1833 - 1835	6.4	OSM5	Route shown on OS 1" Old Series map

Tithe Survey Records	С	TNA Map IR 30/29/334Ma p of the Township of Edstaston and Coton in the Parish of Wem in the County of Salop	1842	6.6	тмз	Route shown on map un- numbered specifically or not contained within a numbered parcel
		BL Map Vol 687 (25) - Shropshire (Northern Division) Sheet IV.8 -	1880	6.7	OSM23	Route specifically numbered on plan
Ordnance		Wem & Prees Parishes			OSM2	Route un- named on map
Survey Records 25" 1st Edition	С	BL Map Vol 687 (20) - Shropshire (Northern			OSM23	Route specifically numbered on plan
		Division) Sheet XIV.4 - Wem & Prees Parishes & Prees Parish (Det)	1880	6.9	OSM2	Route un- named on map
	С	BL Map 1599(20) - SECOND EDITION 1901 SHROPSHIR E SHEET XIV. 4	1899	6.11	OSM12	Route Shown on OS 2nd Edition 25" Map
Ordnance Survey Records 25"					OSM9	Route un- named on map
2nd Edition		BL Map 1599(23) - SECOND EDITION			OSM12	Route Shown on OS 2nd Edition 25" Map
			1901 SHROPSHIR E SHEET XIV. 8.		0.12	OSM9
Ordnance Survey Records 1" New Series	B(ii)	BL Maps 1175 (134.) sheet 138 - OS of England	1902	6.13	OSM26	Route described as '3rd class metalled road' on key or Characteristic s Sheet
		WEM			OSM20	Route un- named on map
Finance Act Survey Records	B(i) TNA Map IR 132/4/125 - Shropshire Sheet XIV.8 - Second Edition 1901 TNA Map IR 132/4/121 - Shropshire Sheet XIV.4 - Second Edition 1901	132/4/125 - Shropshire Sheet XIV.8 - Second Edition 1901	1909/1910	6.14	FA1	Route excluded from Hdtmt
		132/4/121 - Shropshire Sheet XIV.4 - Second	1909/1910	6.15	FA1	Route excluded from Hdtmt

Evidence of class:

This evidence refers to the type of rights enjoyed over the case file route. Evidence is recorded according to the traditional classes of public right of way recorded in documentary evidence: i.e. footpath, bridleway or carriageway. The status and class together may be identified clearly in a document (e.g. public footpath, private carriageway, etc.), but in other cases information on class may not be specified (e.g. "highway").

The following items of evidence were found to relate to the class of the case file route:

Document Group	Document	Date	Code	Code Description
Ordnance Survey Records Surveyors Drawings	SHR Map 326 - PARTS OF Shropshire Cheshire and Flintshire	1829	RC14	Unspecified
Ordnance Survey Records 1" Old Series	SHR Map Ordnance Survey Old Series 1": 1mile - Folder 1 1833 - 1835	1833 - 1835	RC14	Unspecified
Tithe Survey Records	TNA Map IR 30/29/334Map of the Township of Edstaston and Coton in the Parish of Wem in the County of Salop	1842	RC14	Unspecified
Ordnance Survey Records 25" 1st	BL Map Vol 687 (25) - Shropshire (Northern Division) Sheet IV.8 - Wem & Prees Parishes	1880	RC14	Unspecified
Edition	BL Map Vol 687 (20) - Shropshire (Northern Division) Sheet XIV.4 - Wem & Prees Parishes & Prees Parish (Det)	1880	RC14	Unspecified
Ordnance Survey Records 25" 2nd Edition	BL Map 1599(20) - SECOND EDITION 1901 SHROPSHIRE SHEET XIV. 4	1899	RC14	Unspecified

	BL Map 1599(23) - SECOND EDITION 1901 SHROPSHIRE SHEET XIV. 8.	1900	RC14	Unspecified
Ordnance Survey Records 1" New Series	BL Maps 1175 (134.) sheet 138 - OS of England WEM	1902	RC12	Road
Finance Act Survey	TNA Map IR 132/4/125 - Shropshire Sheet XIV.8 - Second Edition 1901	1909/1910	RC14	Unspecified
Records	TNA Map IR 132/4/121 - Shropshire Sheet XIV.4 - Second Edition 1901	1909/1910	RC14	Unspecified

Evidence of physical characteristics:

This evidence relates to the physical appearance of the case file route as recorded in documentary sources, even if these sources do not themselves contain evidence of the route's status or class.

Items of evidence relating to physical characteristics are recorded using a series of 'physical appearance' codes.

The following items of evidence were found to relate to the physical characteristics of the case file route:

Document Group	Document	Date	Code	Code Description
Ordnance Survey Records Surveyors Drawings	SHR Map 326 - PARTS OF Shropshire Cheshire and Flintshire	1829	PA1	two parallel solid black lines
Ordnance Survey Records 1" Old Series	SHR Map Ordnance Survey Old Series 1": 1mile - Folder 1 1833 - 1835	1833 - 1835	PA1	two parallel solid black lines
Tithe Survey Records	TNA Map IR 30/29/334Map of the Township of Edstaston and Coton in the Parish of Wem in the County of Salop	1842	PA1	two parallel solid black lines
Ordnance Survey	BL Map Vol 687 (24)	1880	PA14	two parallel solid

Edition	Records 25" 1st	- Shropshire			black lines with two
Parish & Prees Parish (Det)	Edition	·			dashed black lines
Parish (Det)		Sheet XIV.7 - Wem			along the centre
BL Map Vol 687 (25) - Shropshire (Northern Division) Sheet IV.8 - Wem & Press Parishes		Parish & Prees			
- Shropshire (Northern Division) Sheet IV.8 - Wem & Prees Parishes BL Map Vol 687 (20) - Shropshire (Northern Division) Sheet XIV.4 - Wem & Prees Parishes BL Map Vol 687 (20) - Shropshire (Northern Division) Sheet XIV.4 - Wem & Prees Parish (Det) BL Map 1599 (23) - SECOND EDITION 1901 SHROPSHIRE SHEET XIV.7 BL Map Cordnance Survey Records 25" 2nd Edition Edition Edition Edition Ordnance Survey Records 1" New Series Os of England WEM Os of England WEM Finance Act Survey Records Finance Act Survey Finance Act Survey Records Finance Act Survey Finance Act Surv		Parish (Det)			
- Shropshire (Northern Division) Sheet IV.8 - Wem & Prees Parishes BL Map Vol 687 (20) - Shropshire (Northern Division) Sheet XIV.4 - Wem & Prees Parishes & Prees Parish (Det) BL Map 1599 (23) - SECOND EDITION 1901 SHROPSHIRE SHEET XIV. 7 BL Map 1599(20) - SECOND PA1		BL Map Vol 687 (25)			
(Northern Division) Sheet IV.8 - Wem & Prees Parishes		- Shropshire			
Sheet IV. 8 - Wem & Prees Parishes Bl. Map Vol 687 (20) - Shropshire (Northern Division) Sheet XIV.4 - Wem & Prees Parishes & Prees Pa		(Northern Division)	1880	PA14	
Prees Parishes		Sheet IV.8 - Wem &			
- Shropshire (Northern Division) Sheet XIV.4 - Wem & Prees Parishes & Prees Parish (Det) BL Map 1599 (23) - SECOND EDITION 1901 SHROPSHIRE SHEET XIV. 7 BL Map Ordnance Survey Records 25" 2nd Edition Edition Edition Finance Act Survey Series Pani Shropshire Shropshire Sheet Shropshire Sheet Shropshire Sheet Pani two parallel solid black lines two parallel solid black lines two parallel solid black lines 1899 Pani two parallel solid black lines Insel (solid and dashed) Pani two parallel solid black lines Insel (solid and dashed) Pani two parallel solid black lines Insel (solid and dashed) Pani two parallel solid black lines Insel (solid and dashed) Pani two parallel solid black lines Insel (solid and dashed) Pani two parallel solid black lines Insel (solid and dashed) Pani two parallel solid black lines Insel (solid and dashed) Pani two parallel solid black lines Insel (solid and dashed) Pani two parallel solid black lines Insel (solid and dashed) Pani two parallel solid black lines Insel (solid and dashed) Pani two parallel solid black lines Insel (solid and dashed) Pani two parallel solid black lines		Prees Parishes			along the centre
(Northern Division) Sheet XIV.4 - Wem & Prees Parishes & Prees Parishes & Prees Parish (Det)		BL Map Vol 687 (20)			
Sheet XIV.4 - Wem & Prees Parishes & Prees Parishes & Prees Parish (Det) BL Map 1599 (23) - SECOND EDITION 1901 SHROPSHIRE SHEET XIV. 7 BL Map 1599(20) - SECOND EDITION 1599(20) - SECOND EDITION 1909 PA1 two parallel solid black lines black l		- Shropshire			two parallel solid
Sheet XIV.4 - Wem & Prees Parishes & Prees Parishes & Prees Parish (Det)		(Northern Division)			black lines with two
Prees Parish (Det) BL Map 1599 (23) - SECOND EDITION 1899 PA1 two parallel solid black lines two parallel solid two parallel sol		Sheet XIV.4 - Wem	1880	PA14	dashed black lines
BL Map 1599 (23) -		& Prees Parishes &			along the centre
SECOND EDITION 1901 SHROPSHIRE SHEET XIV. 7 BL Map PA1 two parallel solid black lines PA2 two parallel solid black lines PA3 two parallel solid black lines PA4 two parallel solid black lines		Prees Parish (Det)			
1901 SHROPSHIRE SHEET XIV. 7 BL Map PA1 two parallel solid black lines		BL Map 1599 (23) -			
1901 SHROPSHIRE SHEET XIV. 7 BL Map PA1 two parallel solid black lines		SECOND EDITION	4000	DA4	two parallel solid
BL Map		1901 SHROPSHIRE	1899	PA1	black lines
Ordnance Survey 1599(20) - SECOND PA1 black lines Records 25" 2nd EDITION 1901 1899 two parallel black lines Edition SHROPSHIRE SHEET XIV. 4 PA7 lines (solid and dashed) BL Map 1599(23) - SECOND EDITION 1901 SHROPSHIRE SHEET XIV. 8. 1900 PA1 two parallel solid black lines Ordnance Survey Records 1" New Series BL Map Maps 1175 (134.) sheet 138 - OS of England WEM 1902 PA1 two parallel solid black lines TNA Map IR 132/4/125 - Shropshire Sheet XIV.8 - Second Edition 1901 1909/1910 PA1 two parallel solid black lines Finance Act Survey Records TNA Map IR 132/4/121 - Shropshire Sheet 1909/1910 PA1 two parallel solid black lines		SHEET XIV. 7			
Drdnance Survey 1599(20) - SECOND EDITION 1901 1899 two parallel black lines two parallel black lines SHEOPSHIRE SHEET XIV. 4 BL Map 1599(23) - SECOND EDITION 1901 SHROPSHIRE SHEET XIV. 8		BL Map		DA4	two parallel solid
Edition	Ordnance Survey	1599(20) - SECOND		PAT	black lines
SHEET XIV. 4 dashed) BL Map 1599(23) - SECOND EDITION 1901 SHROPSHIRE SHEET XIV. 8. Ordnance Survey Records 1" New Series OS of England WEM	Records 25" 2nd	EDITION 1901	1899		two parallel black
BL Map 1599(23) -	Edition	SHROPSHIRE		PA7	lines (solid and
SECOND EDITION 1901 SHROPSHIRE SHEET XIV. 8. Ordnance Survey Records 1" New Series Series OS of England WEM TNA Map IR 132/4/125 - Shropshire Sheet XIV.8 - Second Finance Act Survey Records TNA Map IR 132/4/121 - Shropshire Sheet Shropshire Sheet 1909/1910 PA1 two parallel solid black lines		SHEET XIV. 4			dashed)
1901 SHROPSHIRE 1900		BL Map 1599(23) -			
1901 SHROPSHIRE SHEET XIV. 8.		SECOND EDITION	4000	DA4	two parallel solid
Ordnance Survey BL Map Maps 1175 1902 PA1 two parallel solid black lines Series OS of England WEM TNA Map IR 132/4/125 - 1909/1910 PA1 two parallel solid black lines Finance Act Survey Edition 1901 Finance Act Survey TNA Map IR 132/4/121 - 1909/1910 PA1 two parallel solid black lines Shropshire Sheet 1909/1910 PA1 two parallel solid black lines		1901 SHROPSHIRE	1900	PA1	black lines
Records 1" New (134.) sheet 138 - 1902 PA1 two parallel solid black lines		SHEET XIV. 8.			
Records 1" New (134.) sheet 138 - 1902 PA1 black lines	Ordnance Survey	BL Map Maps 1175			
Series OS of England WEM TNA Map IR 132/4/125 - Shropshire Sheet XIV.8 - Second Edition 1901 TNA Map IR 132/4/121 - Shropshire Sheet 1909/1910 PA1 two parallel solid black lines two parallel solid two paralle	Records 1" New	(134.) sheet 138 -	1902	PA1	
132/4/125 - Shropshire Sheet 1909/1910 PA1 two parallel solid black lines	Series	OS of England WEM			black lines
Shropshire Sheet		TNA Map IR			
Shropshire Sheet		132/4/125 -			
XIV.8 - Second Edition 1901		Shropshire Sheet	1909/1910	PA1	
Records TNA Map IR 132/4/121 - Shropshire Sheet 1909/1910 PA1 two parallel solid black lines		XIV.8 - Second			black lines
132/4/121 - Shropshire Sheet 1909/1910 PA1 two parallel solid black lines	Finance Act Survey	Edition 1901			
Shropshire Sheet 1909/1910 PA1 two parallel solid black lines	Records	TNA Map IR			
Shropshire Sheet 1909/1910 PA1 black lines		132/4/121 -			h mar-11-1 12-1
VIV.4 Canada Diack lines		Shropshire Sheet	1909/1910	PA1	•
XIV.4 - Second		XIV.4 - Second			DIACK lines
Edition 1901		Edition 1901			

Evidence of width:

This evidence relates to the legal width of the case file route – for example, legally defined widths (e.g. in Inclosure Awards).

There is no evidence to support a legal width for the route.

8. Overall Evaluation of Evidence

The evaluation of the evidence has been carried out in accordance with the Discovering Lost Ways Project's series of Research Standards (for specific references see Appendix A below).

Findings from the main documentary sources:

1. Tithe Survey Records

The Tithe Survey map examined demonstrates evidence for the route as a physical feature only. The route is shown un-numbered and not contained within a numbered parcel therefore there is no evidence for the route in the associated apportionment.

2. Finance Act Survey Records

The route is shown traversing two Finance Act Survey map sheets with both sheets demonstrating evidence for the route. The route is shown uncoloured and excluded from hereditaments. This suggests that the route was considered to be a public highway at the time of the Finance Act survey, but does not in itself provide evidence about the class of rights that existed over it.

3. Ordnance Survey Records

a. Ordnance Survey Surveyor's Drawings

The Ordnance Survey Surveyor's Drawing demonstrates evidence for the route as a physical feature only where it is shown uncoloured and un-named.

b. Ordnance Survey 1" Old Series

The Ordnance Survey 1" Old Series demonstrates evidence for the route as a physical feature only.

c. Ordnance Survey 25" 1st Edition

The Ordnance Survey 25" 1st Edition demonstrates evidence for the route as a physical feature only. The route is shown specifically numbered but there is no evidence for the route is corresponding book of reference.

d. Ordnance Survey 25" 2nd Edition

The Ordnance Survey 25" 2nd Edition demonstrates evidence for the route as a physical feature only. The route is shown un-named therefore the object name book has not been examined.

e. Ordnance Survey 1" Revised New Series

The Ordnance Survey 1" Revised New Series map demonstrates evidence for the route. The route is shown on the map is described in the key under the heading "3rd Class Metalled Roads". For the purpose of the Discovering Lost Ways Project research it has been agreed that the showing of routes as 1st, 2nd or 3rd class metalled roads on OS 1" Revised New Series maps will be taken as evidence of the existence of public vehicular rights. It is considered therefore that a public vehicular right of way existed over the route at the time of the survey.

Alignment of the case file route:

From the analysis of the Tithe Survey map and modern Ordnance Survey maps the route does not appear to have changed alignment.

Evidence of Width:

There is no evidence to support a legal width for the route.

Contradictory evidence:

No contradictory evidence was found for the route.

Outcome of the evaluation:

Case file SH/183/001 was included in the research scope by the Discovering of Lost Ways Project as the route is shown on the Ordnance Survey Explorer Mapping as an "Other Route with Public Access". The route is not currently recorded on the Definitive Map and Statement.

From the documents evidence examined it is possible to establish that the route is shown on the Finance Act Map uncoloured and excluded from hereditaments. This suggests that the route was considered to be a public highway at the time of the Finance Act survey, but does not in itself provide evidence about the class of rights that existed over it. The route is shown as a physical feature on the Tithe Survey map that was examined. The route is also shown on a number of Ordnance Survey maps, but there provide no evidence of status.

The Ordnance Survey 1" Revised New Series map demonstrates evidence for the

route. The route is described in the key under the heading "3rd Class Metalled Roads". For the purpose of the Discovering Lost Ways Project research it has been agreed that the showing of routes as 1st, 2nd or 3rd class metalled roads on OS 1" Revised New Series maps will be taken as evidence of the existence of public vehicular rights. It is considered therefore that a public vehicular right of way existed over the route at the time of the survey.

The evidence found meets the standards set out in Section 53 of the Wildlife & Countryside Act, 1981 that a public right of way subsists or is reasonably alleged to subsist and has therefore been categorised as "Strong", supporting the making of a definitive map modification order application to add the route to the Definitive Map.

Appendix A - Methodological Statement

A series of technical papers describing the standard for research carried out by the Archive Research Unit have been developed. The DLW Research Standards provide a basis for quality assurance of evidence reports produced by the ARU and the accreditation of any lost ways claims made by Natural England.

The following Research Standard technical papers were used to develop this evidence report:

Technical paper

Discovering Lost Ways Research Standard 2.0: Research Scope

Discovering Lost Ways Research Standard 3.3: Finance Act Survey Records

Discovering Lost Ways Research Standard 3.7: Ordnance Survey Records

Discovering Lost Ways Research Standard 4.0: Combining & Evaluating Evidence

Appendix B - Acknowledgements

In reproducing certain images from historic documents contained within this report

the following copyright terms and conditions apply:

The National Archives

Images reproduced by courtesy of The National Archives, London, England.

www.nationalarchives.gov.uk

The National Archives gives no warranty as to the accuracy, completeness or fitness

for the purpose of the information provided.

Images may be used only for purposes of research, private study or

education. Applications for any other use should be made to The National Archives

Image Library, Kew, Richmond, Surrey, TW9 4DU. Infringement of the above

condition may result in legal action.

Landmark Information Group

© And database right "Crown copyright and Landmark Information Group Ltd" (all

rights reserved 2007).

<u>Historic Ordnance Survey</u>

Where out of copyright images are reproduced from historic Ordnance Survey

material the appropriate catalogue reference number and date of publication are

indicated.

Case File: SH/183/001, Surveying Authority: Shropshire County Council

31