

#### APPLICATION FORM

## FOR A MODIFICATION TO THE DEFINITIVE MAP AND STATEMENT WILDLIFE AND COUNTRYSIDE ACT 1981

To: The Outdoor Recreation Manager, Outdoor Recreation, Shropshire Council, Shirehall, Abbey Foregate, Shrewsbury. SY2 6ND

I, Will Steel, for and on behalf of the British Horse Society, of Abbey Park, Stareton, Kenilworth, Warwickshire. CV8 2XZ.

hereby apply for an order under Section 53(2) of the Wildlife and Countryside Act 1981 modifying the Definitive Map and Statement for the area by:-

- (a) Adding the *bridleway* which runs from: Point A (OSGR SJ4951 3417) to Point C (OSGR SJ4962 3415) and from Point D (OSGR SJ4971 3412) to point B (OSGR SJ5012 3406) and
- (b) **Upgrading** to a *bridleway* the footpath which runs from: Point C (OSGR SJ4962 3415) to Point D (OSGR SJ4971 3412)

and shown on the map accompanying this application.

I attach copies of the following documentary evidence [including statement of witnesses] in support of this application:-

- Natural England Discovering Lost Ways Case File SH/195/019 BHS which contains copies of the following documents or extracts thereof:
- Canal Plan, SHR DP 295a, entitled "PLAN of the intended WHITCHURCH and Prees Branches", dated 1795
- Canal Plan, SHR 295b, entitled "Plan of the Deviation of the Whitchurch Line of the Ellesmere Canal", dated 1796
- Non-Ordnance Survey Commercial Map, SHR GREENWOODS 1827, entitled "Map of the County of SALOP FROM AN ACTUAL SURVEY Made in the Years 1816 & 1827 (...)", dated 1827
- . Ordnance Survey 1" Old Series, SHR Ordnance Survey Old Series 1": 1mile, entitled "Folder 1 1833 1835", dated 1833 1835
- Tithe Map, TNA IR 30/29/347, entitled "PLAN of the Township of WHIXALL in the Parish of Prees in the County of SALOP", dated 1847
- Ordnance Survey 25" 1st Edition, BL Vol 687 (18), entitled "Shropshire (Northern Division) Sheet XIV.2 -Wem Parish & Prees Parish (Detached)", dated 1880
- Ordnance Survey 25" 1st Edition, BL Vol 687 (19), entitled "Shropshire (Northern Division) Sheet XIV.3 -Wem Parish & Prees (Det)", dated 1880
- Ordnance Survey 25" 2nd Edition, BL 1599(18), entitled "SECOND EDITION SHROPSHIRE SHEET XIV.
   2", dated 1899
- Ordnance Survey 25" 2nd Edition, BL 1599 (19), entitled "SECOND EDITION 1901 SHROPSHIRE SHEET XIV. 3", dated 1899
- Ordnance Survey 25" 2nd Edition ONB, TNA OS35/5957, entitled "Name Book Sheet 14NW plans 1, 2, 5, 6", dated 1899
- Ordnance Survey 1" New Series, BL Maps 1175 (134.) sheet 138, entitled "OS of England WEM", dated 1902

- Finance Act Survey Map, TNA IR 132/4/119, entitled "Shropshire Sheet XIV.2, Flintshire Sheet XXVI.14 (part of) Second Edition 1901", dated 1909/1910
- Finance Act Survey Map, TNA IR 132/4/120, entitled "Shropshire Sheet XIV.3 Second Edition 1901", dated 1909/1910
- Estate Map, SHR D3651/E/1/3/3/26, entitled "WHIXALL ESTATE. AS ALLOTTED FOR SALE."

I/We understand that the information I/we have provided may be imparted to third parties.

Signed:

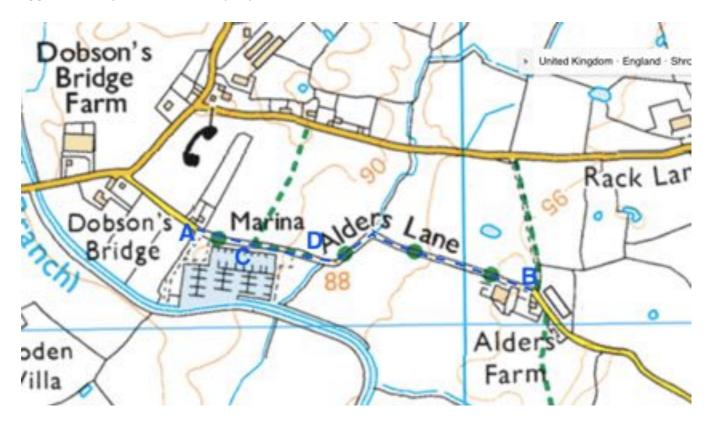
Date: 23/09/2020

### Wildlife and Countryside Act 1981

# Map to Accompany Definitive Map Modification Order Application

For a route at Alders Lane in the Parish of Whixall, Shropshire to be shown as a Public Bridleway

Applicant's Reference: DLW SH/95/019



23 / 09 / 2020

Map produced from extract of Ordnance Survey 1:25,000 scale mapping. When printed on A4 paper, the scale will be not less than 1:25,000 and thus meets the requirement of regulation 2 and regulation 8(2) of The Wildlife and Countryside (Definitive Maps and Statements)



Client:

## Natural England Discovering Lost Ways Project

Case File Ref. No.	SH/195/019
Name	Alders Lane
Historic County	Shropshire
Sub-Unit	Shropshire Sub-unit 1
Parish(es)	Whixall
Surveying Authority	Shropshire County Council
Definitive Map Ref. No.	None
Other Designation(s)	List of Streets (U1525/16).
Ref. No.	2101 01 0110010 (0 1020/10).
Route Length	651 metres
OS 1:10,000 Sheet(s)	SJ43SE, SJ53SW
Grid Ref (start)	SJ4951 3417
Grid Ref (end)	SJ5012 3406
ARU ASSESSMENT OUT	COME
Status/Class	Public carriageway
Strength	Strong
Comment	Shown excluded in the hereditaments on the Finance Act map, and Described as a 3rd class metalled road on the OS 1" New Series Map

Date:

02 May 2008

LandAspects Rowan House Lloyd Drive Ellesmere Port Cheshire CH65 9HQ

## **Table of Contents**

1.	Summary of Findings	6
2.	Description of Route	8
3.	Location Plan	9
4.	Current Definitive Paths	10
5.	Case File Route Map	11
6.	Details of Documentary Evidence	12
7.	Interpretation of Evidence from Individual Records	28
8.	Overall Evaluation of Evidence	36
App	pendix A - Methodological Statement	40
App	pendix B - Acknowledgements	41

#### 1. Summary of Findings

Case SH/195/019 was included in the research scope by the Discovering of Lost Ways Project as the route is shown on the Ordnance Survey Explorer Mapping as an "Other Route with Public Access". The route is not currently recorded on the Definitive Map and Statement, but is adopted by Shropshire County Council and recorded on the List of Streets (with reference U1525/16) and forms part of public footpath 0235/48-0/FP (the reference given on Shropshire County Council's definitive map and statement).

From the documents examined it is possible to establish that the case file route is shown on the Finance Act Survey map uncoloured and excluded from hereditaments. This suggests that the route was considered to be a public highway at the time of the Finance Act Survey, but does not in itself provide evidence about the class of rights that existed over it. The Non-OS Commercial map describes the route under the heading "Cross Roads" in the map. For the purposes of DLW research, the identification of a route as a cross road is taken as evidence of reputation of the route as a highway, but is not taken in itself to provide evidence of the class of these rights above that of a bridleway. The Ordnance survey records support the physical presence of the route. The Ordnance Survey 25" 2nd Edition demonstrates evidence for the route over two sheets. The route is shown on the map named as "Alders Lane". The associated object name book describes the route as a "thoroughfare". The route has the start and / or the end points of the route referred to, in this case as "a thoroughfare extending from near Dobhams Bridge to junction of roads half a mile NE of Whixall Hall". The authority for the name of the road is the owner / occupier of the local farm, therefore for a landowner to describe a route as a thoroughfare could be taken as the implication of public status over the route.

The Ordnance Survey 1" Revised New Series map demonstrates evidence for the route. The route is shown on the map is described in the key under the heading "3rd class metalled road". For the purpose of the Discovering Lost Ways Project research it has been agreed that the showing of routes as 1st 2nd and 3rd class metalled roads on OS 1" Revised New Series maps will be taken as evidence of public vehicular rights. It is considered therefore that a public vehicular right of way existed over the route at the time of the survey. The class of public carriageway is therefore considered to be appropriate.

The evidence found meets the standards set out in Section 53 of the Wildlife & Countryside Act, 1981 that a public right of way subsists or is reasonably alleged to

subsist and therefore been categorised as "Strong", supporting the making of a definitive map modification order application to add the route to the definitive map.

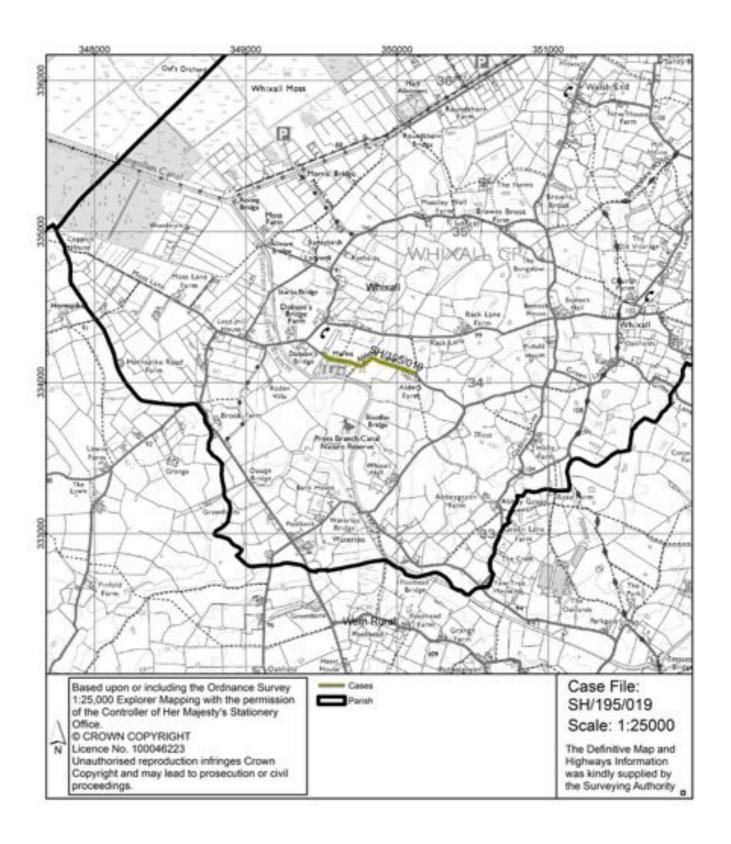
## 2. Description of Route

The route begins on Alders Lane (which has been given the reference U1525/10 on Shropshire County Council's List of Streets) at coordinate SJ4951 3417 (point A on the Case File Route Map). The route then heads in an easterly direction, to where it terminates on Alders Lane (which has been given the reference U1525/10 on Shropshire County Council's List of Streets) at coordinate SJ5012 3406 (point B on the Case File Route Map).

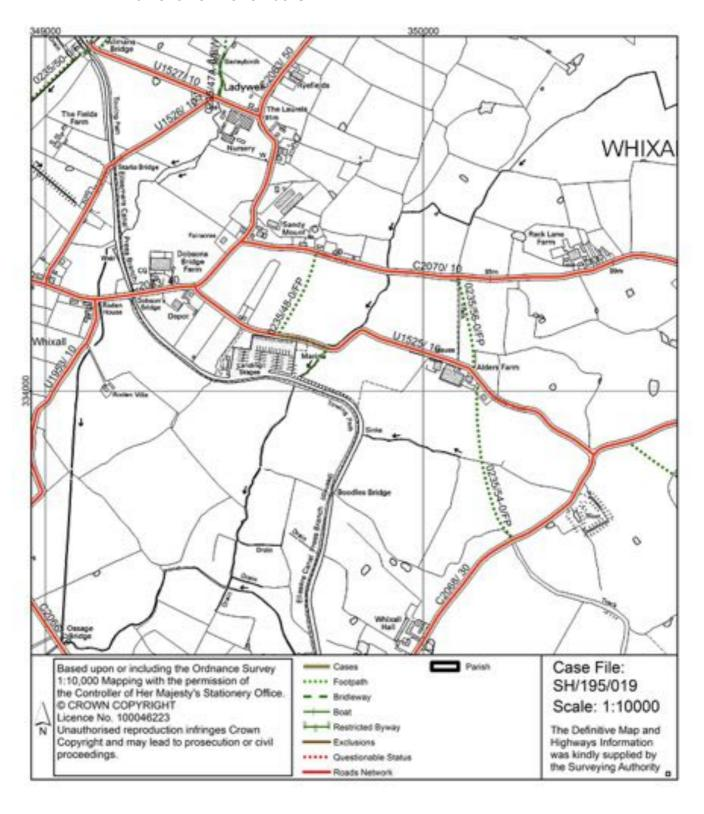
The route has a length of 651 metres.

During the research process, the whole of the case file reference number SH/195/019 was identified with the case route number T000692. Both references are used in section 6 of this report. Where supporting evidence or conflicting evidence is being described, the case route number is used (in bold). Where there is no evidence, the case file reference number is used (plain text).

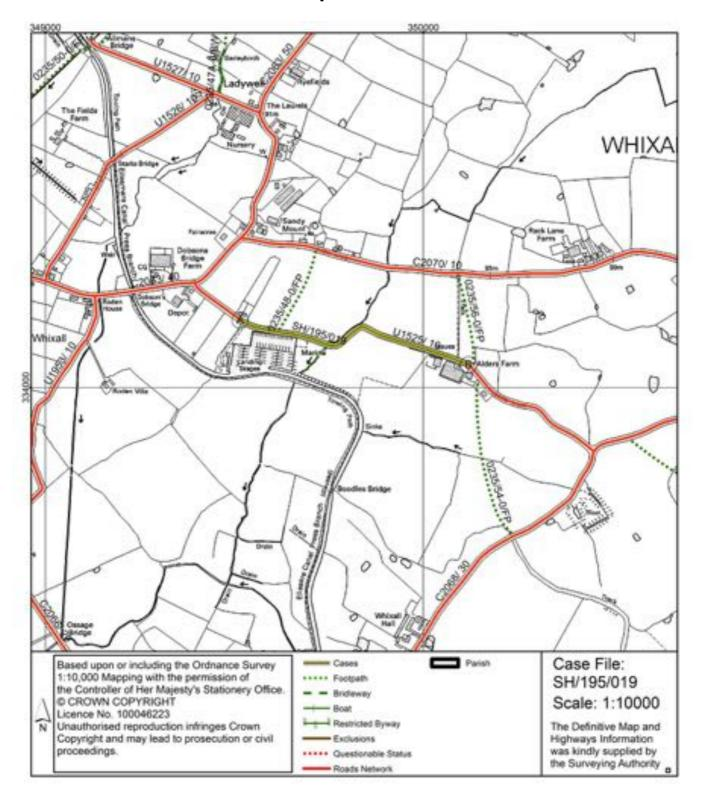
### 3. Location Plan



#### 4. Current Definitive Paths



## 5. Case File Route Map



## 6. Details of Documentary Evidence

Records were examined at the locations detailed in the following table. A reference code has been allocated to each archive.

Archive	Address	Reference code
British Library	The British Library, St Pancras, 96	BL
Difficient Library	Euston Road, London, NW1 2DB	BL .
Shropshire Record	Castle Gates,	
Office	Shrewsbury,	SHR
Office	SY1 2AQ.	
House of Lords	Parliamentary Archives, HLRO,	
Records Office	London, SW1A 0PW, United	HLRO
Records Office	Kingdom	
	LandAspects, Rowan House, Lloyd	
LandAspects	Drive. Ellesmere Port, Cheshire,	LA
	CH65 9HQ	
The National Archives	The National Archives, Kew,	TNA
The National Alchives	Richmond, Surrey, TW9 4DU	IIVA

The following records were examined as part of the research programme. The documents are listed in chronological order. Those documents that are considered to contain relevant evidence for case SH/195/019 are shown in **bold**. This information is arranged in a standard format as follows:

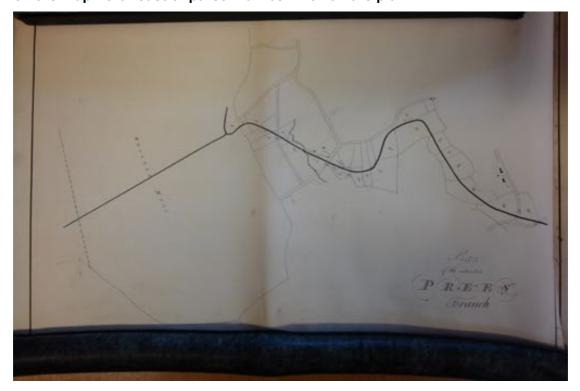
Document Type, the Archive Reference Code, followed by the Document Reference Code, the Title and Date.

Where a document was researched at the British Library (with an archive reference code BL) no digital image was captured.

The Ordnance Survey 25" 1st and 2nd Edition image tiles (© And database right "Crown copyright and Landmark Information Group Ltd" all rights reserved 2007) included within each case file may not, on occasions, exactly reflect the original versions that have been used for research purposes. The original maps held at the British Library may not always be identical in extent and content to the image tiles

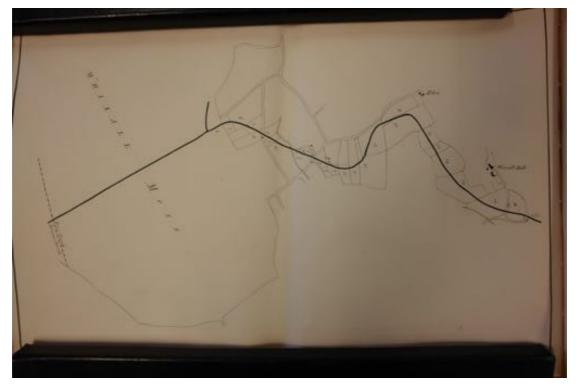
provided by Landmark. The image tiles can therefore only be used as a guide as to what the original document held at the British Library depicted. If the reader of the case files wishes to qualify any statements that have been in the file then they should consult versions held at the British Library.

- 1. Canal Book of Reference, SHR DP 295b, entitled "Reference to the Deviation of the Whitchurch Line of the Ellesmere Canal with the Prees and Ellesmere Branches", dated 1795, covers the area but demonstrates no evidence for case SH/195/019.
- 2. Canal Plan, SHR DP 295a, entitled "PLAN of the intended WHITCHURCH and Prees Branches", dated 1795, demonstrates evidence for all of route T000692. The route is observed to commence at the north west corner of parcel number "11" on the plan. The route is shown but is un-numbered and is depicted as consisting of two parallel solid black lines. The route is not shown on the Limits of Deviation. The route is observed to terminate at the buildings marked on the map north east of parcel number "13" on the plan.



3. Canal Book of Reference, SHR DP 295a, entitled "Reference to the Deviation of the Whitchurch Line of the Ellesmere Canal with the Prees and Ellesmere Branches", covers the area but demonstrates no evidence for case SH/195/019.


4. Canal Plan, SHR 295b, entitled "Plan of the Deviation of the Whitchurch Line of the Ellesmere Canal", dated 1796, demonstrates evidence for all of route T000692. The route is observed to commence at the north west corner of parcel number "12" on the plan. The route is shown but is un-numbered and is depicted as consisting of two parallel solid black lines. The plan does not show the Limits of Deviation. The route is observed to terminate to the west of the "Alders" on the plan.



- 5. Non-Ordnance Survey Commercial Map, SHR R BAUGH 1808 sheet 2, entitled "To the Right Honourable EDWARD EARL OF POWIS Lord Lieutenant and Custos Rotulorum of the Counties of SALOP AND MONTGOMERY This MAP of SHROPSHIRE is humbly and respectfully dedicated by his LORDSHIPS obliged and obedient Servant ROBERT BAUGH", dated 1808, covers the area but demonstrates no evidence for case SH/195/019.
- 6. Inclosure Map, SHR QE/1/2/44, entitled "Plan of Whixall Moss Referred to in the Annexed Award", dated 1821, covers the area but demonstrates no evidence for case SH/195/019.
- 7. Inclosure Award, SHR QE/1/2/44, covers the area but demonstrates no evidence for case SH/195/019.

8. Non-Ordnance Survey Commercial Map, SHR GREENWOODS 1827, entitled "Map of the County of SALOP FROM AN ACTUAL SURVEY Made in the Years 1816 & 1827 BY C. & J. GREENWOOD, Most Respectfully Dedicated To The NOBILITY, CLERGY & GENTRY OF Shropshire, By THE PROPRIETORS GREENWOOD, PRINGLE & Co. Regent Street. Pall Mall.... ", dated 1827, demonstrates evidence for all of route T000692. The route is observed to commence to the west of the "A" in the place name "Alders" on the map. The route is shown on map and is described under the heading "Cross Roads" in the map key. The route is depicted as consisting of two parallel solid black lines. The route is observed to terminate to the south of the letter "d" of "Alders" on the map.







- 9. Ordnance Survey Surveyors Drawings, BL 326, entitled "PARTS OF Shropshire Cheshire and Flintshire", dated 1829, demonstrates evidence for all of route T000692. The route is observed to commence south west of "Barley Birch" on the map. The route is shown uncoloured on the Ordnance Surveyor's Drawings and is depicted as consisting of two parallel solid black lines. The route is shown un-named on the Ordnance Surveyor's Drawing. The route is observed to terminate south east of "Barley Birch" on the map.
- 10. Ordnance Survey 1" Old Series, SHR Ordnance Survey Old Series 1": 1mile, entitled "Folder 1 1833 1835", dated 1833 1835, demonstrates evidence for all of route T000692. The route is observed to commence at the second junction south west of "Lady Well" on the map. The route is shown on the map and is depicted as consisting of two parallel solid black lines. The route is observed to terminate at the road junction to the west of "Alders" on the map.



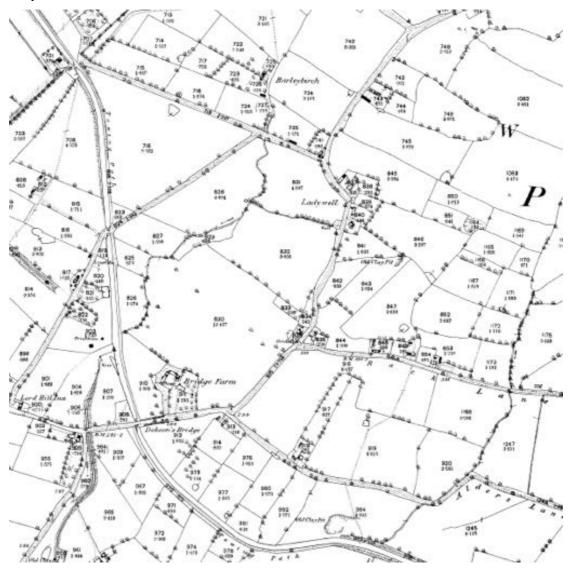
11. Tithe Map, TNA IR 30/29/347, entitled "PLAN of the Township of WHIXALL in the Parish of Prees in the County of SALOP", dated 1847, demonstrates evidence for all of route T000692. The route is observed to commence at the north west corner of parcel number "242" on the map. The route is shown but is un-numbered and not within a numbered parcel and is depicted as consisting of two parallel solid black lines (in-filled). The route is observed to terminate at the south eastern corner of parcel number "290" on the map.





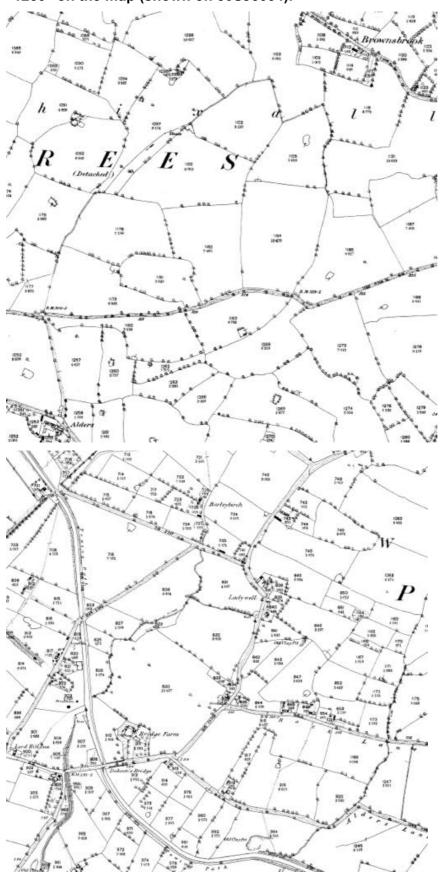
- 12. Tithe Apportionment, TNA IR 29/29/347, entitled "APPORTIONMENT of the RENT-CHARGE in lieu of TITHES in the Township of Whixall in the Parish of Prees in the County of Salop.", dated 1847, covers the area but demonstrates no evidence for case SH/195/019.
- 13. Ordnance Survey 25" 1st Edition, BL Vol 687 (18), entitled "Shropshire (Northern Division) Sheet XIV.2 Wem Parish & Prees Parish (Detached)", dated 1880, demonstrates evidence for part of route T000692. The route is observed to commence at the south west corner of parcel number "919" on the map. The route is shown on the map and named as "Alders Lane" and is

depicted as consisting of two parallel solid lines with two dashed black lines through the centre. The route is observed to terminate midway along the eastern boundary of parcel number "920" on the map where it continues onto map sheet XIV.3.

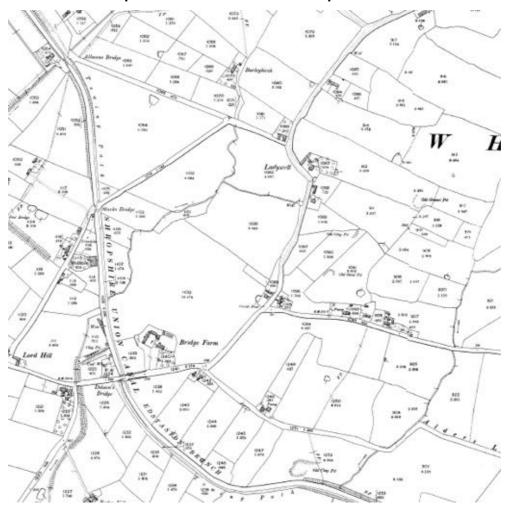


14. Ordnance Survey 25" 1st Edition, BL Vol 687 (19), entitled "Shropshire (Northern Division) Sheet XIV.3 - Wem Parish & Prees (Det)", dated 1880, demonstrates evidence for part of route T000692. The route is observed to commence midway along the eastern boundary of parcel number "920" on the map where it continues on from map sheet XIV.2 (shown on 30SJ4934). The route is shown on the map and named as "Alders Lane" and is depicted as consisting of two parallel solid lines with two dashed black lines through the centre. The route is shown specifically numbered on the map as "1248". The

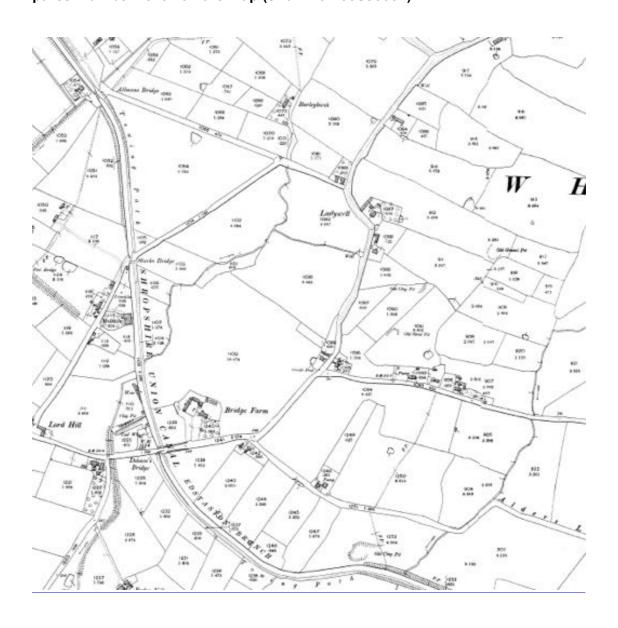
route is observed to terminate at the south east corner of parcel number "1250" on the map (shown on 30SJ5034).

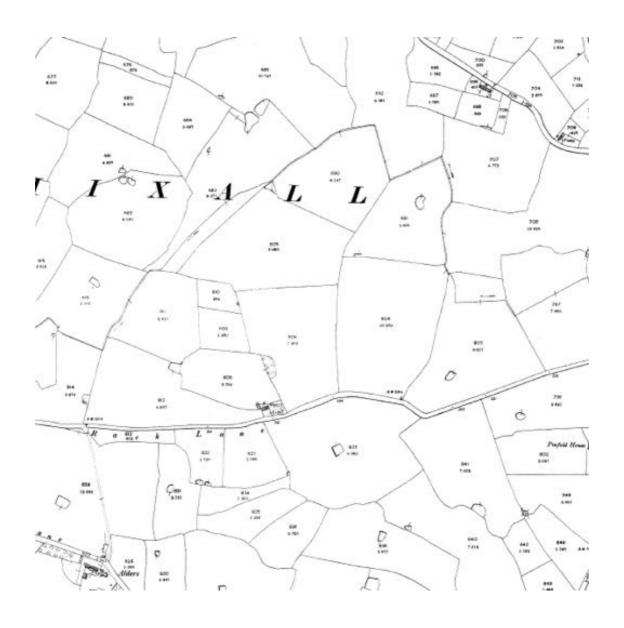


- 15. Ordnance Survey 25" 1st Edition Book of Reference, BL, entitled "Book of Reference to the Plan of the Parish of Prees in Shropshire", dated 1880, covers the area but demonstrates no evidence for case SH/195/019.
- 16. Ordnance Survey 25" 1st Edition Book of Reference, BL, entitled "Book of Reference to the Plan of the Parish of Wem, Shropshire-(Northern Division)", dated 1881, covers the area but demonstrates no evidence for case SH/195/019.
- 17. Ordnance Survey 25" 2nd Edition, BL 1599(18), entitled "SECOND EDITION SHROPSHIRE SHEET XIV. 2", dated 1899, demonstrates evidence for part of route T000692. The route is observed to commence at the south west corner of parcel number "1250" on the map. The route is shown on the map un-named and is depicted as consisting of two parallel solid black lines. The route is observed to terminate midway along the eastern boundary of parcel number "904" on this map where it continues onto map sheet XIV.3.



18. Ordnance Survey 25" 2nd Edition, BL 1599 (19), entitled "SECOND EDITION 1901 SHROPSHIRE SHEET XIV. 3", dated 1899, demonstrates evidence for part of route T000692. The route is observed to commence midway along the eastern boundary of parcel number "904" on this map where it continues on from map sheet XIV.2 (shown on 30SJ4934). The route is shown on the map and named as "Alders Lane" and is depicted as consisting of two parallel solid black lines. The route is observed to terminate at the south west corner of parcel number "829" on the map (shown on 30SJ5034).





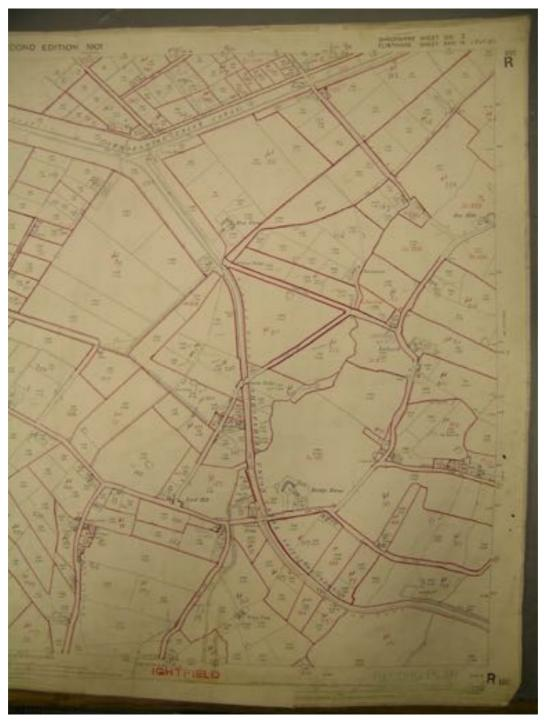
19. Ordnance Survey 25" 2nd Edition ONB, TNA OS35/5957, entitled "Name Book Sheet 14NW - plans 1, 2, 5, 6", dated 1899, demonstrates evidence for all of route T000692. The route is described in a manner which implies public status, i.e. as "thoroughfare" on page "14.NW". The route has the start and / or the end points of the route annotated as "To" or "From" in this case as "a thoroughfare extending from near Dobhams Bridge to junction of roads half a mile NE of Whixall Hall".

	INI	DEX to OBJECT NAME BOOK	of SHEE	T Is A.B. Chargoting	
Name of Organia	he	Name of Objects	Top	Name of Organia	- Page
Man trace	100	and and	100	Mary Alexander	1
Aldere land	1	surption hand handed	1	Personal Student	
		Faced	1	More long	13
Virlaghinas	100	Consider.			
tind bonie	100	Serve + Section 7		Yes sever	
these hartford hough	12	3 45 (1)	15	Conteres	
Carl Blancan	18				
Gardine Contra		Lagrand .		Arraya Sandya	
Ballings Filling	9	Lord Will	100		
endye to	15	Egreat Soffice		Herfold	
		Concest Marie		Fartheast	
Light have	12	Somethow to the	100	Fretting	-
Classing has		Louise Will			1000
		Execut Goris		Read time	-
Constant Strongs	16	Western 1		Serve .	1
		Berkerest Classet		Horizon Bridge	
Total	12	Springers I	118	Free Steel	
		Marie Charles		Kra kille	
Stange	34	(Summer)			
Lisa-ta-T	1/2	Burgardine Blooks		Miretin and there	
		Survey 7		Maryoting Anion County	

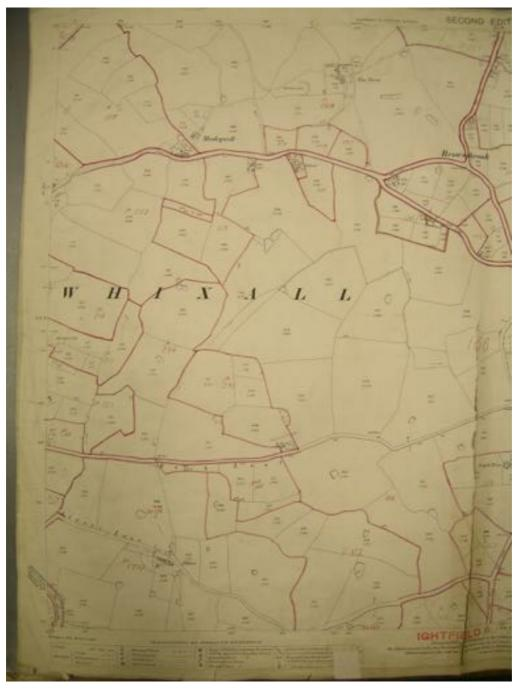
Edit of Year	Torino moles of	Arthrelip for three modes of		with		en collected contract of the 19th of life of
na wellow on the Plate.	Apolling the new Name	Name .	3		Die.	Which may be executed of Entered
Bridge Farm	Bioge From	Mr. J. Charles rome, comple.	XH.	2 9	4	Andy to properly in the records and go the properly of in the records two of the J. Weber
Roden Villa	* Roden Villa	M. V. Logan Besterd Hall Hand M. J. Browll campier. M. J. Device	XIV-3	4	6.	is amost formation established about 19 Class rock of the where respectly by Grant Epopoly of #3 transforbilled
Ladywell &	Ledywell	Mr. P. Davies				Novembel Archiet Colorete Charles and word of Northern Hall
Ench Lane	Red Lane	Step Havies	XV	2.	L	A thoroughfur extending from non- ladyworld to a prochess of Indias Politic Hold Holl
Alders Lane	Aldri Vane	No 9 Houses	TW.		L	a Harring lifers collecting from more token Bridge I sometime parts miles of the well be the
Chranchire this		that the lay says the	EV.		ć	All the state of t
Statesten known	(Heall)					CALL COLANY

20. Ordnance Survey 1" New Series, BL Maps 1175 (134.) sheet 138, entitled "OS of England WEM", dated 1902, demonstrates evidence for all of route T000692. The route is observed to commence north west of "Alders" on the map. The route is shown on the map consisting of depicted as consisting of two parallel solid black lines and is described in the key under the heading "3rd class metalled road". The route is observed to terminate at "Alders" on the map.

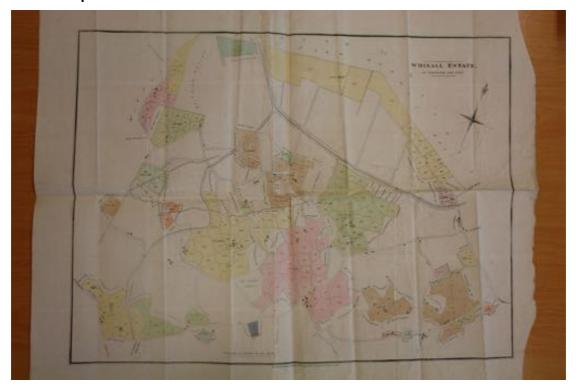
21. Finance Act Survey Map, TNA IR 132/4/119, entitled "Shropshire Sheet XIV.2, Flintshire Sheet XXVI.14 (part of) - Second Edition 1901", dated 1909/1910, demonstrates evidence for part of route T000692. The route is observed to commence at the south west corner of OS parcel number "1250" on the map. The route is shown uncoloured and excluded from hereditaments. The route is observed to terminate midway along the eastern boundary of OS parcel number "904" on this map where it continues onto OS map sheet XIV.3.



22. Finance Act Survey Map, TNA IR 132/4/120, entitled "Shropshire Sheet XIV.3 - Second Edition 1901", dated 1909/1910, demonstrates evidence for part of route T000692. The route is observed to commence midway along the eastern boundary of parcel number "904" on this map where it continues on from OS map sheet XIV.2. The route is shown uncoloured and excluded from hereditaments. The route is observed to terminate at the south west corner of parcel number "829" on the map.



23. Estate Map, SHR D3651/E/1/3/3/26, entitled "WHIXALL ESTATE. AS ALLOTTED FOR SALE.", demonstrates evidence for all of route T000692. The route is observed to commence at the north west corner of parcel number "127" on the map. The route is shown on the map un-numbered and not within a numbered parcel and is as consisting of two parallel solid black lines. The route is observed to terminate at the north east corner of parcel number "133" on the map.



#### 7. Interpretation of Evidence from Individual Records

#### **Evidence of status:**

This evidence concerns the existence of a public right of way. The ARU's research establishes whether a way is described as "public" or "private" and whether public rights can be inferred from other information provided within the documentary source. Evidence of status is categorised as follows:

Category	Name	Significance
Α	Express Dedication	Supporting evidence
B(i) Surveyor's Opinion / Strong		
Reputation		
B(ii)	Inferred Dedication / Reputation	
С	Neutral	Status neutral
D	Private	Contradictory evidence
E	Stopping Up	

The individual pieces of evidence which singly or together lead to a particular categorisation vary depending on the particular source being considered and are described in detail in Section 5 of the relevant Research Standard for that source.

The following items of evidence were found to relate to the status of the case file route:

Document Group	Evidence Cat.	Document	Date	See Section	Code	Code Description
Deposited		SHR Plan DP 295a - PLAN of the	1795		CP4	Route un- numbered on plan
		intended WHITCHURC H and Prees Branches		6.2	CP12	LOD not shown on plan
Canal Records	С	SHR Plan 295b - Plan of the Deviation	1796	6.4	CP4	Route un- numbered on plan
		of the Whitchurch Line of the Ellesmere Canal			CP12	LOD not shown on plan
Non-OS Commercial Mapping	B(ii)	SHR Map GREENWOO DS 1827 - Map of the County of SALOP FROM AN ACTUAL SURVEY Made in the Years 1816 & 1827 BY C. & J.	1827	6.8	NOS15	Shown on map as Driving Road or Crossroad

	I			Т		1
		GREENWOO D, Most Respectfully Dedicated To The NOBILITY, CLERGY & GENTRY OF Shropshire, By THE PROPRIETO RS GREENWOO D, PRINGLE & Co. Regent Street. Pall Mall				
Ordnance Survey Records Surveyors Drawings	С	BL Map 326 - PARTS OF Shropshire Cheshire and Flintshire	1829	6.9	OSD1	Route shown un-coloured on Ordnance Surveyors Drawing Route shown un-coloured on Ordnance Surveyors Drawing
					OSD4	Route un- named on Ordnance Surveyor's Drawing
Ordnance Survey Records 1" Old Series	С	SHR Map Ordnance Survey Old Series 1": 1mile - Folder 1 1833 - 1835	1833 - 1835	6.10	OSM5	Route shown on OS 1" Old Series map
Tithe Survey Records	С	TNA Map IR/30/29/347 - PLAN of the Township of WHIXALL in the Parish of Prees in the County of SALOP	1847	6.11	TM3	Route shown on map not numbered specifically or within numbered parcel
		BL Map Vol 687 (18) - Shropshire			OSM1	Route named on map
Ordnance Survey Records 25"	С	(Northern Division) Sheet XIV.2 - Wem Parish & Prees Parish (Detached)	1880	6.13	OSM23	Route specifically numbered on plan
1st Edition		BL Map Vol 687 (19) - Shropshire			OSM1	Route named on map
		(Northern Division) Sheet XIV.3 - Wem Parish & Prees (Det)	1880	6.14	OSM23	Route specifically numbered on plan
Ordnance Survey Records 25" 2nd Edition	С	BL Map 1599(18) - SECOND EDITION SHROPSHIR E SHEET XIV. 2.	1899	6.17	OSM12	Route Shown on OS 2nd Edition 25" Map

				,		,	
Ordnance Survey Records 25" 2nd Edition	С	BL Map 1599 (19) - SECOND EDITION 1901 SHROPSHIR E SHEET XIV. 3.	1899	6.18	OSM8	Route named on map	
Ordnance Survey Records 25" 2nd Edition	TNA OS35/5957 - Name Book Sheet 14NW 1924 6.19			ONB5	Route described as non-status specific i.e 'Occupation Road' or 'Footpath'		
2nd Edition ONB		- plans 1,2,5,6			ONB3	Description mentions start and / or end points i.e. - 'To' or 'from'	
Ordnance Survey Records 1" New Series	B(ii)	BL Maps 1175 (134.) sheet 138 - OS of England	1902	6.20	OSM26	Route described as '3rd class metalled road' on key or Characteristic s Sheet	
			WEM			OSM20	Route un- named on map
Finance Act Survey Records	B(i)	TNA Map IR 132/4/119 - Shropshire Sheet XIV.2, Flintshire Sheet XXVI.14 (part of) - Second Edition 1901	1909/1910	6.21	FA1	Route excluded from Hdtmt	
		TNA Map IR 132/4/120 - Shropshire Sheet XIV.3 - Second Edition 1901	1909/1910	6.22	FA1	Route excluded from Hdtmt	
Estate Records	С	SHR Map D3651/E/1/3/ 3/26 WHIXALL ESTATE. AS ALLOTTED FOR SALE	Not given	6.23	EM2	Route shown on map un- numbered and not within a numbered parcel	

#### **Evidence of class:**

This evidence refers to the type of rights enjoyed over the case file route. Evidence is recorded according to the traditional classes of public right of way recorded in documentary evidence: i.e. footpath, bridleway or carriageway. The status and class together may be identified clearly in a document (e.g. public footpath, private carriageway, etc.), but in other cases information on class may not be specified (e.g. "highway").

The following items of evidence were found to relate to the class of the case file route:

Document Group	Document	Date	Code	Code Description
	SHR Plan DP 295a -			
Denesited Canal	PLAN of the			
Deposited Canal	intended	1795	RC14	Unspecified
Records	WHITCHURCH and			
	Prees Branches			
	SHR Plan 295b -			
	Plan of the Deviation			
Deposited Canal	of the Whitchurch	1796	RC14	Unspecified
Records	Line of the			
	Ellesmere Canal			
	SHR Map			
	GREENWOODS			
	1827 - Map of the			
	County of SALOP			
	FROM AN ACTUAL			
	SURVEY Made in			
	the Years 1816 &			
	1827 BY C. & J.			
	GREENWOOD,			
Non-OS Commercial	Most Respectfully	1827	RC12	Road
Mapping		1027	KC12	Noau
	Dedicated To The			
	NOBILITY, CLERGY			
	& GENTRY OF			
	Shropshire, By THE			
	PROPRIETORS			
	GREENWOOD,			
	PRINGLE & Co.			
	Regent Street. Pall			
	Mall			
Ordnance Survey	SHR Map 326 -			
Records Surveyors	PARTS OF	1829	RC14	Unspecified
Drawings	Shropshire Cheshire	.020		Cop cocu
Brawingo	and Flintshire			
Ordnance Survey	SHR Map Ordnance			
Records 1" Old	Survey Old Series	1833 - 1835	RC14	Unspecified
Series	1": 1mile - Folder 1	1033 - 1033	1014	Onspecified
Selles	1833 - 1835			
	TNA Map			
	IR/30/29/347 - PLAN			
T:41 C	of the Township of			
Tithe Survey	WHIXALL in the	1847	RC14	Unspecified
Records	Parish of Prees in			
	the County of			
	SALOP			

Records 26" 1st   Edition	Ordnance Survey	BL Map Vol 687 (18) - Shropshire (Northern Division)			
Discrimination   Second Septiment   Second Septiment   Sheet XIV.3 - Wem   Parish & Prees (Det)		Sheet XIV.2 - Wem Parish & Prees	1880	RC15	Lane
Ordnance Survey Records 25" 1st Edition Sheet XIV.3 - Wem Parish & Prees (Det)  Ordnance Survey Records 25" 2nd Edition SHROPSHIRE SHEET XIV. 2.  Ordnance Survey Records 25" 2nd Edition Sheet XIV.3 - Wem A 1899 RC15 Lane  Ordnance Survey Records 25" 2nd Edition SHROPSHIRE SHEET XIV. 3.  Ordnance Survey Records 1" New Series OS of England WEM  TNA Map IR 132/4/119 - Shropshire Sheet XIV.2, Flinishire Sheet XXV.14 (part of) - Second Edition 1901  TNA Map IR 132/4/120 - Shropshire Sheet XIV.3 - Second Edition 1901  Ordnance Survey Records Records TNA Map IR 132/4/120 - Shropshire Sheet XIV.3 - Second Edition 1901  Ordnance Survey Records 25" 2nd Edition ONB  TNA Map IR 132/4/120 - Shropshire Sheet XIV.3 - Second Edition 1901  Ordnance Survey Records 25" 2nd Edition ONB  Lane  RC15  Lane  RC14  Unspecified  Unspecified  Neutral  Unspecified  Neutral  Neutral  Neutral  Neutral  Unspecified  Neutral  Neutral  Neutral  Neutral  Unspecified  Neutral					
Records 25" 1st Edition					
Edition	-		4000	5045	
Parish & Prees (Det)			1880	RC15	Lane
Drdnance Survey Records 25" 2nd Edition	Edition				
SECOND EDITION   SHROPSHIRE   SHEET XIV. 2.		` ,			
Records 25" 2nd Edition	Ordnance Survey				
SHEET XIV. 2.   BL Map 1599 (19) -   SECOND EDITION   1899   RC14   Unspecified   Un	Records 25" 2nd		1899	RC15	Lane
Ordnance Survey Records 25" 2nd Edition         BL Map 1599 (19) - SECOND EDITION 1901 SHROPSHIRE SHEET XIV. 3.         1899         RC14         Unspecified           Ordnance Survey Records 1" New Series         BL Maps 1175 (134.) sheet 138 - OS of England WEM         1902         RC12         Road           Finance Act Survey Records         TNA Map IR 132/4/119 - Shropshire Sheet XIV.2, Flintshire Sheet XXVI.14 (part of) - Second Edition 1901         1909/1910         RC14         Unspecified           Finance Act Survey Records         TNA Map IR 132/4/120 - Shropshire Sheet XIV.3 - Second Edition 1901         1909/1910         RC14         Unspecified           Ordnance Survey Records 25" 2nd Edition ONB         TNA OS35/5957 - Name Book Sheet 14NW - plans 1.2,5,6         1924         RC10         Neutral           Estate Records         WHIXALL ESTATE.         Not given         RC14         Unspecified	Edition				
Ordnance Survey Records 25" 2nd Edition         SECOND EDITION 1901 SHROPSHIRE SHEET XIV. 3.         1899         RC14         Unspecified           Ordnance Survey Records 1" New Series         BL Maps 1175 (134.) sheet 138 - OS of England WEM         1902         RC12         Road           Finance Act Survey Records         TNA Map IR 132/4/119 - Shropshire Sheet XIV.2, Flintshire Sheet XXVI.14 (part of) - Second Edition 1901         1909/1910         RC14         Unspecified           Finance Act Survey Records         TNA Map IR 132/4/120 - Shropshire Sheet XIV.3 - Second Edition 1901         1909/1910         RC14         Unspecified           Ordnance Survey Records 25" 2nd Edition ONB         TNA OS35/5957 - Name Book Sheet 14NW - plans 1.2,5,6         1924         RC10         Neutral           Estate Records         WHIXALL ESTATE.         Not given         RC14         Unspecified					
Records 25" 2nd Edition	Ordnance Survey				
Dispecified   Sheet XIV. 3.   Sheet XIV. 3.   Series   Series   OS of England WEM   Series   OS of England WEM   TNA Map IR   132/4/119 - Shropshire Sheet   XIV.2, Flintshire   Sheet XXVI.14 (part of) - Second Edition   1901   TNA Map IR   132/4/120 - Shropshire Sheet   XIV.3 - Second   Edition 1901   TNA OS35/5957 - Name Book Sheet   14NW - plans   Edition ONB   1,2,5,6   SHR Map   D3651/E/1/3/3/26   Estate Records   WHIXALL ESTATE.   Not given   RC14   Unspecified   RC14   Unspecified   Unspecified   RC14   Unspecified   Unspecified   Neutral   Unspecified   Unspecified   Neutral	Records 25" 2nd		1899	RC14	Unspecified
Ordnance Survey         BL Maps 1175         1902         RC12         Road           Series         OS of England WEM         TNA Map IR         132/4/119 - Shropshire Sheet         VXIV.2, Flintshire         1909/1910         RC14         Unspecified           Finance Act Survey Records         TNA Map IR 132/4/120 - Shropshire Sheet XIV.3 - Second Edition 1901         1909/1910         RC14         Unspecified           Finance Act Survey Records         Shropshire Sheet XIV.3 - Second Edition 1901         1909/1910         RC14         Unspecified           Ordnance Survey Records 25" 2nd Edition ONB         TNA OS35/5957 - Name Book Sheet 14NW - plans 1,2,5,6         1924         RC10         Neutral           Estate Records         WHIXALL ESTATE.         Not given         RC14         Unspecified	Edition				
Records 1" New Series	Ordnanaa Survey				
Series	-		1002	DC12	Poad
Finance Act Survey Records  TNA Map IR  132/4/119 - Shropshire Sheet XIV.2, Flintshire Sheet XXVI.14 (part of) - Second Edition 1901  TNA Map IR  132/4/120 - Shropshire Sheet XIV.3 - Second Edition 1901  TNA OS35/5957 - Name Book Sheet 14NW - plans 1,2,5,6  SHR Map D3651/E/1/3/3/26  WHIXALL ESTATE.  Not given  RC14  Unspecified  Unspecified  RC14  Unspecified  RC10  Neutral			1902	KG12	Noau
Toda   Part	OCIICS	_			
Shropshire Sheet   XIV.2, Flintshire   Sheet XXVI.14 (part of) - Second Edition   1901   TNA Map IR   132/4/120 - Shropshire Sheet   XIV.3 - Second   Edition 1901   TNA OS35/5957 - Name Book Sheet   14NW - plans   1,2,5,6   SHR Map   D3651/E/1/3/3/26   Estate Records   WHIXALL ESTATE.   Not given   RC14   Unspecified   U					
Records					
Sheet XXVI.14 (part of) - Second Edition 1901	Finance Act Survey	-	1909/1910	RC14	Unspecified
of) - Second Edition 1901  TNA Map IR 132/4/120 - Shropshire Sheet XIV.3 - Second Edition 1901  TNA OS35/5957 - Name Book Sheet 14NW - plans 1,2,5,6  SHR Map D3651/E/1/3/3/26  Estate Records  WHIXALL ESTATE.  Not given  RC14  Unspecified  RC14  Unspecified  HRC10  Neutral  RC10  Neutral  Neutral	Records	•	1000/1010	1.011	Choposinou
TNA Map IR   132/4/120 -   Shropshire Sheet   XIV.3 - Second   Edition 1901   TNA OS35/5957 -   Name Book Sheet   14NW - plans   1,2,5,6   SHR Map   D3651/E/1/3/3/26   WHIXALL ESTATE.   Not given   RC14   Unspecified   Unspecified   Unspecified   RC14   Unspecified   Unspecified   Unspecified   RC14   Unspecified   Unspe					
TNA Map IR   132/4/120 -   Shropshire Sheet   XIV.3 - Second   Edition 1901   TNA OS35/5957 -   Name Book Sheet   14NW - plans   1,2,5,6   SHR Map   D3651/E/1/3/3/26   Estate Records   WHIXALL ESTATE.   Not given   RC14   Unspecified   Un		l '			
132/4/120 -   Shropshire Sheet   XIV.3 - Second   Edition 1901   TNA OS35/5957 -   Name Book Sheet   14NW - plans   1,2,5,6   SHR Map   D3651/E/1/3/3/26   WHIXALL ESTATE.   Not given   RC14   Unspecified   Unsp					
Shropshire Sheet					
Neutral   Records   XIV.3 - Second   Edition 1901			1909/1910	RC14	Unspecified
Ordnance Survey Records 25" 2nd Edition ONB  TNA OS35/5957 - Name Book Sheet 14NW - plans 1,2,5,6  SHR Map D3651/E/1/3/3/26  WHIXALL ESTATE.  Not given  RC10  Neutral  Neutral  HRC10  Neutral  Neutral	Records	·			·
Ordnance Survey         Name Book Sheet         1924         RC10         Neutral           Edition ONB         1,2,5,6         SHR Map         D3651/E/1/3/3/26           Estate Records         WHIXALL ESTATE.         Not given         RC10         Unspecified		Edition 1901			
Ordnance Survey         Name Book Sheet         1924         RC10         Neutral           Edition ONB         1,2,5,6         SHR Map         D3651/E/1/3/3/26           Estate Records         WHIXALL ESTATE.         Not given         RC10         Unspecified		TNA OS35/5957 -			
### Edition ONB ### 14NW - plans					
## 1,2,5,6    SHR Map		14NW - plans	1924	RC10	Neutral
SHR Map D3651/E/1/3/3/26 Estate Records WHIXALL ESTATE. Not given RC14 Unspecified	Edition ONB				
D3651/E/1/3/3/26 Estate Records WHIXALL ESTATE. Not given RC14 Unspecified					
		•			
	Estate Records	WHIXALL ESTATE.	Not given	RC14	Unspecified
		AS ALLOTTED FOR			
SALE		SALE			

## **Evidence of physical characteristics:**

This evidence relates to the physical appearance of the case file route as recorded in documentary sources, even if these sources do not themselves contain evidence of the route's status or class.

Items of evidence relating to physical characteristics are recorded using a series of 'physical appearance' codes.

The following items of evidence were found to relate to the physical characteristics of the case file route:

Document Group	Document	Date	Code	Code Description
Deposited Canal Records	SHR Plan DP 295a - PLAN of the intended WHITCHURCH and Prees Branches	1795	PA1	two parallel solid black lines
Deposited Canal Records	SHR Plan 295b - Plan of the Deviation of the Whitchurch Line of the Ellesmere Canal	1796	PA1	two parallel solid black lines
Non-OS Commercial Mapping	SHR Map GREENWOODS 1827 - Map of the County of SALOP FROM AN ACTUAL SURVEY Made in the Years 1816 & 1827 BY C. & J. GREENWOOD, Most Respectfully Dedicated To The NOBILITY, CLERGY & GENTRY OF Shropshire, By THE PROPRIETORS GREENWOOD, PRINGLE & Co. Regent Street. Pall Mall	1827	PA1	two parallel solid black lines
Ordnance Survey Records Surveyors Drawings	SHR Map 326 - PARTS OF Shropshire Cheshire and Flintshire	1829	PA1	two parallel solid black lines
Ordnance Survey Records 1" Old Series	SHR Map Ordnance Survey Old Series 1": 1mile - Folder 1 1833 - 1835	1833 - 1835	PA1	two parallel solid black lines
Tithe Survey Records	TNA Map IR/30/29/347 - PLAN of the Township of WHIXALL in the	1847	PA3	two parallel solid black lines (in-filled)

	Parish of Prees in			
	the County of			
	SALOP			
Ordnance Survey Records 25" 1st Edition	BL Map Vol 687 (18)	1880		
	- Shropshire		PA2	two parallel dashed black lines
	(Northern Division)			
	Sheet XIV.2 - Wem			
	Parish & Prees			
	Parish (Detached)			
	BL Map Vol 687 (19)			
Ordnance Survey Records 25" 1st Edition	- Shropshire	1880	PA2	two parallel dashed black lines
	(Northern Division)			
	Sheet XIV.3 - Wem			
	Parish & Prees (Det)			
	BL Map 1599(18) -			
Ordnance Survey Records 25" 2nd Edition	SECOND EDITION	1899	PA1	two parallel solid
	SHROPSHIRE			black lines
	SHEET XIV. 2.			
Ordnance Survey Records 25" 2nd Edition	BL 1599 (19) -	1899	PA1	two parallel solid black lines
	SECOND EDITION 1901 SHROPSHIRE			
	SHEET XIV. 3.			
Outle see Outle				
Ordnance Survey	BL Maps 1175	4000	DA4	two parallel solid
Records 1" New	(134.) sheet 138 -	1902	PA1	black lines
Series	OS of England WEM			
Finance Act Survey Records	TNA Map IR	1909/1910	PA1	two parallel solid black lines
	132/4/119 -			
	Shropshire Sheet			
	XIV.2, Flintshire			
	Sheet XXVI.14 (part			
	of) - Second Edition			
	1901			
Finance Act Survey Records	TNA Map IR	1909/1910	PA1	two parallel solid black lines
	132/4/120 -			
	Shropshire Sheet			
	XIV.3 - Second			
	Edition 1901			
Estate Records	SHR Map	Not given	PA1	two parallel solid
	D3651/E/1/3/3/26			
	WHIXALL ESTATE.			black lines
	AS ALLOTTED FOR			DIACK IIIIES
	SALE			
	<u> </u>		1	1

#### **Evidence of width:**

This evidence relates to the legal width of the case file route – for example, legally defined widths (e.g. in Inclosure Awards).

There is no evidence to support a legal width for the route.

#### 8. Overall Evaluation of Evidence

The evaluation of the evidence has been carried out in accordance with the Discovering Lost Ways Project's series of Research Standards (for specific references see Appendix A below).

#### Findings from the main documentary sources:

#### 1. Tithe Survey Records

The Tithe Survey map demonstrates evidence for the route as a physical feature only. The route is shown un-numbered and not within a numbered parcel therefore there is no evidence for the route in the corresponding apportionment.

#### 2. Finance Act Survey Records

The Finance Act Survey map demonstrates evidence for the route. It is shown uncoloured and excluded from hereditaments. This suggests that the route was considered to be a public highway at the time of the Finance Act Survey, but does not in itself provide evidence about the class of rights that existed over it.

#### 3. Deposited Canal Records

The Canal Records show evidence for the route on two plans. The route is shown but is un-numbered and not within a numbered parcel therefore there is no evidence for the route in the corresponding books of reference.

#### 4. Estate Records

One Estate map demonstrates evidence for the route as a physical feature only.

#### 5. Non-Ordnance Survey Commercial Mapping

One Non-Ordnance Survey Commercial map (Greenwood's) demonstrates evidence for the route. The route is shown on map described in the key under the heading "Cross Roads". For the purposes of DLW research, the identification of a route as a cross road is taken as evidence of reputation of the route as a highway, but is not taken in itself to provide evidence of the class of these rights above that of a bridleway.

#### 6. Ordnance Survey Records

#### a. Ordnance Survey Surveyor's Drawings

The Ordnance Survey Surveyor's Drawing demonstrates evidence for the route as a physical feature only.

#### b. Ordnance Survey 1" Old Series

The Ordnance Survey 1" Old Series map demonstrates evidence for the route as a physical feature only.

#### c. Ordnance Survey 25" 1st Edition

The Ordnance Survey 25" 1st Edition demonstrates evidence for the route over two sheets. The route is shown on the map and named as "Alders Lane". The route is shown specifically numbered but there is no evidence for the route is the associated book of reference.

#### d. Ordnance Survey 25" 2nd Edition

The Ordnance Survey 25" 2nd Edition demonstrates evidence for the route over two sheets. The route is shown on the map and named as "Alders Lane". The associated object name book describes the route as a "thoroughfare". The route has the start and / or the end points of the route referred to, in this case as "a thoroughfare extending from near Dobhams Bridge to junction of roads half a mile NE of Whixall Hall". The authority for the name of the road is the owner / occupier of the local farm, therefore for a landowner to describe a route as a thoroughfare could be taken as the implication of public status over the route.

#### e. Ordnance Survey 1" Revised New Series

The Ordnance Survey 1" Revised New Series map demonstrates evidence for the route. The route is shown on the map is described in the key under the heading "3rd class metalled road". For the purpose of the Discovering Lost Ways Project research it has been agreed that the showing of routes as 1st 2nd and 3rd class metalled roads on OS 1" New Series maps will be taken as evidence of public vehicular rights. It is considered therefore that a public vehicular right of way existed over the route at the time of the survey.

#### Alignment of the case file route:

From the analysis of the early Deposited Canal plans and modern Ordnance Survey maps the route does not appear to have changed alignment.

#### **Evidence of Width:**

There is no evidence to support a legal width for the route.

#### **Contradictory evidence:**

No contradictory evidence was found for the route.

#### Outcome of the evaluation:

Case SH/195/019 was included in the research scope by the Discovering of Lost Ways Project as the route is shown on the Ordnance Survey Explorer Mapping as an "Other Route with Public Access". The route is not currently recorded on the Definitive Map and Statement, but is adopted by Shropshire County Council and recorded on the List of Streets (with reference U1525/16) and forms part of public footpath 0235/48-0/FP (the reference given on Shropshire County Council's definitive map and statement).

From the documents examined it is possible to establish that the case file route is shown on the Finance Act Survey map uncoloured and excluded from hereditaments. This suggests that the route was considered to be a public highway at the time of the Finance Act Survey, but does not in itself provide evidence about the class of rights that existed over it. The Non-OS Commercial map describes the route under the heading "Cross Roads" in the map. For the purposes of DLW research, the identification of a route as a cross road is taken as evidence of reputation of the route as a highway, but is not taken in itself to provide evidence of the class of these rights above that of a bridleway. The Ordnance survey records support the physical presence of the route. The Ordnance Survey 25" 2nd Edition demonstrates evidence for the route over two sheets. The route is shown on the map named as "Alders Lane". The associated object name book describes the route as a "thoroughfare". The route has the start and / or the end points of the route referred to, in this case as "a thoroughfare extending from near Dobhams Bridge to junction of roads half a mile NE of Whixall Hall". The authority for the name of the road is the owner / occupier of the local farm, therefore for a landowner to describe a route as a thoroughfare could be taken as the implication of public status over the route.

The Ordnance Survey 1" Revised New Series map demonstrates evidence for the route. The route is shown on the map is described in the key under the heading "3rd class metalled road". For the purpose of the Discovering Lost Ways Project research it has been agreed that the showing of routes as 1st 2nd and 3rd class metalled roads on OS 1" Revised New Series maps will be taken as evidence of public

vehicular rights. It is considered therefore that a public vehicular right of way existed over the route at the time of the survey. The class of public carriageway is therefore considered to be appropriate.

The evidence found meets the standards set out in Section 53 of the Wildlife & Countryside Act, 1981 that a public right of way subsists or is reasonably alleged to subsist and therefore been categorised as "Strong", supporting the making of a definitive map modification order application to add the route to the definitive map.

#### **Appendix A - Methodological Statement**

A series of technical papers describing the standard for research carried out by the Archive Research Unit have been developed. The DLW Research Standards provide a basis for quality assurance of evidence reports produced by the ARU and the accreditation of any lost ways claims made by Natural England.

The following Research Standard technical papers were used to develop this evidence report:

#### **Technical paper**

Discovering Lost Ways Research Standard 2.0: Research Scope

Discovering Lost Ways Research Standard 3.2: Tithe Survey Records

Discovering Lost Ways Research Standard 3.3: Finance Act Survey Records

Discovering Lost Ways Research Standard 3.5: Deposited Canal Records

Discovering Lost Ways Research Standard 3.7: Ordnance Survey Records

Discovering Lost Ways Research Standard 3.8: Non-OS Commercial Mapping

Discovering Lost Ways Research Standard 4.0: Combining & Evaluating Evidence

Appendix B - Acknowledgements

In reproducing certain images from historic documents contained within this report

the following copyright terms and conditions apply:

The National Archives

Images reproduced by courtesy of The National Archives, London, England.

www.nationalarchives.gov.uk

The National Archives gives no warranty as to the accuracy, completeness or fitness

for the purpose of the information provided.

Images may be used only for purposes of research, private study or

education. Applications for any other use should be made to The National Archives

Image Library, Kew, Richmond, Surrey, TW9 4DU. Infringement of the above

condition may result in legal action.

Landmark Information Group

© And database right "Crown copyright and Landmark Information Group Ltd" (all

rights reserved 2007).

Historic Ordnance Survey

Where out of copyright images are reproduced from historic Ordnance Survey

material the appropriate catalogue reference number and date of publication are

indicated.

Case File: SH/195/019, Surveying Authority: Shropshire County Council

41