# SHROPSHIRE COUNCIL LOCAL PLAN 2016-38 POLICIES MAP

# S2 Bishop's Castle Place Plan Area

# Insets for Bishop's Castle Place Plan Area

Bishop's Castle


Bucknell

Chirbury

Clun

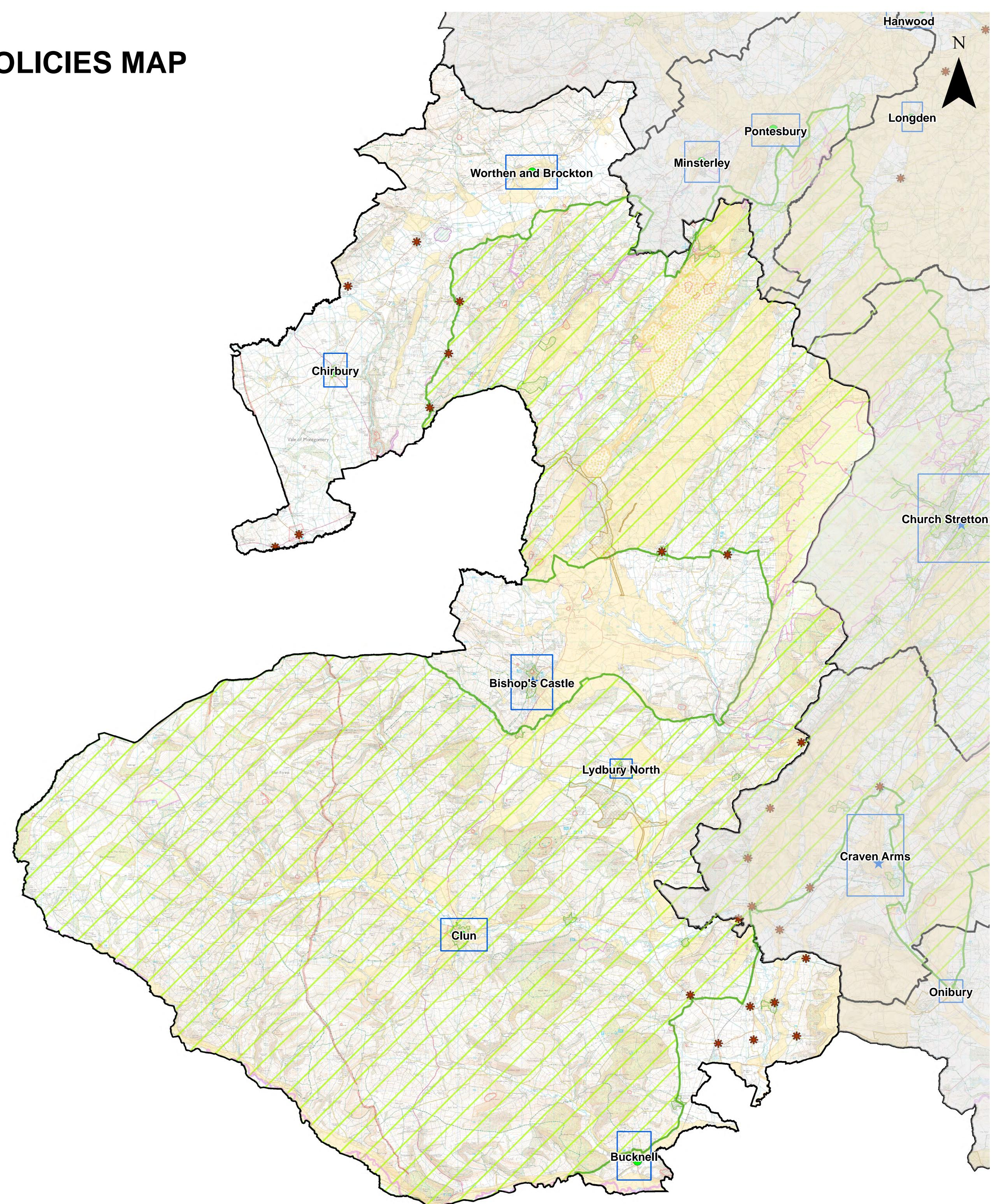
Lydbury North

Worthen and Brockton



#### © Crown copyright 2020 OS 100049049





# **KEY**

## **Local Plan 2016-38**

Strategic Settlements
Strategic Site
Local Plan Housing Allocation
Local Plan Employment Allocation
Local Plan Mixed Allocation
Future Direction of Growth
Protected Employment Land
 Proposed North West Relief Road
 Canal Line
Safeguarded Land
Development Boundary
Town Centres
 Primary Shopping Area
Place Plan Area
Inset
Broad Location for Sports Facility

### **Hierarchy of Settlements**



#### Saved SAMDev



Saved SAMDev Employment Allocation

Saved SAMDev Housing Allocation

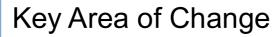
Saved SAMDev Mixed Allocations



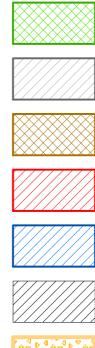
Saved SAMDev Sustainable Urban Extensions



Saved Mineral Sites



## **Other Information**



**Conservation Areas** 

**Registered Battlefields** 

**Registered Parks and Gardens** 

**Scheduled Monuments** 

World Heritage Sites

**Green Belt** 

**Ramsar Sites** 

**Special Areas of Conservation** 

Sites of Special Scientific Interest

Shropshire Hills Area of Outstanding Natural Beauty

