Data Protection: Please note that this information may be open to public examination



App. Ref. No...... Form A1

### WILDLIFE AND COUNTRYSIDE ACT 1981

### APPLICATION FOR DEFINITIVE MAP MODIFICATION ORDER

### DEFINITIVE MAP OF RIGHTS OF WAY FOR SHROPSHIRE

To: The Outdoor Recreation Manager Outdoor Recreation Shropshire Council

Shirehall

Abbey Foregate

Shrewsbury

SY2 6ND

Mark Angela Williams on behalf of the British Hope Society (Name of Applicant) of Seven Sisters House, The Cross (Address of Applicant) Elleanor Stropshir SY12 049

hereby apply for an Order under Section 53 (2) of the Wildlife and Countryside Act 1981 modifying the definitive map and statement for the area by **adding** the following right of way

| Parish OSwestry  |
|--|
| Status: Byway Open to All Traffic/Restricted Byway/Bridleway/Footpath*   |
| * delete as appropriate  |
| From SJ 22222831   |
| ToS.J. 2423307/ (Location of right of way)   |
| as shown on the map accompanying this application.   |
| (A map must be supplied with a scale of at least of 1:25,000)  |
| I/We attach the following documentary evidence including evidence of use statements, in support of this application: |
|  |
|  |
|  |
| Dated 04 - 08 2022   |
| Signed Angelo Williams PRINT   |

Data Protection: Please note that this information may be open to public

# List of Evidence Documents

List of Streets, Shropshire Council Highways

Ordnance Survey one inch, Sheet 137(Outline), 1897, National Library of Scotland

Ordnance Survey one inch, Sheet 137 (Hills), 1897, National Library of Scotland Ordnance Survey one inch, Sheet 117, 1947, National Library of Scotland

Ordnance Survey one inch, Sheet 117, 1960, National Library of Scotland

Ordnance Survey one inch, Sheet 117, 1967, National Library of Scotland

Ordnance Survey 25 inch, Shropshire XV111.3, Surveyed 1874 Published 1893, National Library of Ordnance Survey 25 inch, Shropshire X1.15 &16, 1875, National Library of Scotland

Library of Scotland Ordnance Survey 25 inch, Denbighshire XL11.15, Surveyed 1874 to 1875 Published 1889, National

Bartholomew Half Inch, Sheet 23 North Shropshire, 1941, National Library of Scotland Bartholomew Half Inch, Sheet 12 Cheshire, 1902, National Library of Scotland Ordnance Survey 25 inch, Shropshire X1 15&16, 1901, National Library of Scotland

Finance Act Map, IR132/4/85, 1910, Evidence Library Finance Act Map, IR132/4/167, 1910, Evidence Library

Interactive Map, Shropshire Great Outdoors

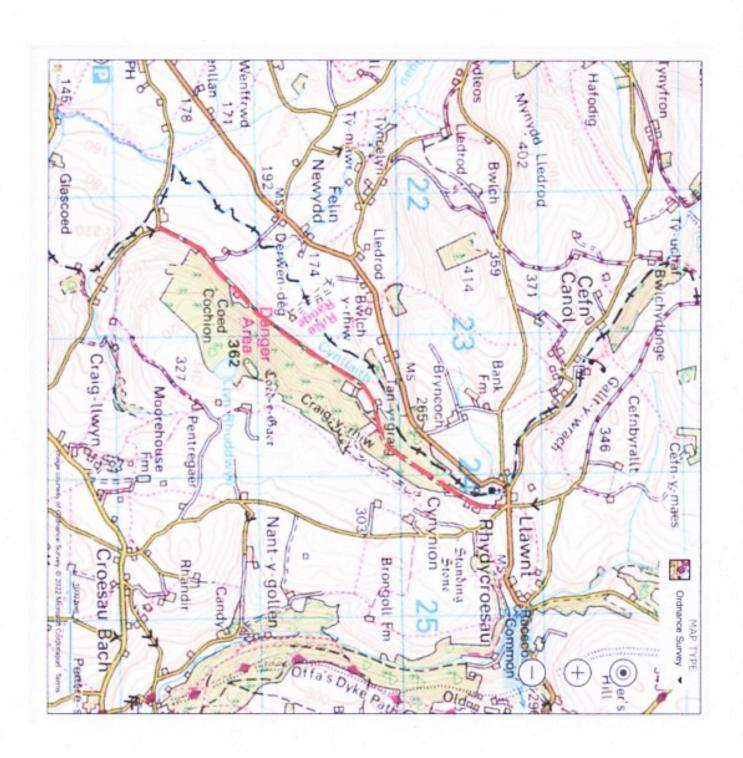
Shropshire Great Outdoors Interactive Map Tithe Map of Pentregaer Township, IR 30 29 199, 1838, Lost Ways CD National Archives Kew Tithe Map of Cyncynion Township, Ir 30 29 199, 1838, Lost Ways CD National Archives Kew

Enclosure in the Manor of Duparts, QE/1/2/20, 1808, Shrewsbury Archives Description of Public Carriage Road AAAA and DDDs Tithe Apportionment Pentregaer, IR 30 29 199, 1838, Shrewsbury Archives Microfiche

Handover Map, 1929, CD Lost Ways

List of Streets, Shropshire Council Highways

Vyrnwy Aqueduct, DP539, 1880, Shrewsbury Archives Liverpool Corporation Water Works, DP660, 1919, Shrewsbury Archives



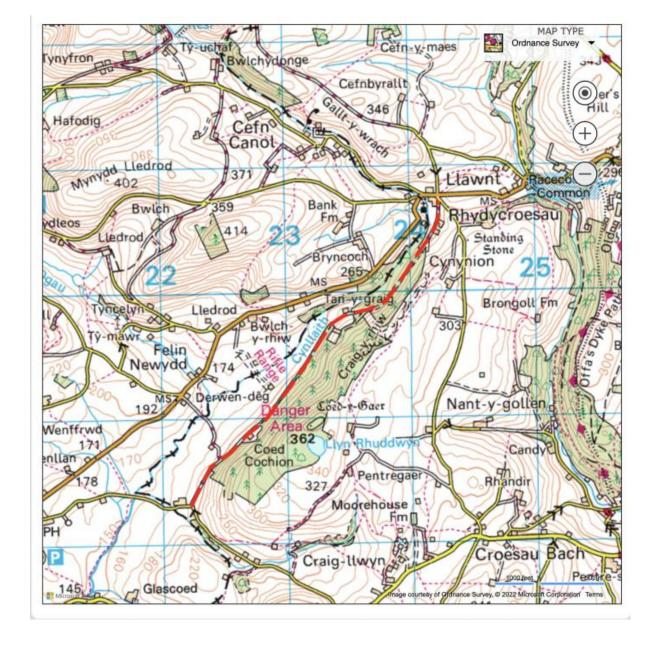
Our Path Reference: SHR-0161

Parish: Oswestry Grid Reference: SJ233296

# **Application Details**

Map of Path:

Route applied for is shown in RED DASHES



### **Description of Path:**

Path starts at sharp bend in public road near Tan-y-coed SJ22222831 and ends at minor public road just south of Rhydycroesau SJ24233071

From the Rhydycroesau end the unclassified road is metalled until it reaches Tan-y-graig. From here the claimed route runs between mature hedge lines and soon follows the outer edge of woodland which is growing on a steep incline. The way is easier to follow where over hanging branches shade the route so preventing excessive vegetative growth. Fencing on the inside of the woodland edge has greatly reduced the useable width. A wicket gate at the beginning of the Ministry of Defence property has recently been railed across. However there is no accompanying fencline to prevent access. On reaching the property of Coed Cottage newly erected barbed gates stop further progress. These have recently been erected at either end of Coed Cottage property. After this obstruction the claimed route continues as a metalled unclassified road which joins the county road near Llansilin.

| Current Recorded Status:  |
|---|
| Path is not recorded on the Definitive Map  |
| Path is not recorded on the List of Streets.  |
| Part of the path is recorded on the List of Streets.  |
|   |
| Status being applied for: Bridleway   |
| Notes:  |
| Path is thought to be obstructed.   |
|   |
|   |
|   |
| Our Path Reference: SHR-0161 Grid Reference: SJ233296 Path starts at sharp bend in public road near Tan-y-coed SJ22222831 and ends at minor public road just south of Rhydycroesau SJ24233071 |
|   |

# **Documentary Evidence**

# **Evidence from Maps:**

Unrecorded route in the early maps is shown as an unmetalled road,unfenced in places. The latest map shows the unfenced sections as a path or track.

### Ordnance Survey Maps - 25 inch England and Wales

Gives areas for parts of the unrecorded route.

### Bartholomew's Half Inch to the Mile Maps of England and Wales

Depicted as an inferior road,not recommended to cyclists in 1902. In 1941 it is recorded as other roads rather than a footpath or bridlepath. This map was produced for sale to the travelling and cycling public, and the roads were revised by the Cyclists' Touring Club. The application route was shown as an inferior road rather than a footpath or bridleway. Cyclists in 1903 had no right to use bridleways. Bicycles were classed as carriages by s.85 Local Government Act 1888. A little weight should be given to this document as evidence of vehicular status.

## **Primary Evidence:**

### Inland Revenue Valuation Records - Finance (1908-10) Act 1910

Both the north and south sections are excluded from valuation.

### **Tithe Records**

The Tithe Map for this area was drawn up in 1838, thirty years after it had been Inclosed. The route is represented in the same manner as other roads which are recognised as public roads today. A nearby road marked as 89b is a restricted byway today. The route is clearly defined passing two properties which both have small entrances to the route. The claimed route is separate from the properties and is not depicted as belonging to them.

### **Inclosure Records**

Inclosure Award 1808. In the Township of Pentregaer Public Carriage Road A runs through the modern plantation from Tan-y-graig SW to Tan-y-coed y-gaer (now Coed Cottage), linking two existing ORPAs. Carriage road A is shown enclosed by two solid lines passing and separated from both properties ORPA from Rhydycroesau SW through plantation, is shown here as Public Carriage Road D.

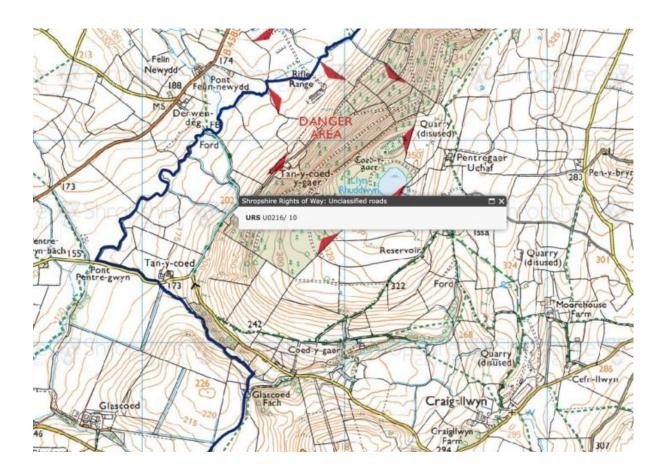
### **Handover Maps 1929 Act**

The Local Government Act caused county councils to take over highway responsibilities from the rural district councils on 1st April 1930. Information was supplied by the rural district on maps known as handover maps. The showing of a route on a handover map is good evidence that it existed as a highway maintainable at the public expense. In 1929 the public highway extended further north than the unclassified county road URS U0216/10.

### **List of Streets**

Both the north and south sections are on the list of streets and are recorded as unclassified county roads.

Shows the unclassified county road with its reference number of URS 0216/10

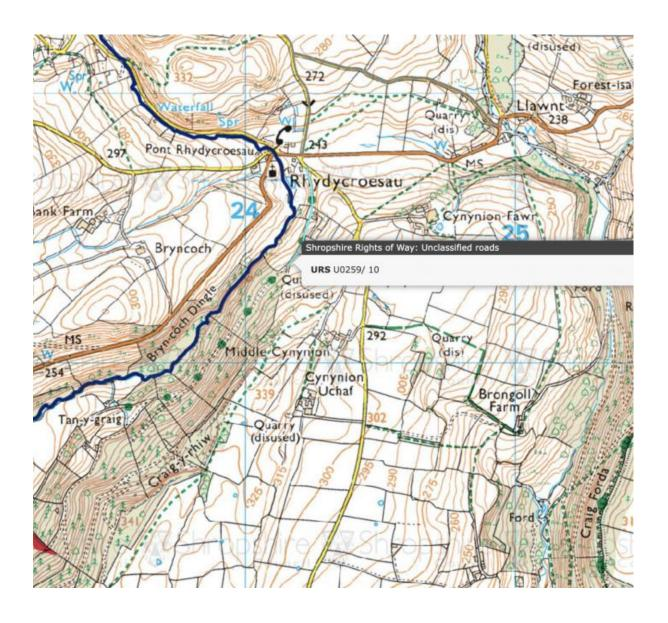


List of Streets

Description of unclassified road, Pentre Gwyn Lane, Llansilin

| OUETO EU  | DATE OF THE PART O |
|-----------|--|
| U0215/25  | TY-NANT LANE TO BRON-Y-NANT LANE   |
| U0215/30  | BRON-Y-NANT LANE TO PENTRE   |
| U0216/ 10 | PENTRE GWYN LANE, LLANSILIN  |
| U0217/ 10 | BRYN LINK ROAD   |
| U0218/ 10 | BRON-Y-NANT LANE, MOELYDD  |
| U0219/ 10 | TY-CANOL LANE TO PRIVATE ROAD, MOELYDD   |
| U0219/ 20 | TY-CANOL LANE TO PRIVATE ROAD, MOELYDD TRACK   |
| U0220/10  | BWLCH LANE, MOELYDD  |
| U0221/ 10 | TY-NANT LANE, SYCHTYN  |
| U0222/ 10 | NANT LANE, NANTMAWR  |

Shows the unclassified county road with its reference number URS U0259/10



### List of Streets

Description of unclassified road, Penydyffryn Lane, Rhydycroesau (Rhydycroesau to the Wood)

| U0256/ 10 | WOODLAND VIEW  | WOODLAND VIEW  |
|-----------|----------------|--|
| U0258/ 20 | BELLAN LANE    | BELLAN LANE  |
| U0259/ 10 |                | PENYDYFRRYN LANE, RHYDYCROESAU ( RHYDYCROESAU TO THE WOOD) |
| U0260/ 10 | LLWYN CRESCENT | LLWYN CRESCENT   |
| U0261/10  | BREIDDEN CLOSE | BREIDDEN CLOSE   |
| U0262/10  | BROOMHALL LANE | BROOMHALL LANE   |
| U0262/ 20 | BROOMHALL LANE | BROOMHALL LANE   |

### Other Evidence:

### Rail and Canal Records

The unrecorded route is shown as a public highway by the Vyrnwy Aquaduct in 1880 and a bridleway by the Liverpool Corporation Water works in 1919. It is recorded as being under the Oswestry District Highway Board in 1880 and the Oswestry District Council in 1919.

### **Further Evidence**

Looking back in 2022 the claimed route is 214 years old. During this time deposition of material has accumulated upon its surface masking its original appearance. Evidence of a retaining wall can been seen in places on the left hand side when travelling south from Tan-y-graig.

# **Summary and Statement of Reasons:**

When the Townships of Pentregaer and Cyncynion were inclosed in 1808 the claimed route including both sections of unclassified road at either end were made as a 30 foot wide public carriage road. In 1880 the deposited plans for the Vyrnwy Aquaduct showed the pipeline in the vicinity and crossing the claimed route. This was then referred to as a public highway owned by the Oswestry Highway Board. In 1919 the Liverpool Corporation Water Works (DP 660) referred to the claimed route as a bridle road owned by the Oswestry Rural Parish Council.

### **List of Evidence Documents**

# **APPENDIX I - Documents and Photos**

Beginning of route as an unclassified county road near Rhydycroesau. It measures 15 feet 5 inches between fence lines.





Clearing in woodland used to park cars. Route continues as a metalled road.



Turn off on left, route continues downhill.



Turning for Tanygraig Ucha. Route continues past.



Route passes Tanygraig on the right. Route here measures 24 feet between hedge centres.



Metalled road ends at gate entrance. Route continues through gateway. Inside gateway route measures 16 feet.



Way continues between mature hedges.



The way through here measures 21 feet.



Fence line has been placed inside the hedge. This has reduced the route's width.



Fence on the inside of the old hedge.



Wicket gate previously open for users, recently railed across.



Newly erected locked gate preventing access past Tan-y-coed y -gaer (Coed Cottage).



Entrance to Coed Cottage from the Llansilin end.



Unclassified county road leading from Coed Cottage towards its junction with the minor county road leading to Llansilin.

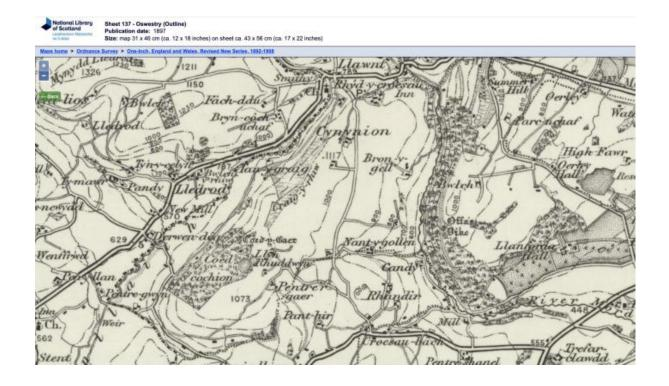


Junction of the unclassified county road (on the left) with the Llansilin to Oswestry road.

### OS One Inch Ordnance Survey Maps - One-inch England and Wales

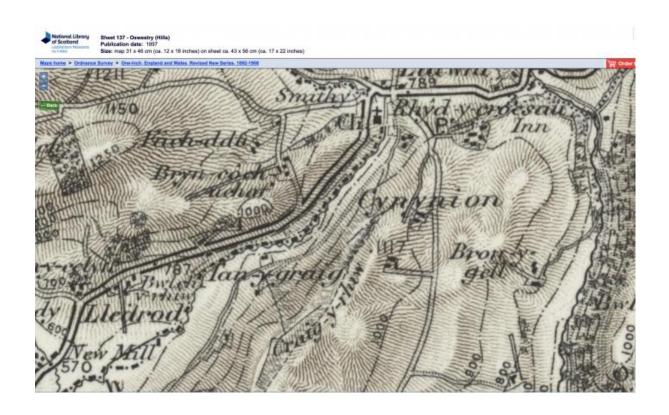
Ordnance Survey one inch, Sheet 137(Outline), 1897

Unrecorded route is shown as an unmetalled road, unfenced in places.

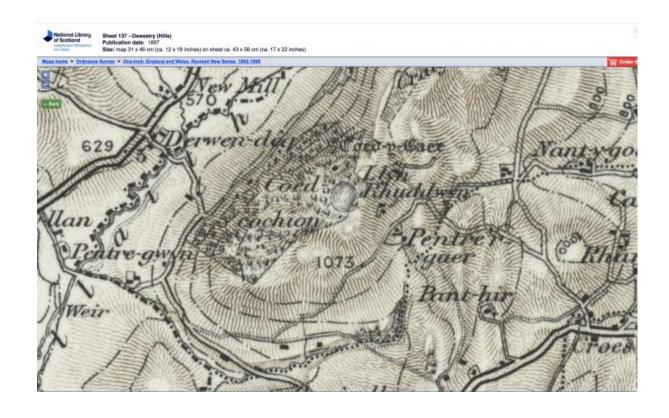


Ordnance Survey one inch, Sheet 137 (Hills), 1897


Northern end of unrecorded route



# Ordnance Survey one inch, Sheet 137 (Hills), 1897 Southern end of unrecorded route

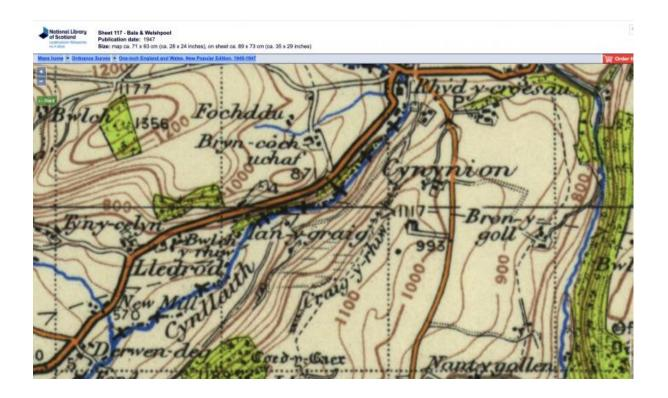


### Ordnance Survey one inch, Sheet 137(Outline), 1897

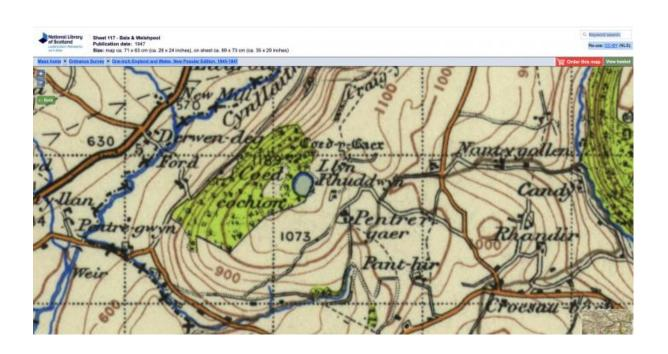


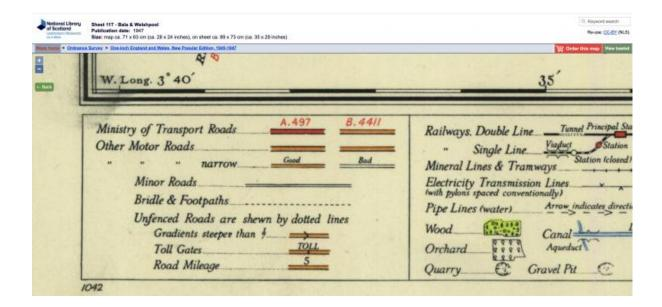
### Ordnance Survey one inch, Sheet 117, 1947

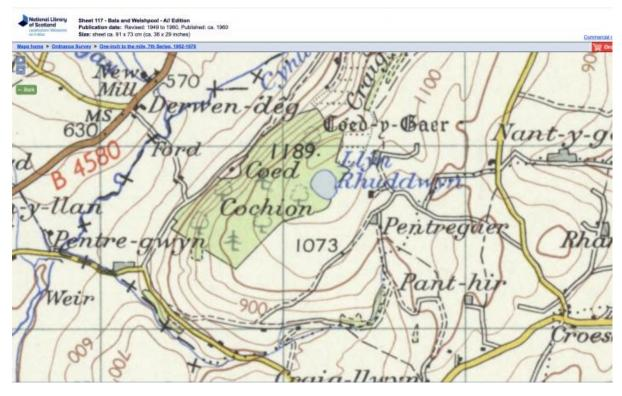
### Northern section of unrecorded route



Ordnance Survey one inch, Sheet 117, 1947 Southern section

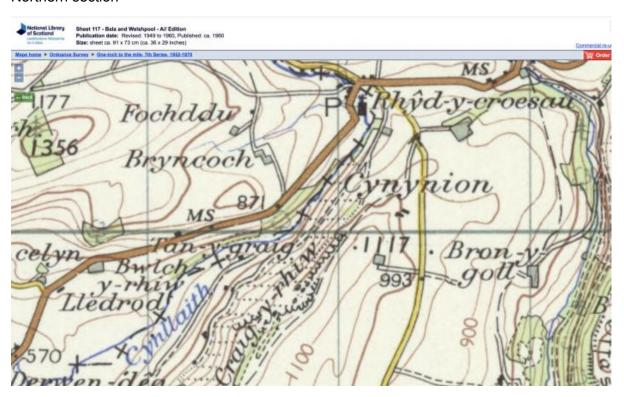







Ordnance Survey one inch, Sheet 117, 1960 Southern section

# Ordnance Survey one inch, Sheet 117, 1960 Northern section

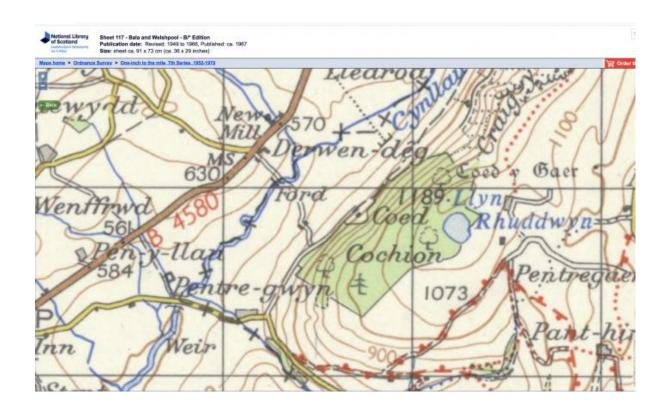


### Ordnance Survey one inch, Sheet 117, 1960

Key. Unrecorded route is presented as under 14 feet of metalling, untarred

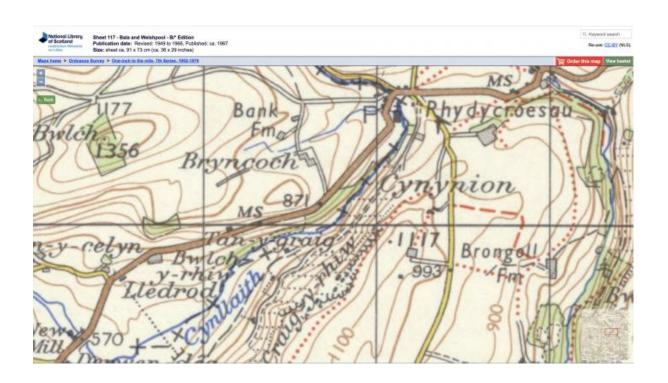


# Ordnance Survey one inch, Sheet 117, 1967 Southern section




Ordnance Survey one inch, Sheet 117, 1967

Northern section



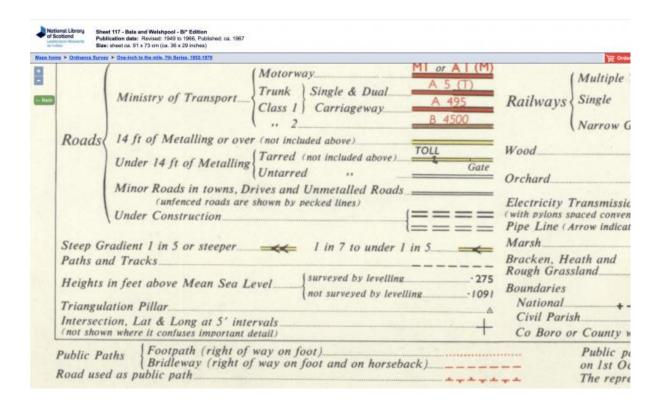
### Ordnance Survey one inch, Sheet 117, 1967

Key. Much of the unfenced sections are presented as path and track.



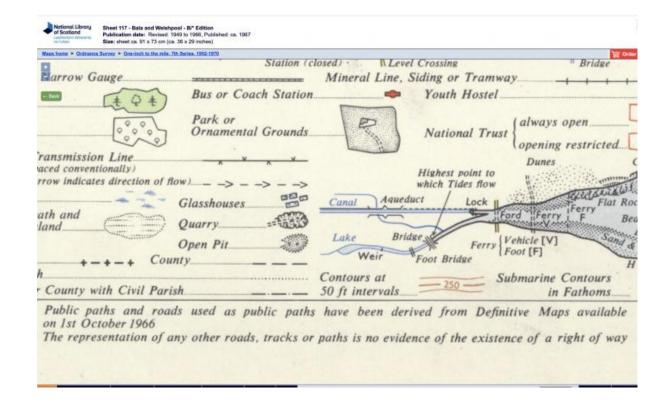
Ordnance Survey one inch, Sheet 117, 1967

Key enlarged



### Ordnance Survey one inch, Sheet 117, 1967

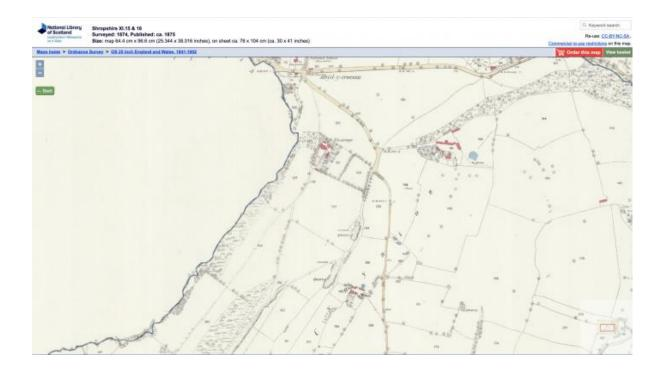
### Key enlarged



### Ordnance Survey Maps - 25 inch England and Wales

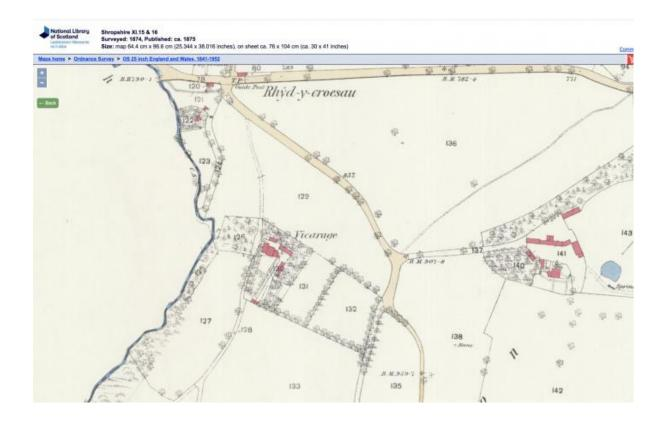
Ordnance Survey 25 inch, Shropshire X1.15 &16, 1875

Shows unrecorded route in the northern section.

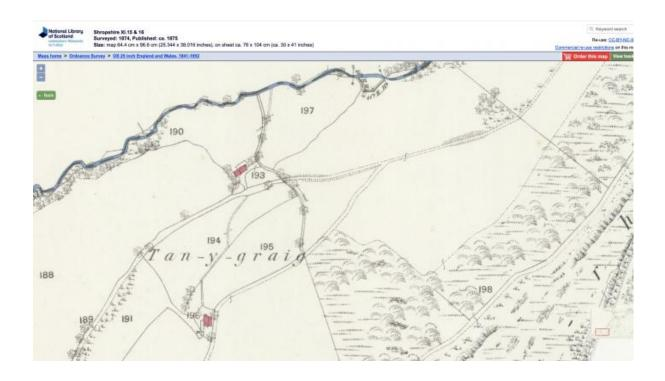


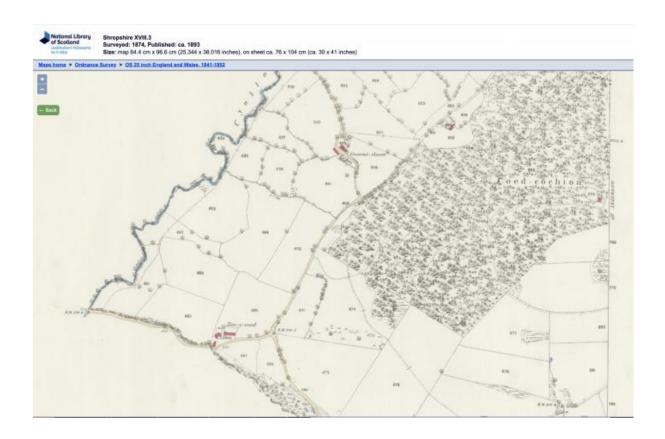
Ordnance Survey 25 inch, Shropshire X1.15 &16, 1875

Close up. Unrecorded route is numbered 128

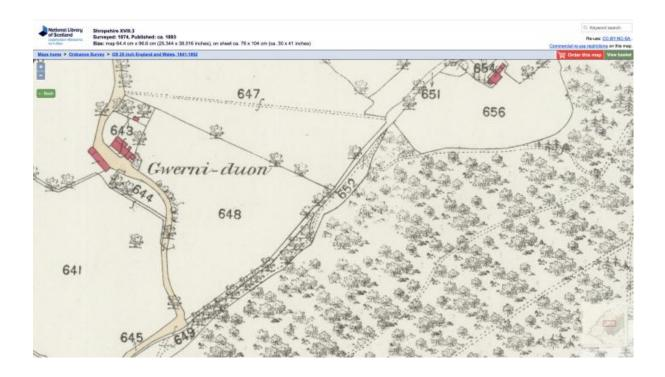


# Ordnance Survey 25 inch, Shropshire X1.15 &16, 1875 Close up of Tan-y-graig route below is numbered 189

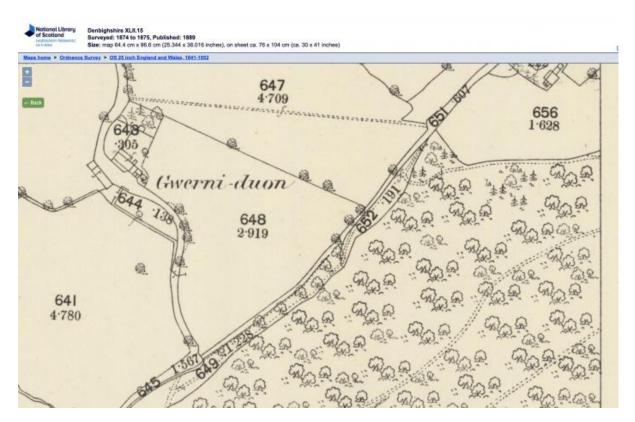




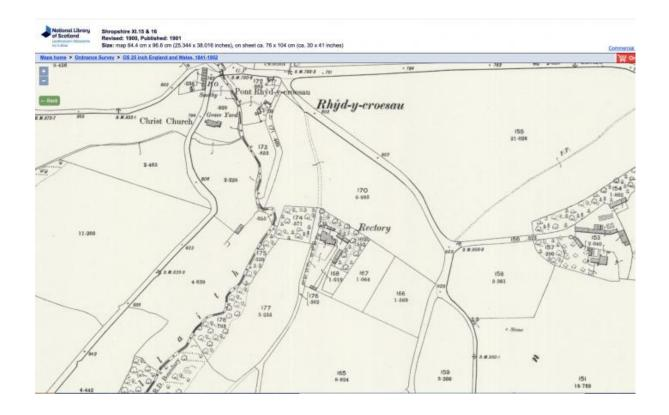
Ordnance Survey 25 inch, Shropshire XV111.3, Surveyed 1874 Published 1893
Enlarged view. Today's unclassified county road is numbered 645, the claimed route is 651



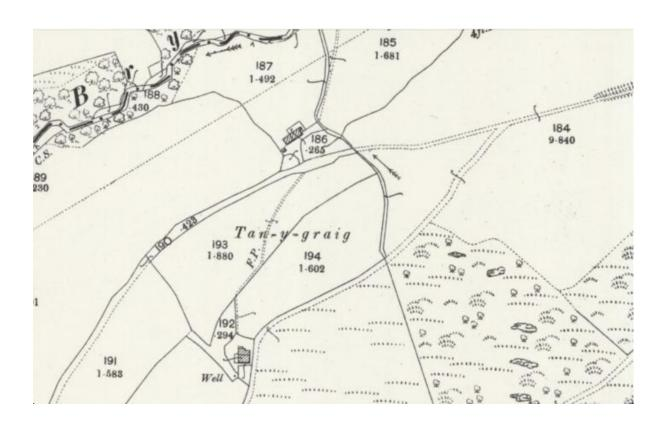
Ordnance Survey 25 inch, Denbighshire XL11.15, Surveyed 1874 to 1875 Published 1889 Gives areas for numbers 645 and 651



Ordnance Survey 25 inch, Shropshire X1 15&16, 1901
Gives the area for number 176 being 0.362acres



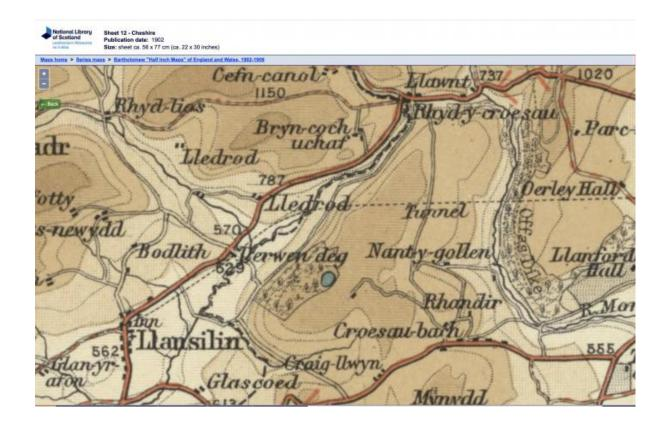
Ordnance Survey 25 inch, ShropshireX1 15&16, 1901 Close up of Tan-y-graig !90 has an area of 0.423 acres



# Bartholomew's Half Inch to the Mile Maps of England and Wales


Bartholomew Half Inch, Sheet 12 Cheshire, 1902

Route is shown as inferior, not to be recommended to cyclists



Bartholomew Half Inch, Sheet 12 Cheshire, 1902

Key



#### Claimed route is shown as other roads



Bartholomew Half Inch, Sheet 23 North Shropshire, 1941

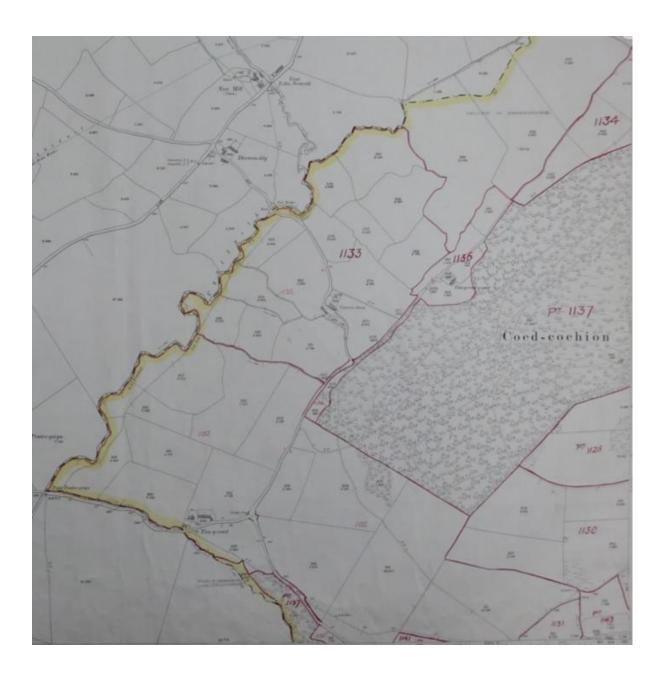
Key

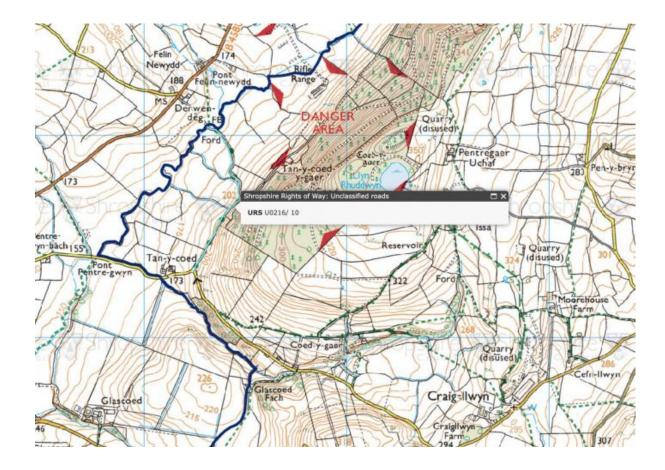


# Inland Revenue Valuation Records - Finance (1908-10) Act 1910

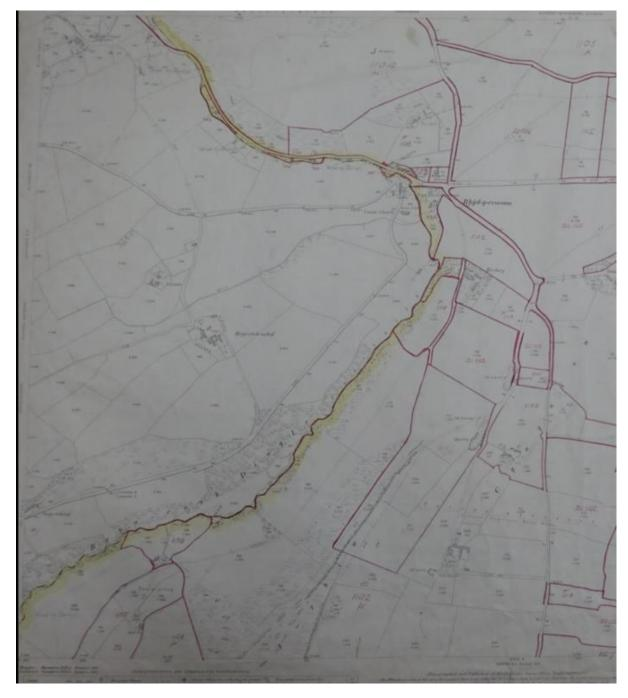
Finance Act Map, IR132/4/167, 1910

Southern part of route is excluded from valuation. This section is recognised today as URS U00216/10. Tan-coed-y-gaer is in hereditament 1136.



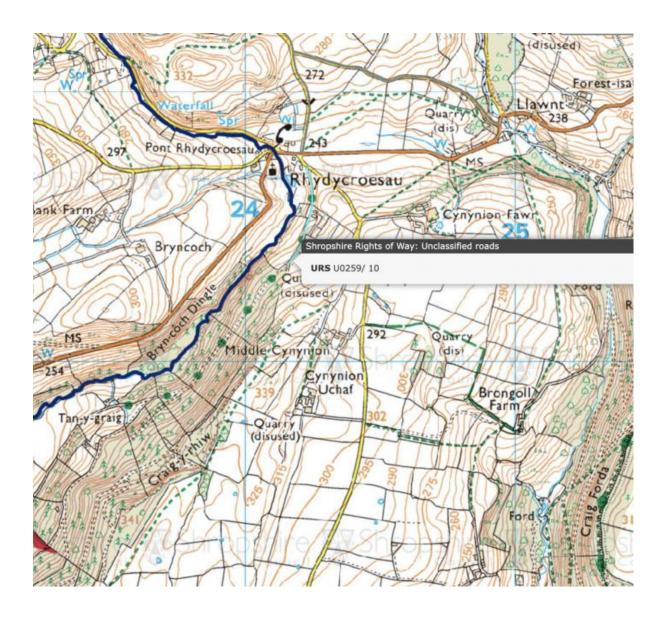


Shows the unclassified road.




Finance Act Map, IR132/4/85, 1910

The unclassified county road near Rhydycroesau



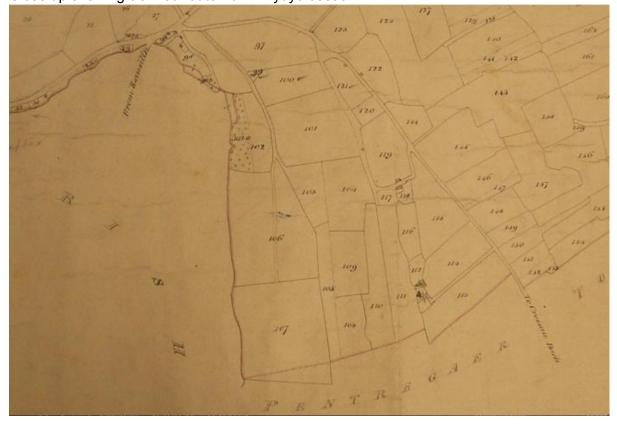
## **Tithe Records**

Tithe Map of Cyncynion Township, Ir 30 29 199, 1838




Tithe Map of Cyncynion Township, IR 30 29 199, 1838

Close up showing claimed route from Rhydycroseau



Shows route leading from Cyncynion in Pentregaer Township



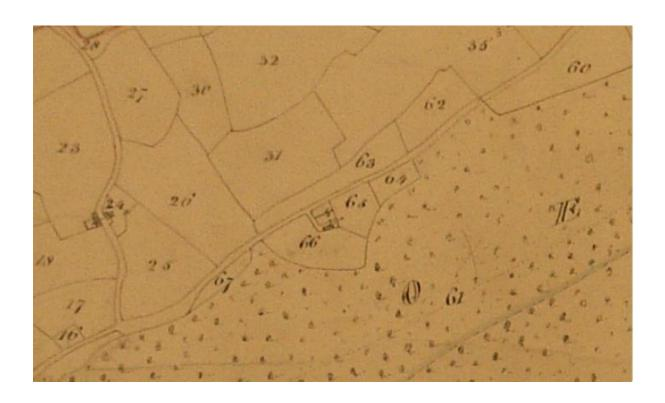


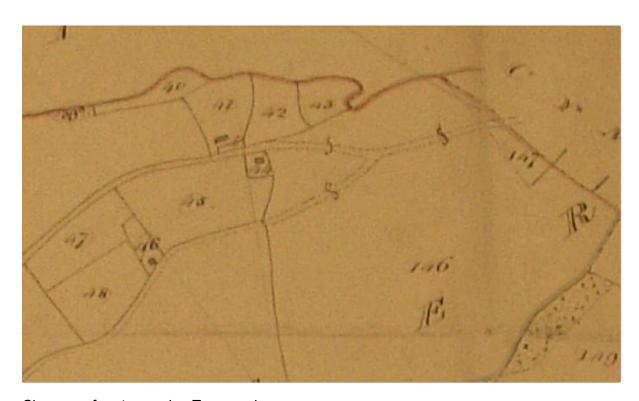
Tithe Map of Pentregaer Township, IR 30 29 199, 1838

Route passing Tan-coed-y-gaer



Close up of route passing Tan-coed-y-gaer.

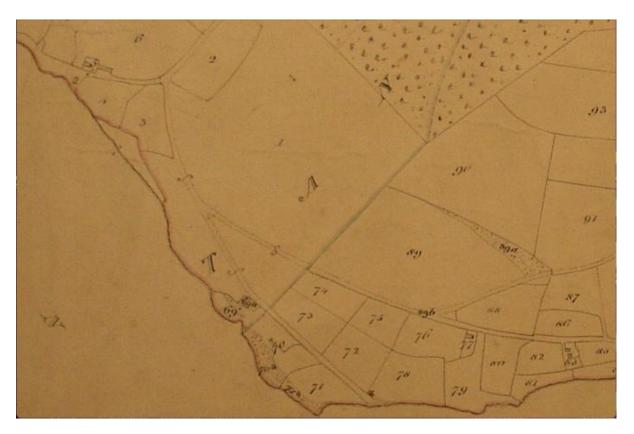




Close up of route passing Tan-y-graig

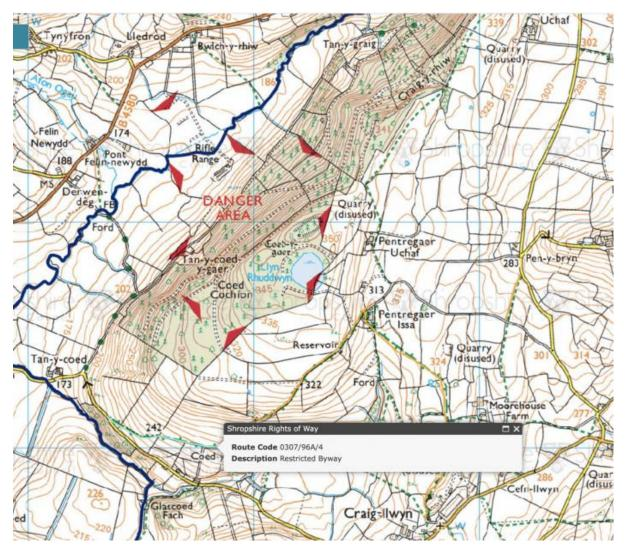
Tithe Map of Pentregaer Township, IR 30 29 199, 1838

Route Marked as 89b. It is shown in exactly the same manner as the claimed unrecorded route.




Shropshire Great Outdoors Interactive Map

Route marked as 89b is recognised today as a restricted byway.



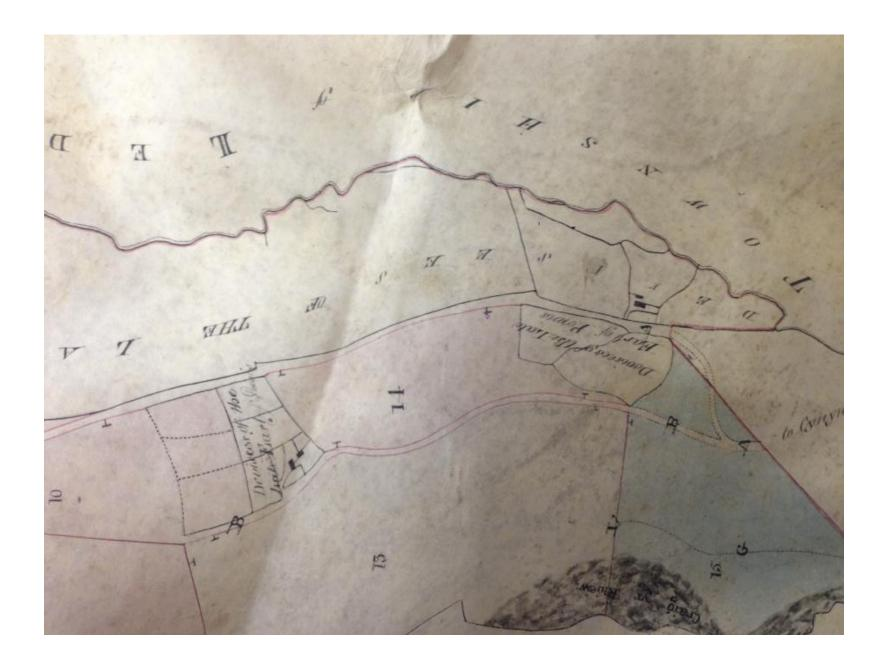
Shropshire Great Outdoors Interactive Map. Route marked as 89b is recognised today as a restricted byway.




Tithe Apportionment Pentregaer, IR 30 29 199, 1838. 89b is described as a public road.

# Inclosure Records

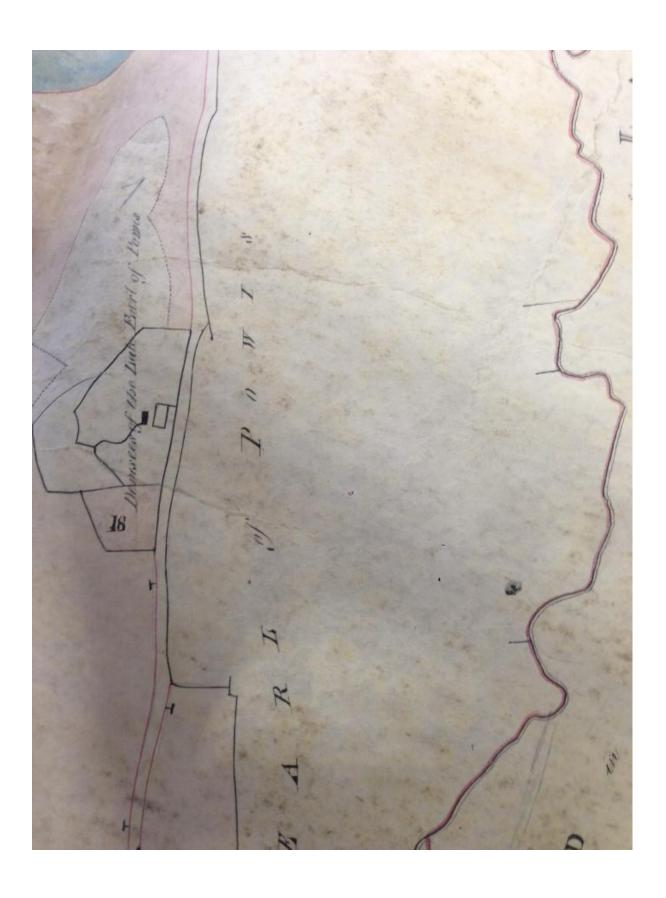
Enclosure in the Manor of Duparts, QE/1/2/20, 1808 Public Carriage Road A is the claimed route.




# Continuation of Route A.





# Route A




# Public Carriage Road A



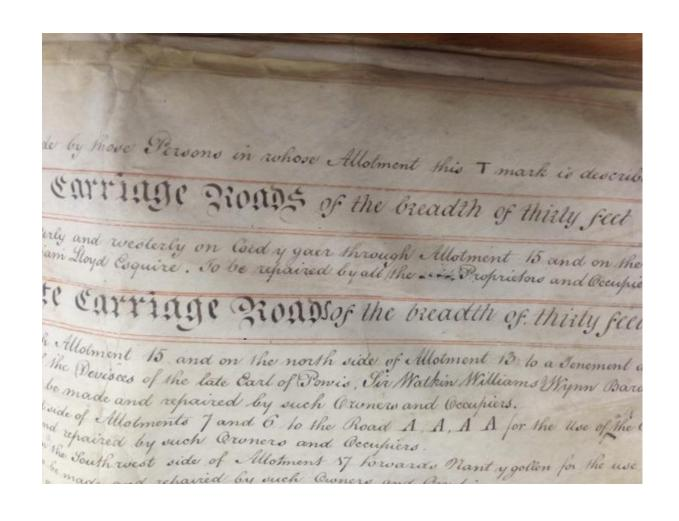


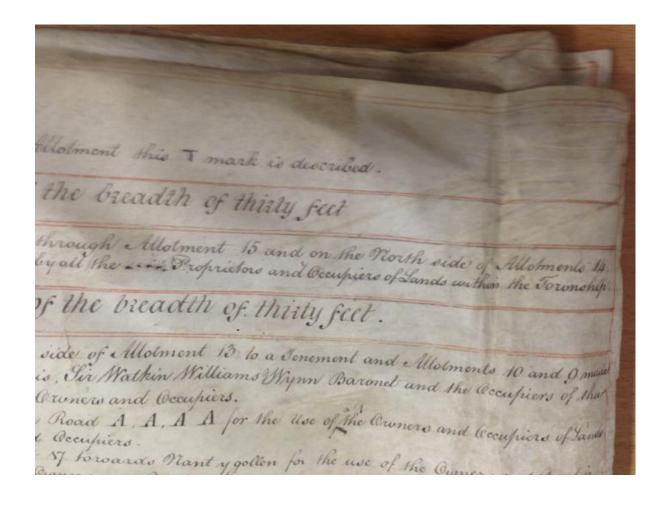


Enclosure in the Manor of Duparts, QE/1/2/20, 1808
Description for Public Carriage Road A



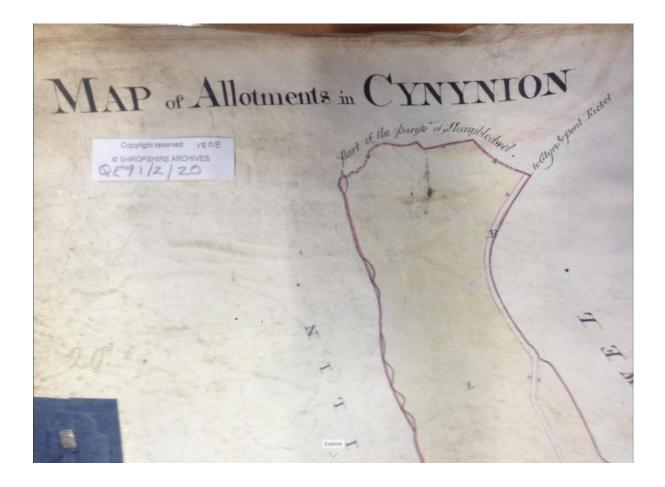
Description for Public Carriage Road A





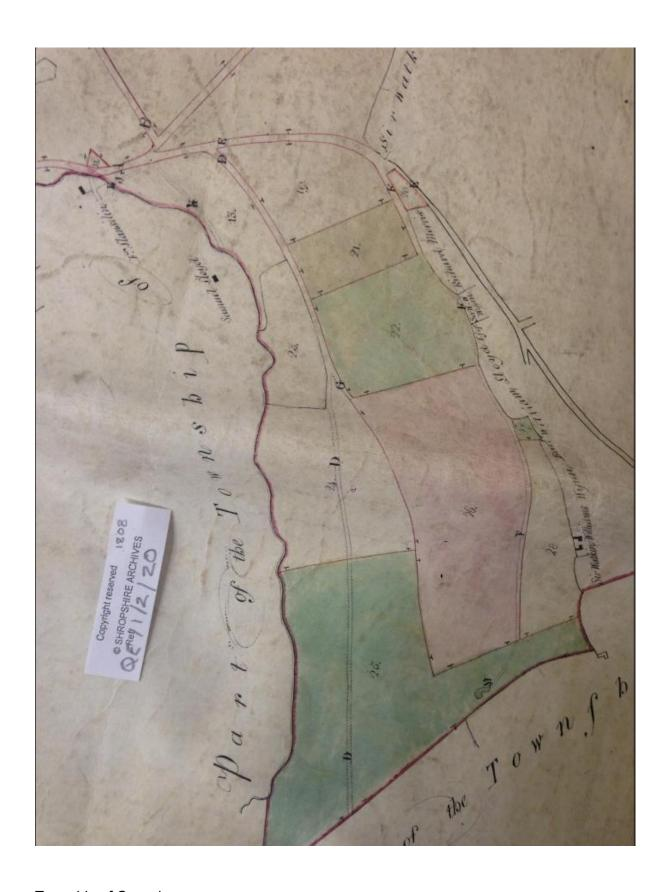
Inclosure in the Manor of Duparts, QE/1/2/20, 1808

Township of Cynynion



Inclosure in the Manor of Duparts, QE/1/2/20, 1808
Township of Cynynion

Public Carriage Road D continues as Public Carriage Road A in the Township of Pentregaer



Township of Cynynion.

| A.A.                                      | From Hansilline Southeasterly over Cynymon Ci  |
|---|--|
| AT INC.                                   | Public Car   |
| в.в.                                      | From the Road A. A. Northicasterly and No  |
| c.c.                                      | From the Road A. A Northwardly on the Wes  |
| D.D.D.                                    | From the Road A A Southers   |
| Copyright reserved 12 OSHROPSHIRE ARCHIVE |  |
| E.E.                                      | From the Road D. D. D. Southerly and Southwesterly in the Road E. E. on the formade and reprint the Weller |
| F.F.F                                     | From the Road E. E.  |
| G.  | From the Road D. D. D. Western Stone Walken  |
| H.H                                       | . From the Road & . The cont 16 can by and   |

| Public Carriage Roads co   |
|--|
| Public Carriage Road of the breadth of Forty test.   |
| Public Carriage Roads of the breadth of Thirty that Northeasterly and Northerly on Cynymion towards Glyn and Sont Richel Sownships   |
| Northingsterly and Southers of the breadth of Thirty that.   |
| Townships  |
| A Northwardly on the west side of Cynynion Common toward & Llanarmon, to   |
|  |
| A Southerly and "Westwardly on Cynynion Common towards Pentre Gaer Tobe repair   |
| Copyright reserved 1808  |
| D. D. D. Justine Carriage Roads of the view and fands belonger to See See on the Stands belonger to the see of the Carriage Respondence and fands belonger to the see of the Carriage and fands belonger to the see of the Carriage and fands belonger to the see of the Carriage and fands belonger to the see of the Carriage and the C |
| d. Morion to the many and Southeresterly to Several Farms Meloward Control Colonary  |
| More to the many and South westerly to Several Tarms Mejouages and Jando belongs of the Se Hefouages and funds belongs and the Occupios of the Hefouages and funds belongs and fundaments the Destroy allotiments 22 and 26 to the We made to the We made to the We made to the We made to the way to the weather to the we made to the way to the way to the way to the weather the the way to t |
| and B. D and and for the Walker Williams Wym Bur and 26 to the We  |
| was and fonds in a repaired by them and the Occupiers of these. He for ages and Lan pour that was and forthe of allowers to 14 521 through allowers 22 and 26 to the Wo and B. D. D. W. Marken to the Welliams Wym Bur and Williams Doyl los to she was the state of the Market and Williams I bould to the said with the forther to allow the Occupiers of their Mejoury with in the logical to the said with the land of the Mejoury with the said to the land of the Mejoury with the said to the land of the land of the Mejoury with the land of the land of the Mejoury with the land of the land of the land of the land of the Mejoury with the land of th |

| worky.   |
|--|
| I we could the of Sortie trat  |
| vivoley.   |
|  |
|  |
| OS SEE 1 10 CM   |
| Common towards Slangerow to be which I the   |
| re toward . De   |
| South glyn and Sont oxicket love whound be the   |
| and the control of th |
|  |
| Common toward do Slanarmon, to be repaired by the Variant Cross  |
| The Contract by the Contract Charles   |
|  |
|  |
| ne towards Pentre Gaer To be repaired by the Owners Temping fands in   |
|  |
| Copyright reserved   |
| College of the frame of the State of the Sta |
| QERey 1/2/20   |
| ollus of me driver 30 Veet.  |
| Occupions of HO W  |
| Occur Juages and Jands belonging took Wathen williams was  |
| ugh allotments 22 and 2h t il 33 5   |
| allotiment and   |
| Wyund But 2 and 26 to the Watering place M in allower Lit and  |
| ingh allotments 22 and 26 to the Watering place M in Willotment 25 and ens of their Mets william Houd to the Watering  |
| in their ment william Hoyd log! to be made and upand by the West Log to be made and upand by the West was  |
| El cornera de la como constitución de la constituci |

Public Carriage Road D

NB The fences to be made by those persons in whose allotment this T mark is described.

#### In Pentregaer.

Public Carriage Road Breadth of Thirty Feet.

#### AAAA

From <u>Cynynion</u> westwardly, northwestwardly on Coed y gear through allotment 15 and on the north side of allotments 14,10,9 and 6 to a farm belonging to William Lloyd Esquire. To be repaired by all the proprietors and occupiers of lands within the township.

## In Cynynion


Public Carriage Road breadth of Thirty Feet.

#### DDD

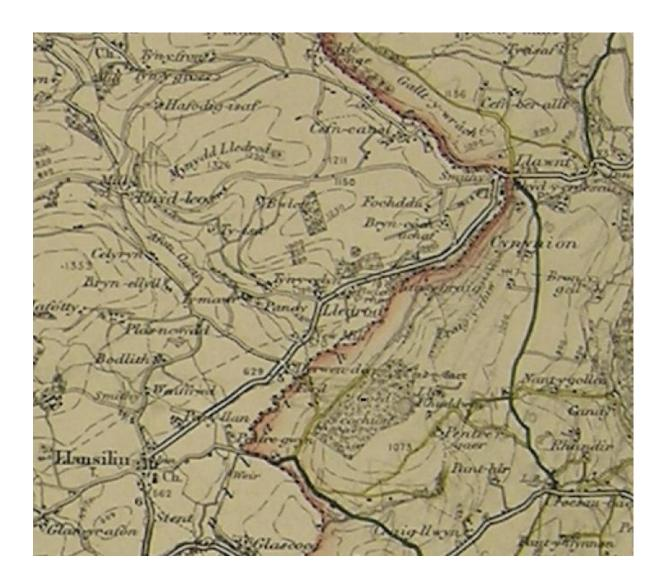
From the road AA southwardly and westwardly on <u>Cynynion</u> Common towards Pentre Gate. To be repaired by the owners, occupiers of lands within this township.

Description of Public Carriage Road AAAA and DDDs

# **Handover Maps 1929 Act**

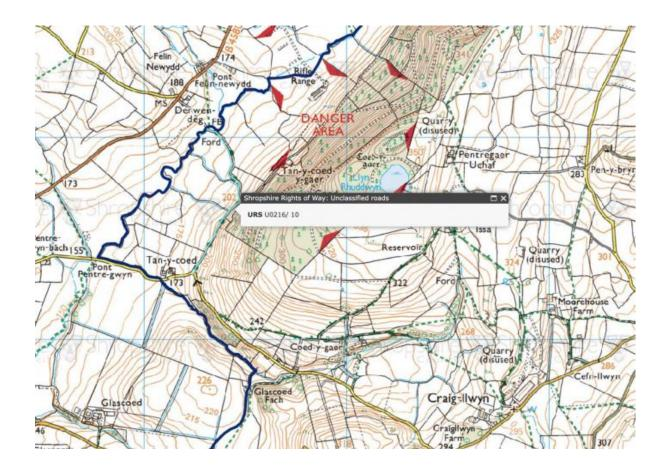


An unscheduled route is shown in yellow extending beyond Tan-y-coed-y-gaer.



# **List of Streets**

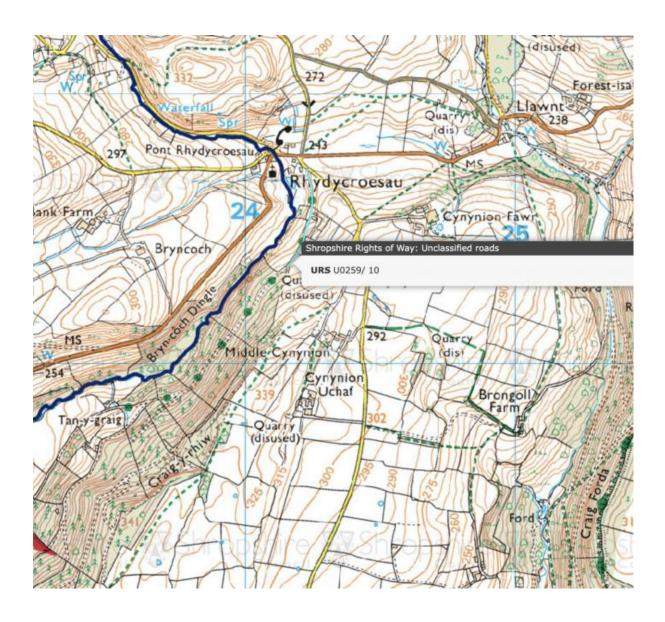
Shows the unclassified county road with its reference number of URS 0216/10



# List of Streets

Description of unclassified road, Pentre Gwyn Lane, Llansilin

| 00210/20  | DATE OF THE OFFICE OF THE OFFI |
|-----------|--|
| U0215/25  | TY-NANT LANE TO BRON-Y-NANT LANE   |
| U0215/30  | BRON-Y-NANT LANE TO PENTRE   |
| U0216/ 10 | PENTRE GWYN LANE, LLANSILIN  |
| U0217/ 10 | BRYN LINK ROAD   |
| U0218/ 10 | BRON-Y-NANT LANE, MOELYDD  |
| U0219/ 10 | TY-CANOL LANE TO PRIVATE ROAD, MOELYDD   |
| U0219/ 20 | TY-CANOL LANE TO PRIVATE ROAD, MOELYDD TRACK   |
| U0220/ 10 | BWLCH LANE, MOELYDD  |
| U0221/ 10 | TY-NANT LANE, SYCHTYN  |
| U0222/ 10 | NANT LANE, NANTMAWR  |
| heleseva  | Han allen volume   |




# List of Streets

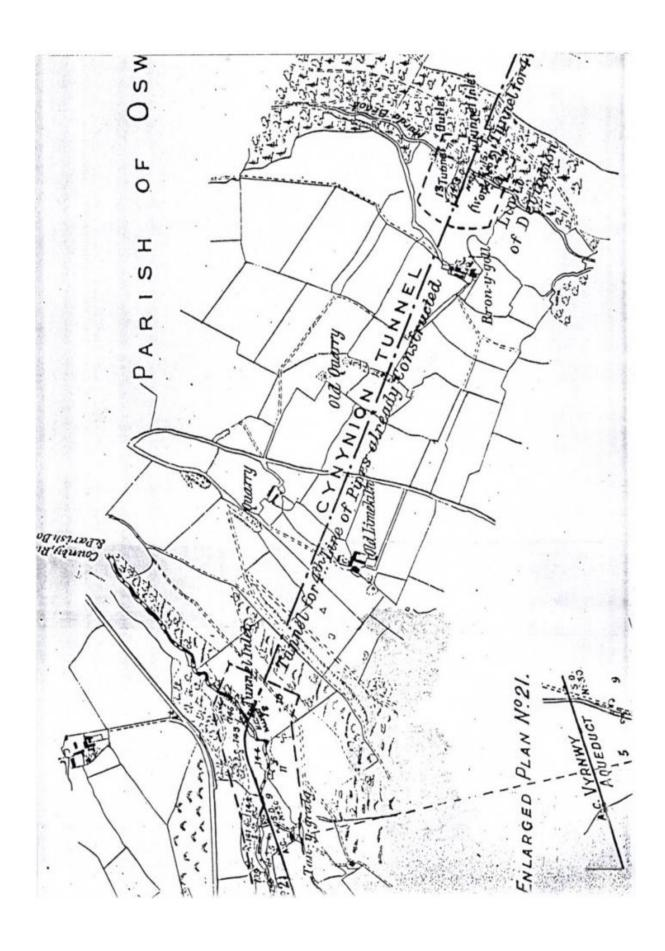
Description of unclassified road, Penydyffryn Lane, Rhydycroesau (Rhydycroesau to the Wood)

| U0256/10  | WOODLAND VIEW  | WOODLAND VIEW   |
|-----------|----------------|---|
| U0258/ 20 | BELLAN LANE    | BELLAN LANE   |
| U0259/ 10 |                | PENYDYFRYN LANE, RHYDYCROESAU ( RHYDYCROESAU TO THE WOOD) |
| U0260/ 10 | LLWYN CRESCENT | LLWYN CRESCENT  |
| U0261/10  | BREIDDEN CLOSE | BREIDDEN CLOSE  |
| U0262/10  | BROOMHALL LANE | BROOMHALL LANE  |
| U0262/ 20 | BROOMHALL LANE | BROOMHALL LANE  |

# **Rail and Canal Records**

Liverpool Corporation Water Works, DP660, 1919





# LIVERPOOL CORPORATION WATERWORKS. Work No. 2 Parish of Oswestry Rural, Rural District of Oswestry, County of Salop. Owners or Reputed Owners. Description of Property. Occupiers. River and water pipes Sir Herbert Lloyd Watkin Wil-liams Wynn, Baronet Trustees of Sir Herbert Lloyd Watkin Williams Wynn's Estates, viz.:— Right Honourable George Edward John Mowbray, Earl of Stradbroke Frederick Rowland Williams Wynn Honourable Charles Edward Hill Trevor Corporation of Liverpool Board of Conservators of the Severn Fishery District Sir Herbert Lloyd Watki Sir Herbert Lloyd Watki Sir Herbert Lloyd Trustees of Sir Herbert Lloyd John Davies Watkin Williams Wynn's Es-Sir Herbert Lloyd Watkin Wil-liams Wynn, Baronet Trustees of Sir Herbert Lloyd Watkin Williams Wynn's És-John Davies Field, water pipes and air Corporation of Liver-pool Corporation of Liverpool Sir Herbert Lloyd Watkin Wil-John Davies liams Wynn, Baronet Trustees of Sir Herbert Lloyd Watkin Williams Wynn's Es-Sir Herbert Lloyd Watkin Wil-liams Wynn, Baronet Trustees of Sir Herbert Lloyd Watkin Williams Wynn's És-John Thomas Evans Field, rough land, water Corporation of Liver pipes, air cock, sluice ir outlet and water course Corporation of Liverpool Sir Herbert Lloyd Watkin Wil-liams Wynn, Baronet Trustees of Sir Herbert Lloyd John Thomas Evans House, yard, outbuildings water course and public footpath Watkin Williams Wynn's Es-Oswestry Rural Parish Council Sir Herbert Lloyd Watkin Wil-liams Wynn, Baronet Trustees of Sir Herbert Lloyd John Thomas Evans Land, shed and water Watkin Williams Wynn's Es-Sir Herbert Lloyd Watkin Williams Wynn, Baronet Trustees of Sir Herbert Lloyd Watkin Williams, Wynn's Es-John Thomas Evans tates

## Liverpool Corporation Water Works, DP660, 1919

Book of reference refers to No 6 as House, yard, outbuildings, water course and public footpath at Tan-y-graig. No 10 is a bridle road, water pipes, water course and public footpath. The Oswestry Rural District Council is mentioned in both as owners or reputed owners.

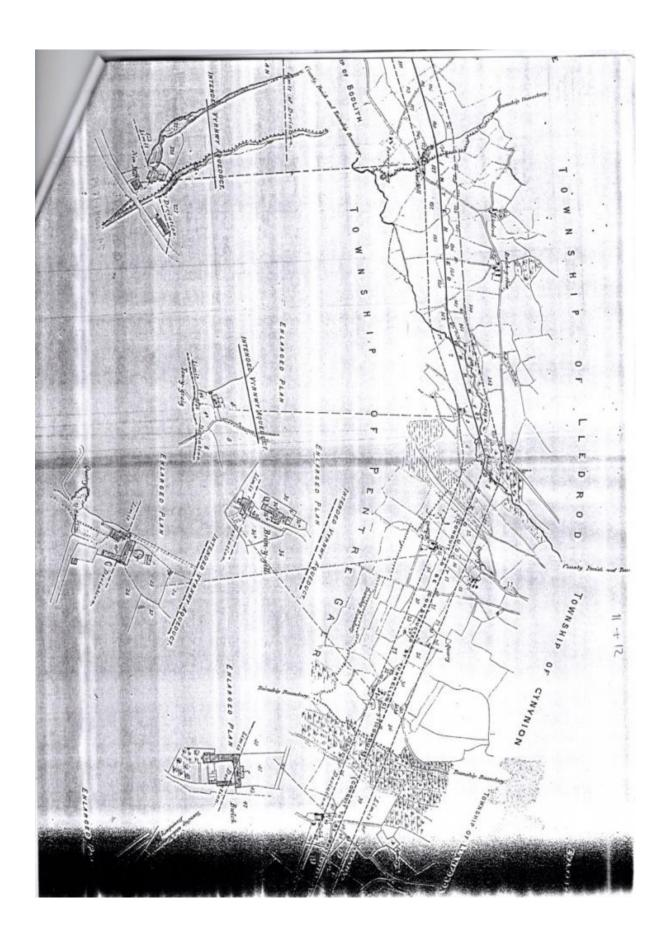
#### TIVERPOOL CORPORATION WATERWORKS.

#### Work No. 2

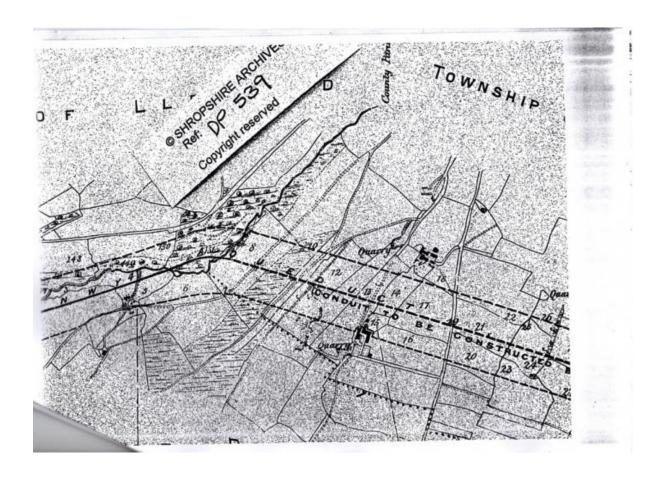
| Description of Property.   | Owners or Reputed<br>Owners.   | Lessees or<br>Reputed Lessees | Occupiers.   |
|--|--|-------------------------------|--|
|  |  |                               |  |
| Bridle road, water pipes,<br>water course and public   | Oswestry Rural Parish Council<br>Corporation of Liverpool  |                               |  |
| footpath   |  |                               |  |
| Rough pasture  | Sir Herbert Lloyd Watkin Wil-<br>liams Wynn, Baronet<br>Trustees of Sir Herbert Lloyd<br>Watkin Williams Wynn's Es-          | 1.                            | Catherine Edwards<br>John Edwards  |
|  | tates  |                               |  |
|  | Sir Herbert Lloyd Watkin Wil-  |                               | Catherine Edwards  |
| Rough pasture, water<br>pipes, tunnel inlet,<br>coverflow outlet, hatch<br>way chamber, spoil bank | liams Wynn, Baronet Trustees of Sir Herbert Lloyd Watkin Williams Wynn's Es- tates   |                               | John Edwards<br>Corporation of Liver-<br>pool  |
| and valves   | Corporation of Liverpool   | 27                            | - 1. 773   |
| K  |  |                               | Elizabeth Jones  |
| Rough pasture, water<br>pipes, syphons, tunnel<br>coutlet and sluice drains                        | Sir Herbert Lloyd Watkin Wil-<br>liams Wynn, Baronet<br>Trustees of Sir Herbert Lloyd<br>Watkin Williams Wynn's Es-<br>tates |                               | David Jones<br>Corporation of Liver-<br>peol   |
|  | Corporation of Liverpool   |                               |  |
| River and water pipes  | Sir Herbert Lloyd Watkin Wil-<br>liams Wynn, Baronet<br>Trustees of Sir Herbert Lloyd<br>Watkin Williams Wynn's Es-          |                               |  |
|  | tates<br>Corporation of Liverpool<br>Board of Conservators of the<br>Severn Fishery District                                 |                               |  |
| Wood, water pipes, tunnel inlet and public foot-   | Sir Herbert Lloyd Watkin Wil-<br>liams Wynn, Baronet<br>Trustees of Sir Herbert Lloyd<br>Watkin Williams Wynn's Es-          |                               | Sir Herbert Lloyd<br>Watkin Williams<br>Wynn, Baronet<br>Corporation of Liver-<br>pool |
|  | Corporation of Liverpool<br>Oswestry Rural Parish Council  |                               |  |
| Land and meter   | Corporation of Liverpool   |                               | Corporation of Liver-<br>pool  |
|  |  |                               | •  |
|  |  |                               |  |

### Township of Pentre Gaer, Parish of Oswestry, County of Salop. Number on Plan. Description of Property. Lessees or Reputed Lessees Owners or Reputed Owners. Occupiers. Brook and pasture land Reverend Canon Williams 1 Robert Foulkes Sir Watkin Williams Wynn, Baronet John Humphreys Reverend Canon Williams Field 14 John Humphreys Reverend Canon Williams Field 2 John Humphreys Reverend Canon Williams 3 Copse Reverend Canon Williams John Evans Field and stream 4 Reverend Canon Williams John Evans House, yard and out-buildings 44 Reverend Canon Williams John Evans Garden 4B John Evans Reverend Canon Williams Field 40 The Oswestry District Highway Public highway 4D Board Reverend Canon Williams The Oswestry District Highway John Evans Field and public footpath 5 Board Sir Watkin Williams Wyun, Baronet Allen Edwards Field 6 Allen Edwards Field (part of, to town-ship boundary) and public highway Sir Watkin Williams Wynn, 7 Baronet The Oswestry District Highway Board

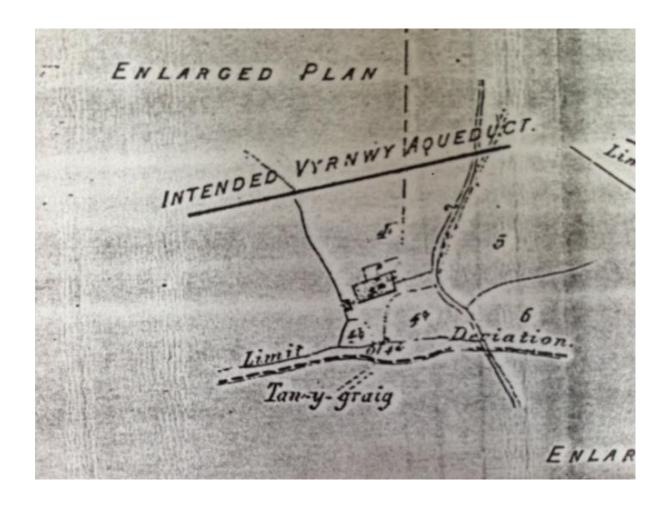
| Number<br>ou Plan. | Description of<br>Property:                                      |  | Township of Cynynion, Parish of Oswestry, County of Salop. 89 |                           |  |  |  |  |  |
|--------------------|--|--|---|---------------------------|--|--|--|--|--|
| 7A                 | (11.5.1)   | Owners<br>or Reputed Owners.   | Lessees or<br>Beputed Lessees.                                | Occupiers.                |  |  |  |  |  |
|                    | Brook and pasture land   | Sir Watkin Williams Wynn,<br>Baronet<br>Reverend Canon Williams                |   |                           |  |  |  |  |  |
| 8                  | Field (part of, to town-<br>ship boundary) and<br>public highway | Sir Watkin Williams Wynn,<br>Baronet<br>The Oswestry District Highway<br>Board |   | Allen Edwards             |  |  |  |  |  |
| 9                  | Copse  | Sir Watkin Williams Wynn,<br>Baronet   | 10  | Allen Edwards             |  |  |  |  |  |
| 10                 | Field  | Sir Watkin Williams Wynn,  | Time I  | Allen Edwards             |  |  |  |  |  |
| 11)                | Field, bridle road, and public footpath                          | The Earl of Powis The Oswestry District Highway Board                          | 5   | Reverend Richard Jones    |  |  |  |  |  |
| 12                 | Field, bridle road and public footpath                           | The Earl of Powis The Oswestry District Highway Board                          | 9 km (1)  | Reverend Richard<br>Jones |  |  |  |  |  |
| 13                 | Field and occupation road  | Sir Watkin Williams Wynn,<br>Baronet   | 1   | Allen Edwards             |  |  |  |  |  |
| 14                 | Field  | Sir Watkin Williams Wynn,<br>Baronet   |   | Allen Edwards             |  |  |  |  |  |
| 15                 | Field, pump, trough, pig-<br>styes, pond and shed                | Sir Watkin Williams Wynn,<br>Baronet   | 531   | Allen Edwards             |  |  |  |  |  |
| 16                 | Field  | Sir Watkin Williams Wynn,<br>Baronet   |   | Allen Edwards             |  |  |  |  |  |
| 7                  | Field  | Sir Watkin Williams Wynn,<br>Baronet   | THE   | Allen Edwards             |  |  |  |  |  |
| 8                  | Field and footpath   | Sir Watkin Williams Wynn,<br>Baronet   |   | David Lloyd               |  |  |  |  |  |
| 9                  | Public highway   | The Oswestry District Highway<br>Board   |   |                           |  |  |  |  |  |
| 20                 | Field  | Sir Watkin Williams Wynn,<br>Baronet   |   | Allen Edwards             |  |  |  |  |  |



Nos 7 and 8 are recorded as (part of township boundary) and public highway, under the ownership of the Oswestry District Highway Board.



5 Field and Public Footpath The Oswestry District Highway Board



Enlarged plan Vyrnwy Aqueduct, DP539, 1880

# Other Evidence

Photograph taken in early spring. Remains of a retaining wall are visible which are hidden from view in the summer.



Retaining wall seen at another point along the claimed route.



Retaining wall seen at another point along the claimed route.



A possible build up of debris can be seen sloping from the retaining stones. It is covered with wild garlic and a couple of hazel saplings.



Close up of retaining wall showing quite a definitive edge. Such detail is hidden from view during the summer months.

## **APPENDIX II Evidence Documents**

### **List of Evidence Documents**

List of Streets, Shropshire Council Highways

Ordnance Survey one inch, Sheet 137(Outline), 1897, National Library of Scotland

Ordnance Survey one inch, Sheet 137 (Hills), 1897, National Library of Scotland

Ordnance Survey one inch, Sheet 117, 1947, National Library of Scotland

Ordnance Survey one inch, Sheet 117, 1960, National Library of Scotland

Ordnance Survey one inch, Sheet 117, 1967, National Library of Scotland

Ordnance Survey 25 inch, Shropshire X1.15 &16, 1875, National Library of Scotland

**Ordnance Survey 25 inch**, Shropshire XV111.3, Surveyed 1874 Published 1893, National Library of Scotland

**Ordnance Survey 25 inch**, Denbighshire XL11.15, Surveyed 1874 to 1875 Published 1889, National Library of Scotland

Ordnance Survey 25 inch, Shropshire X1 15&16, 1901, National Library of Scotland

Bartholomew Half Inch, Sheet 12 Cheshire, 1902, National Library of Scotland

Bartholomew Half Inch, Sheet 23 North Shropshire, 1941, National Library of Scotland

**Finance Act Map**, IR132/4/167, 1910, Evidence Library **Finance Act Map**, IR132/4/85, 1910, Evidence Library

Interactive Map, Shropshire Great Outdoors

**Tithe Map of Cyncynion Township**, Ir 30 29 199, 1838, Lost Ways CD National Archives Kew **Tithe Map of Pentregaer Township**, IR 30 29 199, 1838, Lost Ways CD National Archives Kew **Shropshire Great Outdoors Interactive Map** 

Tithe Apportionment Pentregaer, IR 30 29 199, 1838, Shrewsbury Archives Microfiche

Enclosure in the Manor of Duparts, QE/1/2/20, 1808, Shrewsbury Archives

**Description of Public Carriage Road AAAA and DDDs** 

Handover Map, 1929, CD Lost Ways

List of Streets, Shropshire Council Highways

Liverpool Corporation Water Works, DP660, 1919, Shrewsbury Archives

Vyrnwy Aqueduct, DP539, 1880, Shrewsbury Archives