



Shropshire Council Craven Arms Surface Water Management Plan

Detailed Assessment and Options Appraisal Report

Final



Hyder Consulting (UK) Limited

2212959

Aston Cross Business Village 50 Rocky Lane Aston Birmingham B6 5RQ United Kingdom

Tel: +44 (0)121 333 4466 Fax: +44 (0)121 333 4275 www.hyderconsulting.com



Shropshire Council

Craven Arms Surface Water Management Plan

Detailed Assessment and Options Appraisal Report

Final

Author Various Authors

Alistair Nisbet / Roy

Checker Lobley

Approver Liam Foster

Report No 5008-UA002182-BMR-03

Date May 2012

This report has been prepared for Shropshire Council in accordance with the terms and conditions of appointment for the Surface Water Management Plan dated July 2010. Hyder Consulting (UK) Limited (2212959) cannot accept any responsibility for any use of or reliance on the contents of this report by any third party.

can fortes



CONTENTS

1	Intro	duction	4
	1.1	Terms of Reference	4
	1.2	What is a Surface Water Management Plan	4
	1.3	Background	4
	1.4	Flooding Interactions	6
	1.5	Linkages with Other Plans	7
	1.6	Existing Legislation	12
	1.7	Sustainable Drainage Systems (SuDS)	14
	1.8	Geographic Extents	16
	1.9	Methodology	17
2	Phas	se 1 – Preparation	19
	2.1	Need for SWMPs in Shropshire	19
	2.2	Partnerships	19
	2.3	Data Collection	21
	2.4	Much Wenlock Integrated Urban Drainage Management Plan	23
	2.5	Scope the SWMP	23
	2.6	Phase 1 Summary	24
3	Phas	se 2 – Risk Assessment	25
	3.1	Strategic Level Assessment	25
	3.2	Intermediate Assessment	26
	3.3	Detailed Assessment	39
	3.4	Flood Hazard Maps	43
4	Phas	se 3 – Options	46
	4.1	Identify Measures	46
	4.2	Assess Options	51
5	Phas	se 4 – Implementation & Review	61
	5.1	Action Plan	61
6	Cond	clusions and Recommendations	63
7	Refe	rences	67

Appendix A Data Register

Appendix B Drawings

Appendix C Multi Criteria Analysis Data

Glossary

Term	Definition
Aquifer	A source of groundwater comprising water bearing rock, sand or grave capable of yielding significant quantities of water.
AMP	Asset Management Plan
Asset Management Plan	A plan for managing water and sewerage company (WaSC) infrastructure and other assets in order to deliver an agreed standard of service.
AStSWF	Areas Susceptible to Surface Water Flooding
Catchment Flood Management Plan	A high-level planning strategy through which the Environment Agency works with their key decision makers within a river catchment to identify and agree policies to secure the long-term sustainable management of flood risk.
CFMP	Catchment Flood Management Plan
CIRIA	Construction Industry Research and Information Association
Civil Contingencies Act	This Act delivers a single framework for civil protection in the UK. As part of the Act, Local Resilience Forums must put into place emergency plans for a range of circumstances including flooding.
CLG	Government Department for Communities and Local Government
Climate Change	Long term variations in global temperature and weather patterns caused by natural and human actions.
Culvert	A channel or pipe that carries water below the level of the ground.
Defra	Department for Environment, Food and Rural Affairs
DEM	Digital Elevation Model
DG5 Register	A water-company held register of properties which have experienced sewer flooding due to hydraulic overload.
DTM	Digital Terrain Model
EA	Environment Agency
Indicative Flood Risk Areas	Areas determined by the Environment Agency as indicatively having a significant flood risk, based on guidance published by Defra and WAG and the use of certain national datasets. These indicative areas are intended to provide a starting point for the determination of Flood Risk Areas by LLFAs.
FCERM	Flood and Coastal Erosion Risk Management -
FMfSW	Flood Map for Surface Water
Flood defence	Infrastructure used to protect an area against floods as floodwalls and embankments; they are designed to a specific standard of protection (design standard).
Flood Forum	A group set up to gather information from and to provide flooding and drainage support and advice to communities in the South Shropshire area
Flood Risk Area	An area determined as having a significant risk of flooding in accordance with guidance published by Defra and WAG.

Term	Definition
Flood Risk Regulations (FRR)	Transposition of the EU Floods Directive into UK law. The EU Floods Directive is a piece of European Community (EC) legislation to specifically address flood risk by prescribing a common framework for its measurement and management.
Floods and Water Management Act	Part of the UK Government's response to Sir Michael Pitt's Report on the Summer 2007 floods, the aim of which is to clarify the legislative framework for managing surface water flood risk in England.
Fluvial Flooding	Flooding resulting from water levels exceeding the bank level of a main river
IDB	Internal Drainage Board
IUD	Integrated Urban Drainage
LDF	Local Development Framework
Lead Local Flood Authority (LLFA)	Local Authority responsible for taking the lead on local flood risk management
LiDAR	Light Detection and Ranging
Local Resilience Forum (LRF)	A multi-agency forum, bringing together all the organisations that have a duty to cooperate under the Civil Contingencies Act, and those involved in responding to emergencies. They prepare emergency plans in a coordinated manner.
LPA	Local Planning Authority
Main River	A watercourse shown as such on the Main River Map, and for which the Environment Agency has responsibilities and powers
NPPF	National Planning Policy Framework
NRD	National Receptor Dataset – a collection of risk receptors produced by the Environment Agency
Ordinary Watercourse	All watercourses that are not designated Main River, and which are the responsibility of Local Authorities or, where they exist, IDBs
Partner	A person or organisation with responsibility for the decision or actions that need to be taken.
PFRA	Preliminary Flood Risk Assessment
Pitt Review	Comprehensive independent review of the 2007 summer floods by Sir Michael Pitt, which provided recommendations to improve flood risk management in England.
Pluvial Flooding	Flooding from water flowing over the surface of the ground; often occurs when the soil is saturated and natural drainage channels or artificial drainage systems have insufficient capacity to cope with additional flow.
PPS25	Planning and Policy Statement 25: Development and Flood Risk
RBMP	River Basin Management Plan
River Basin Management Plan	A high-level planning strategy through which the Environment Agency works with their key decision makers within a river basin catchment to identify and agree policies to secure the long-term improvement to the water environment.

Term	Definition
Resilience Measures	Measures designed to reduce the impact of water that enters property and businesses; could include measures such as raising electrical appliances.
Resistance Measures	Measures designed to keep flood water out of properties and businesses; could include flood guards for example.
Risk	In flood risk management, risk is defined as a product of the probability or likelihood of a flood occurring, and the consequence of the flood.
Risk Management Authority	As defined by the Floods and Water Management Act
RMA	Risk Management Authority
SC	Shropshire Council
STWL	Severn Trent Water Limited
Sewer flooding	Flooding caused by a blockage or overflowing in a sewer/urban drainage system.
SFRA	Strategic Flood Risk Assessment
Stakeholder	A person or organisation affected by the problem or solution, or interested in the problem or solution. They can be individuals or organisations, includes the public and communities.
SuDS	Sustainable Drainage Systems
Sustainable Drainage Systems	Methods of management practices and control structures that are designed to drain surface water in a more sustainable manner.
Surface water	Rainwater (including snow and other precipitation) which is on the surface of the ground (whether or not it is moving), and has not entered a watercourse, drainage system or public sewer.
SWMP	Surface Water Management Plan
WaSC	Water and Sewerage Company
WW	Dyr Cymru Welsh Water

1 Introduction

1.1 Terms of Reference

Hyder Consulting (UK) Limited (HCL) was appointed by Shropshire Council (SC) to produce a Surface Water Management Plan (SWMP) for three Shropshire Towns: Shifnal; Church Stretton and Craven Arms. This report has been written for Craven Arms; Shifnal and Church Stretton are considered in separate reports.

1.2 What is a Surface Water Management Plan

A Surface Water Management Plan (SWMP) is a plan which outlines the preferred surface water management strategy in a given location. In this context surface water flooding describes flooding from sewers, drains, groundwater, and runoff from land, small water courses and ditches that occurs as a result of heavy rainfall.

This SWMP study has been undertaken as part of the Shropshire Towns SWMP Framework in consultation with key local partners who are responsible for surface water management and drainage across Shropshire – including Severn Trent Water and the Environment Agency. The Partners have worked together to understand the causes and effects of surface water flooding and agree the most cost effective way of managing surface water flood risk for the long term.

This document also establishes a long-term action plan to manage surface water and will influence future capital investment, maintenance, public engagement and understanding, land-use planning, emergency planning and future developments. Future iterations will be required to help address the historical decisions and to help achieve stronger water quality drivers associated with surface water management.

1.3 Background

The wide scale flooding experienced during 2007 precipitated the publication of the Pitt Review which contained a large number of recommendations for Central Government to consider. The key recommendation in the Pitt Review with respect to surface water management is Recommendation 18, reproduced below, which in turn refers to Planning Policy Statement 25 Development and Flood Risk (PPS25)².

Recommendation 18: "Local Surface Water Management Plans, as set out in PPS25 and coordinated by local authorities, should provide the basis for managing all local flood risk." Surface Water Management Plans (SWMPs) are referred to in Planning Policy Statement 25 (PPS25) as a tool to manage surface water flood risk on a local basis by improving and optimising coordination between relevant stakeholders. SWMPs will build on Strategic Flood Risk Assessments (SFRAs) and provide the vehicle for local organisations to develop a shared understanding of local flood risk, including setting out priorities for action, maintenance needs and links into local development frameworks and emergency plans.

Guidance on the production of SWMPs was published in March 2010³ informed by the Integrated Urban Drainage (IUD) Pilot Studies carried out under the Government's Making Space for Water (MSfW)⁴ strategy.

A SWMP outlines the preferred strategy for the management of surface water in a given location. The associated study is carried out in consultation with local partners having

responsibility for the management of surface water and any associated drainage systems in that area. The goal of a SWMP is to establish a long term action plan and to influence future strategy development for maintenance, investment, planning and engagement.

The framework for undertaking a SWMP is illustrated using a wheel diagram, reproduced from the Defra Guidance³ as shown in Figure 1-1.



Figure 1-1 SWMP Wheel (Defra guidance³⁾

The SWMP process is formed of four principal phases;

- preparation;
- risk assessment;
- options, and;
- implementation and review.

This report is set out as follows:

- Preparation Phase; Chapter 2;
- Risk Assessment; Chapter 3,
- Options; Chapter 4 and;
- Implementation & Review; Chapter 5.

Green text boxes at the start of each chapter summarise the elements of the guidance addressed within the subsequent text.

This current round of SWMP development has been predominantly focused on delivering improvements in understanding and awareness of the risks associated with surface water flooding. However, the management of surface waters should not be wholly focussed on quantity improvements as better and more sustainable approaches will help to deliver multiple benefits, including the ability to help improve the health and quality of the water within the watercourses.

Further works are required to help redress the issues resulting from the development across Shropshire Council and as such water quality improvements should feature high within the current Action Plan and future iterations of the SWMP. Furthermore, specific studies should be commenced to help deliver these requirements to help address additional drivers, such as the Water Framework Directive.

1.4 Flooding Interactions

Planning Policy Statement 25 (PPS25) (Communities and Local Government, 2010) provides explanations on the different sources of flooding, and these explanations are provided below.

1.4.1 Sources of Flooding

Flooding From Rivers (Fluvial Flooding)

Watercourses flood when the amount of water in them exceeds the flow capacity of the watercourse channel. Where flood defences exist, they can be overtopped or breached during a severe event. Flooding can either develop gradually or rapidly, depending on the characteristics of the catchment. Land use, topography and development can have a strong influence on flooding from watercourses. Flooding can also occur as a result or culverts and bridges becoming blocked with debris.

Flooding from Surface Water (Pluvial Flooding)

Intense rainfall, often of short duration, that is unable to soak into the ground or enter drainage systems can run quickly off land and result in local flooding. In developed areas, this flood water can become polluted with domestic sewage where foul sewers surcharge and overflow. Local topography and built form can have a strong influence on the direction and depth of flow. The design of development down to a micro-level can influence or exacerbate this. Flooding can be exacerbated if development increases the percentage of impervious area and it is not appropriately managed.

Groundwater Flooding

Groundwater flooding occurs when groundwater levels rise above ground levels (i.e. groundwater issues). Groundwater flooding is most likely to occur in low-lying areas underlain by permeable rocks (aquifers). Chalk is the most extensive source of groundwater flooding.

Sewer Flooding

In urban areas, rainwater is frequently drained into sewers. Flooding can occur when sewers are overwhelmed by heavy rainfall, or become blocked. Sewer flooding continues until the water drains away.

Flooding from Other Artificial Sources (i.e. reservoirs, canals, lakes and ponds)

Non-natural or artificial sources of flooding can include reservoirs, canals and lakes. Reservoir or canal flooding may occur as a result of the facility being overwhelmed and/or as a result of dam or bank failure.

Table 1-1 Sources of Flooding (Adapted from PPS25, Annex C)

1.4.2 Surface Water Flooding

In the context of SWMPs, the technical guidance³ defines surface water flooding as:

 Surface water runoff; runoff as a result of high intensity rainfall when water is ponding or flowing over the ground surface before it enters the underground drainage network or watercourse, or cannot enter it because the network is full to capacity, thus causing flooding (known as pluvial flooding);

- Flooding from groundwater where groundwater is defined as all water which is below the surface of the ground and in direct contact with the ground or subsoil;
- Sewer flooding; flooding which occurs when the capacity of underground systems is exceeded due to heavy rainfall, resulting in flooding inside and outside of buildings. Note that the normal discharge of sewers and drains through outfalls may be impeded by high water levels in receiving waters as a result of wet weather or tidal conditions;
- Flooding from open-channel and culverted watercourses which receive most of their flow from inside the urban area and perform an urban drainage function;
- Overland flows from the urban/rural fringe entering the built-up area; and
- Overland flows resulting from groundwater sources.

This report aims to consider surface water flooding issues in the Craven Arms area as above but it does not address sewer flooding where it is occurring as a result of operational issues, i.e. blockages and equipment failure. It should also be noted that the compilation of all historical flooding within the study area does include some flooding due to main rivers, although further investigation of these occurrences is outside the remit of this report.

1.5 Linkages with Other Plans

The increased focus on flood risk over recent years is an important element of adaptation to climate change. The clarification of the role of SC as the LLFA is welcomed. The work on developing a SWMP for Craven Arms links to several existing documents:

1.5.1 Regional Flood Risk Appraisal (RFRA)⁵

This was produced by the West Midlands Regional Assembly in 2007⁵ and updated in 2009⁶, and gives a regional overview of flooding from all sources. The RFRA should be updated in 2012 to reflect the additional information on local sources of flood risk collated from Catchment Flood Management Plan (CFMP)s, Preliminary Flood Risk Assessment (PFRA)s, SWMPs and IUD Studies in the intervening time. This may also generate new policies that would be incorporated into local planning when it is reviewed.

The initial RFRA provides thirteen recommendations. More specifically the regional policies that reflect similar recommendations considered as part of this SWMP in the context of the entire study area are detailed below.

- LPAs should be encouraged to collect and record data relating to flooding incidents in a common and consistent manner to enable more precise flood risk indicators to be developed across the region.
- Drainage strategies at regional and strategic level should focus on measures to avoid the risk of flooding and pollution resulting from major development, whilst incorporating wildlife habitat and amenity enhancements wherever possible.
- Drainage strategies at regional and strategic level should also take into account the likely effects of climate change on flood risk over the next hundred years.
- Drainage strategies at regional and strategic level should emphatically recommend that SuDS solutions should be seriously considered for all significant new developments.
- Consideration should be given to extending the coverage of the Environment Agency's 'Warnings Direct' flood warning scheme as urban development in the region proceeds.

- LPAs should be encouraged to develop SWMPs as Supplementary Planning Documents as recommended in PPS25. These should contain policy statements on managing flood risk and a local surface water management plan including :
 - Promoting the use of SuDS at a strategic level for the control of surface water runoff from urban development at source
 - Promoting the use of SuDS, where appropriate, for all major development
 - Providing on-site attenuation and treatment of surface water runoff from urban development and highways prior to discharge into watercourses
 - Using public open spaces to deliver multiple benefits such as the creation of flood storage areas and, where possible, providing facilities for environmental enhancement in the form of wetlands and ponds
 - Protection of watercourse corridors, including the avoidance of culverting and encouraging the reopening of culverted watercourses.
 - Considering, where feasible, the retrofitting of SuDS when large 'brownfield' sites are redeveloped.

The updated RFRA identified one further recommendation in relation to development in Flood Zones 1 and 2 showing to be at risk from surface water and identified a sequential approach to delivering safer development in these areas including site based layout alterations to reduce the level of risk experienced.

1.5.2 The River Severn Catchment Flood Management Plan

The River Severn Catchment Flood Management Plan (CFMP) was published in 2008 by the Environment Agency and sets out policies for the sustainable management of flood risk across the whole of the Thames catchment over the long-term (50 to 100 years) taking climate change into account. More detailed flood risk management strategies for individual rivers or sections of river may sit under these.

The Plan emphasises the role of the floodplain as an important asset for the management of flood risk, the crucial opportunities provided by new development and regeneration to manage risk, and the need to re-create river corridors so that rivers can flow and flood more naturally.

This Plan will be periodically reviewed, approximately five years from when it was published, to ensure that it continues to reflect any changes in the catchment. The Teme is the policy sub area relating to Craven Arms and it falls within the preferred policy unit of Policy Option 3. This is defined as 'Continue with existing or alternative actions to manage flood risk at the current level (accepting that flood risk will increase overtime from this baseline)'. The promoted actions relevant to Craven Arms for this Policy Option 3 are:

- 1. Review effectiveness of all raised defences through Asset Management Plans and System Asset Management Plans (SAMPs).
- 2. Review maintenance expenditure.
- 3. Catchment Sensitive Farming Officers working with land managers to promote Environmental Stewardship Schemes.
- 4. Sustainable agricultural practices promoted via production of Whole Farm Plans.
- 5. Environmentally Sensitive Area Agreements and Countryside Stewardship Agreements for landowners within the catchment.
- 6. Identify opportunities in the Teme for improving conditions for fish by removing obstructions in the Upper Teme through our River Severn Salmon Action Plans.

- 7. Review of current maintenance activities to reduce inappropriate weed control via cooperation with Natural England.
- Contribute towards the realisation of UK and county biodiversity action plans including targets for wet grassland, reed bed and wet woodland habitats and local objectives for wetlands. This will be done via Strategic Asset Management Plans and Asset Management Plans.
- Working with our strategic partners we wish to help implement and support the Shropshire & Borough of Telford & Wrekin Flooding Response Plan, the Herefordshire County Flood Plan, and the South Shropshire District Council Emergency Plan.
- 10. We wish to implement our own Local Flood Warning Plan for Shropshire County & Borough of Telford & Wrekin.

Specific CFMP actions for the sub-area to help achieve the long term vision are:

- Better manage surface water through application of SuDS and through an integrated approach to flood risk management;
- To gain a more complete understanding of surface water and drainage related flooding so that any future improvements are part of a wider strategy for addressing these sources of flooding.
- To ensure that current maintenance operations are proportionate to risk and that they are the most suitable operations / activities for that location.
- Promote the uptake of resistant and resilient flood impact reduction measures.
- Promote sustainable drainage (SuDS) for new development and encourage retrofitting.
- Encourage land management practices that would deliver localised flood risk management benefits.

1.5.3 The Severn River Basin Management Plan (RBMP)

The Severn River Basin Management Plan was published in 2009 by the Environment Agency. In accordance with the Water Framework Directive, the RBMP contributes to the requirement of all countries throughout the European Union to manage the water environment to consistent standards. This plan focuses on the protection, improvement and sustainable use of the water environment.

The RBMP describes the river basin district, and the pressures that the water environment faces. It shows what this means for the current state of the water environment, and what actions will be taken to address the pressures as well as setting out what improvements are possible by 2015 and how the actions will make a difference to the local environment including the catchments, the estuaries and coasts, and groundwater.

This plan has been prepared under the Water Framework Directive, which requires all countries throughout the European Union to manage the water environment to consistent standards. Each country has to:

- prevent deterioration in the status of aquatic ecosystems, protect them and improve the ecological condition of waters;
- aim to achieve at least good status for all water bodies by 2015. Where this is not possible and subject to the criteria set out in the Directive, aim to achieve good status by 2021 or 2027;
- meet the requirements of Water Framework Directive Protected Areas;

- promote sustainable use of water as a natural resource;
- conserve habitats and species that depend directly on water;
- progressively reduce or phase out the release of individual pollutants or groups of pollutants that present a significant threat to the aquatic environment;
- progressively reduce the pollution of groundwater and prevent or limit the entry of pollutants; and
- contribute to mitigating the effects of floods and droughts.

Shropshire lies within the Shropshire Middle Severn Catchment Policy Unit, which is largely rural, however faces significant pressure for urban development.

Several relevant key actions are proposed to help address the key pressures across the catchment to help maintain the current level of water bodies achieving good ecological status over the plan period. These are listed below and could also have an impact on the surface water flood risks exhibited across the catchment:

- initiatives to provide advice to farmers under the England Catchment Sensitive Farming Delivery Initiative, and;
- investigations to assess the impacts of abstraction on the environment under the Restoring Sustainable Abstraction programme.

1.5.4 Preliminary Flood Risk Assessment

The PFRA for Shropshire was completed in May 2011. Craven Arms was not identified as a significant flood risk area as defined in the final PFRA guidance⁵. However, the PFRA did identify 'blue squares' (where >200 people, >20 non-residential properties or more than one item of critical infrastructure were affected in 1km²) within Craven Arms. One blue square to the south of the study area was identified by the Environment Agency. The PFRA identified two new blue squares for Craven Arms, one to the west and one to the north; both are within the zone of the SWMP study area.

1.5.5 Level 1 Strategic Flood Risk Assessments⁷ for the Former Shropshire Districts / Boroughs

In 2007, Halcrow was commissioned to undertake the Level 1 Strategic Flood Risk Assessments (SFRAs) for each of the five former district and borough councils within Shropshire (Tier 2 local authorities) to help inform the Local Development Plan for the former Shropshire County Council. The study focused on the main market towns within the council area including Craven Arms; the issues identified are expanded below

Craven Arms, included in the former South Shropshire District Council SFRA

At Craven Arms, the extent of flooding from the River Onny had been determined from the national flood maps. While Flood Zone 3 was identified explicitly for the River Onny, it was mainly confined to the natural undeveloped flood plain.

The SFRA identified a concern with regard to a tributary discharging to the Onny downstream of the town centre, which was showing excessive flooding for the size of the channel indicated and causing a large area of Craven Arms to be defined as being at risk. Due to this uncertainty in the extent of flood risk, there is an identified need to undertake detailed modelling of this particular tributary.

1.5.6 Shropshire Outline Water Cycle Study⁸

An outline Water Cycle Study (WCS) for Shropshire was completed by Halcrow in June 2010. In terms of fluvial flood risk, Craven Arms was classified as classified as 'amber' signalling that flood risk may be a constraint in some parts of the settlement. A key requirement of the WCS was to identify locations at greater risk of surface water flooding within the county to inform the development of a surface water policy for the county.

The Environment Agency AStSWF map (see Section 3.2 for further details) was used in conjunction with information from the Level 1 SFRA and the River Severn CFMP. County wide mapping was undertaken to identify the SuDS suitability in any given location. The key findings for Craven Arms are summarised in Table 1-2.

Туре	Flood Risk
Fluvial Flood Risk	Settlement affected by Flood Zones 2 and 3 with approximately 32% of town shown to be at risk. River Onny presents constraint to development to the east
Surface Water Flood Risk	Craven Arms was identified as a settlement with high susceptibility for surface water flooding; over 15% of the existing settlement is shown to be affected by the AStSWF map.
Surface Water Flood Risk	Craven Arms has 0.2 historic incidents (ditch and drain blocked) per hectare which ranks it eleventh for historic incidents in Shropshire.
Surface Water Runoff	Surface water mapping indicates high risk of surface water flooding
SuDS Suitability	Combination of SuDS likely to be suitable. Development to the west would be approximately 1km from nearest watercourse

Table 1-2 Findings from the Shropshire Water Cycle Study⁹

Overall, the WCS recommended that for Craven Arms:

- Further assessment should be undertaken to determine the overall risk of flooding and to identify options for mitigating this risk, taking into consideration future development
- A SWMP should be produced which assesses existing surface water flood risk and strategically plans the provision of drainage for all new development
- SWMPs should focus on risk management and optimising the provision of strategic and sustainable surface water drainage infrastructure (SuDS). They should also take account of the risks of surface water and sewer flooding and the interactions with fluvial flooding.

Shropshire Council has also received communication from local residents highlighting their concerns about flooding in Craven Arms. Craven Arms is therefore taken forward from the strategic assessment phase to the intermediate assessment phase.

1.5.7 National Planning Policy Framework (NPPF)

The National Planning Policy Framework (NPPF) has reviewed all existing planning policies and restructured the planning process⁹. The aim of this new framework is to make planning more streamlined and transparent. The NPPF also aims to give local councils more control over local planning with more emphasis being placed on sustainable local growth. This new national Framework replaces PPS25 however retains the same attention to minimising flood risk and increasing the use of SuDS in new developments.

The final version of the NPPF was published on 27th March 2012 along with a Technical Guidance document for local planning authorities.

1.5.8 Local Development Documents (LDD)

LDDs including the Core Strategy, Development Planning Documents, Supplementary Planning Documents and relevant Area Action Plans (AAPs) will need to reflect the results from this SWMP. This may include policies for the whole borough or for specific parts of boroughs, for example the 'Wetspot' areas. There may also be a need to review Area Action Plans where surface water flood risk is a particular issue. Any future updates to the SFRA will assist with this as will the reviewed RFRA.

1.5.9 Local Flood Risk Management Strategies

The Flood and Water Management Act 2010 (FWMA) requires each Lead Local Flood Authority (LLFA) to produce a Local Flood Risk Management Strategy (LFRMS). Whilst this report is not actually a LFRMS, the SWMPs, PFRAs and their associated risk maps will provide the necessary evidence base to support the development of LFRMS. No new modelling is anticipated to produce these strategies.

The schematic diagram below (Figure 1-2) illustrates how the CFMP, PFRA, SWMP and SFRA link to and underpin the development of a Local Flood Risk Management Strategy.

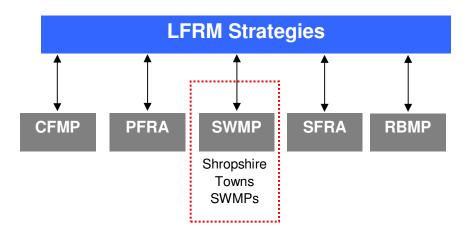


Figure 1-2 Supporting studies used to develop a Local Flood Risk Management Strategy

1.6 Existing Legislation

1.6.1 Flood Risk Regulations 2009

The Flood Risk Regulations 2009 (FRR) transpose the European Floods Directive 2007/60/EC into English and Welsh law and bring together key partners to manage flood risk from all sources and in doing so reduced the consequences of flooding on key receptors. Local authorities are assigned responsibility for management of surface water flooding.

The Flood Risk Regulations 2009 (FRR) transpose the European Floods Directive 2007/60/EC into English and Welsh law. The Regulations bring together key partners to manage flood risk from all sources and in doing so reduce the consequences of flooding on key receptors. Local authorities are assigned responsibility for management of surface water flooding.

As part of the ongoing cycle of assessments, mapping and planning, the FRR required the undertaking of a 'Preliminary Flood Risk Assessment' (PFRA). National guidance was published by the Environment Agency initially as a 'living draft' in July 2010 which was subsequently replaced by the final guidance issued in December 2010¹⁰.

The Regulations requires three main types of assessment / plan:

- Preliminary Flood Risk Assessments (maps and reports for Sea, Main River and Reservoirs flooding) to be completed by Lead Local Flood Authorities and the Environment Agency by the 22 December 2011. Flood Risk Areas, at potentially significant risk of flooding, will also be identified. Maps and management plans will be developed on the basis of these flood risk areas.
- 2 Flood Hazard Maps and Flood Risk Maps. The Environment Agency and Lead Local Flood Authorities are required to produce Hazard and Risk maps for Sea, Main River and Reservoir flooding as well as 'other' relevant sources by 22 December 2013.
- Flood Risk Management Plans. The Environment Agency and Lead Local Flood Authorities are required to produce Flood Risk Management Plans for Sea, Main River and Reservoir flooding as well as 'other' relevant sources by 22 December 2015.

The PFRA, now complete, confirms that Craven Arms required further more detailed, local investigation. This is due to the number of people, businesses and items of critical infrastructure identified as being at risk of local flooding within the town. National datasets were used for the PFRA process

1.6.2 Water Framework Directive

The Water Framework Directive (WFD) is a European Directive which came into force on 22 December 2000. This European legislation is designed to improve and integrate the way water bodies are managed throughout Europe. Member States must aim to reach good chemical and ecological status in inland and coastal waters by 2015.

1.6.3 Flood and Water Management Act 2010

The Flood and Water Management Act 2010 (FWMA) presents a number of challenges for policy makers and the flood and coastal risk management authorities identified to co-ordinate and deliver local flood risk management (surface water, groundwater and flooding from ordinary water courses). 'Upper Tier' local authorities have been empowered to manage local flood risk through new responsibilities for flooding from surface and groundwater.

The FWMA reinforces the need to manage flooding holistically and in a sustainable manner. This has grown from the key principles within Making Space for Water (Defra, 2005) and was further reinforced by the summer 2007 floods and the Pitt Review (Cabinet Office, 2008). It implements several key recommendations of Sir Michael Pitt's Review of the Summer 2007 floods, whilst also protecting water supplies to consumers and protecting community groups from excessive charges for surface water drainage.

The FWMA must also be considered in the context of the EU Floods Directive, which was transposed into law by the Flood Risk Regulations 2009 (the Regulations) on 10 December 2009.

The diagram overleaf (Figure 1-3) illustrates how this SWMP fits into the delivery of local flood and coastal risk management, and where the responsibilities for this lie.

1.6.4 Planning Policy Statement 25

Planning Policy Statement 25 (PPS25) requires that new development should not increase flood risk; a SWMP will support this by informing the Local Planning Authority (LPA) of areas at risk of surface water flooding and developing policy for new development.

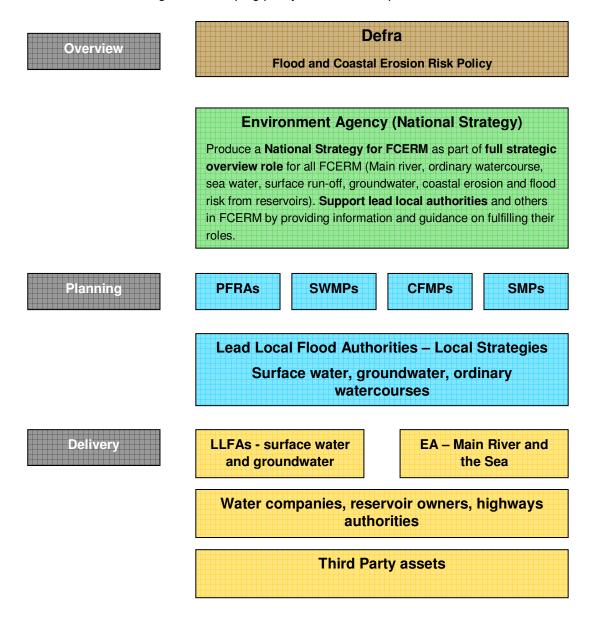


Figure 1-3 Local Flood Risk and Coastal Management Responsibilities

1.7 Sustainable Drainage Systems (SuDS)

Throughout this report, reference is made to SuDS. SuDS encompass a range of techniques which aim to mimic the natural processes of runoff and infiltration as closely as possible. SuDS schemes should be based on a hierarchy of methods termed the 'SuDS management train' as illustrated in Figure 1-4.

CIRIA Report C522 (Sustainable Urban Drainage Systems – Design Manual for England and Wales, 2000) suggests an approach for setting the level of treatment that surface water runoff should pass through before being discharged. It recommends that the management of surface water runoff should use a combination of site specific and strategic SuDS measures,

encouraging source control where possible to reduce flood risk and improve water quality. Table 1-3 describes some of the SuDS techniques that will be considered in the development of the SWMP.




Figure 1-4 SuDS Treatment Train

Туре	Description
Balancing Pond	A pond designed to attenuate flows by storing runoff during the peak flow and releasing it at a controlled rate during and after the peak flow has passed. The pond always contains water. Also known as wet detention pond.
Detention Basin	A vegetated depression, normally dry except after storm events constructed to store water temporarily to attenuate flows. May allow infiltration of water to the ground
Filter Strip	A vegetated area of gently sloping ground designed to drain water evenly off impermeable areas and filter out silt and other particulates.
Green Roof	A roof with plants growing on its surface, which contributes to local biodiversity. The vegetated surface provides a degree of retention, attenuation and treatment of rainwater, and promotes evapotranspiration. (Sometimes referred to as an alternative roof).
Infiltration Basin	A dry basin designed to promote infiltration of surface water to the ground.
Road Side Rain Garden	Reversing historical trends in developing impermeable front gardens to develop green open areas to help attenuate flows at a property level and improve and link habitats.
Permeable Surface	A surface formed of material that is itself impervious to water but, by virtue of voids formed through the surface, allows infiltration of water to the sub-base through the pattern of voids, e.g. concrete block paving.
Rainwater Harvesting	A system that collects rainwater from where it falls rather than allowing it to drain away. It includes water that is collected within the boundaries of a property, from roofs and surrounding surfaces and re-used within the property.
Swale	A shallow vegetated channel designed to conduct and retain water, but may also permit infiltration; the vegetation filters particulate matter

Table 1-3 SuDS Techniques (source Ciria¹¹)

SuDS techniques can be divided into two main groups; infiltration based or attenuation based. Infiltration based SuDS facilitate the discharge of water directly into the ground through soil and rocks; this is only possible where the underlying geology is permeable enough to allow the passage of water downwards. Attenuation based SuDS retain water on a site and allow it to discharge at a prescribed and controlled rate into a watercourse or sewer.

1.8 Geographic Extents

Define the geographic extent of the report and relate to the relevant river basin district and relevant maps

This SWMP has been undertaken for the town of Craven Arms, it's location within the county is shown in Figure 1-5.

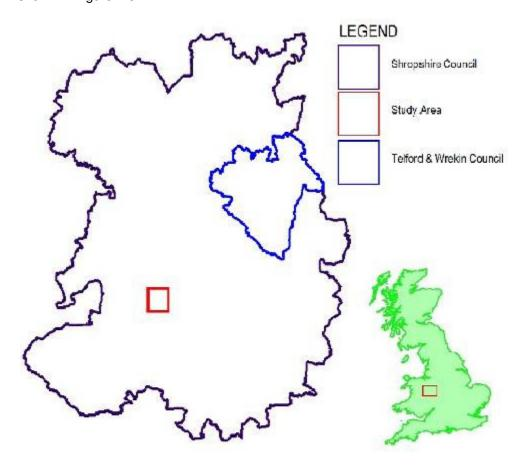


Figure 1-5 Craven Arms SWMP Study Area

Craven Arms is located within the Severn River Basin District and is served by one Water and Sewerage Company – Severn Trent Water. The study area, shown in Figure 1-6, is served by the Environment Agency Midlands West Region and is part of the Midlands Regional Flood and Coastal committee.

Craven Arms is a small market town situated between Shrewsbury and Ludlow. It is predominantly residential, with a small commercial centre, industrial area to the north and is surrounded by farmland, located with the South Shropshire hills.

Craven Arms is characterised by a series of tributaries which drain from the west, through the town and into the Environment Agency designated main river - River Onny. As far as is known, none of these tributaries have official names. These tributaries drain from the sloping hills to the

west of the town, which are underlain by Jurassic Lias. Some of the tributaries connect with each other within the town before draining out to the River Onny

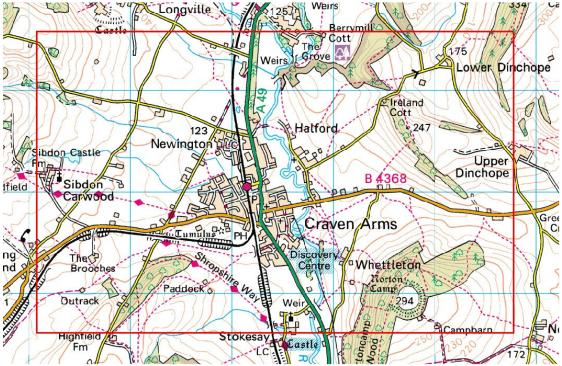


Figure 1-6 Craven Arms Study Area (c) Crown copyright and database rights 2011 Ordnance Survey 100049049

1.9 Methodology

The methodology used to carry out this SWMP follows the advice set out in the Defra SWMP guidance3 as shown in Figure 1-7. Further details on the methodology are discussed throughout the report in the relevant sections.

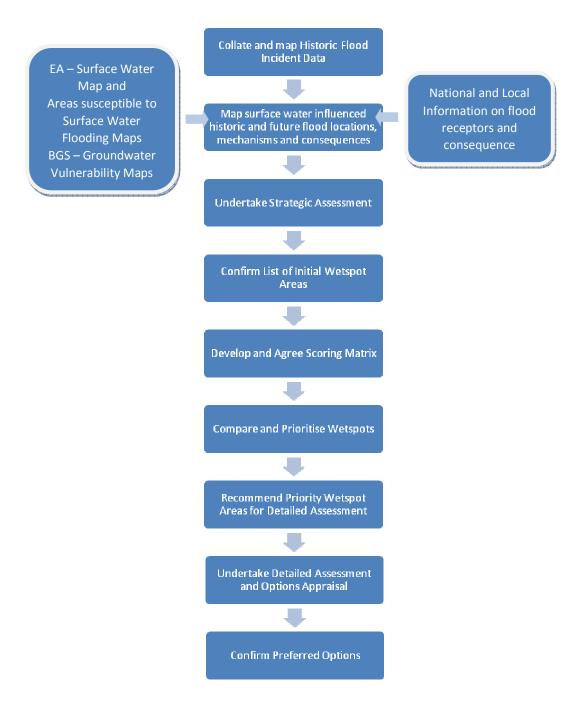


Figure 1-7 Overall Approach to Study Methodology

The specific methodology adapted for this study is further explained in Sections 2 to 5.

2 Phase 1 – Preparation

2.1 Need for SWMPs in Shropshire

Preparation Phase; Identify the need for a SWMP study

2.1.1 National Settlement Ranking

In 2009, Defra allocated £16 million of funding for Local Authorities to address flood risk. As part of the funding process, Defra ranked 4,350 settlements in England with regard to their susceptibility to surface water flooding. The data used for the assessment was based upon the first generation surface water flood maps (AStSWF) produced by the Environment Agency.

The top 77 ranked settlements were each given a share of the funding. Shropshire Council did not receive any Defra funding and therefore made a decision to fund a SWMP internally. The top ten settlements in Shropshire, out of a total of 41 listed within the county, are shown in Table 3-1; Craven Arms is ranked fourth.

Country-wide Settlement Rank	Settlement Name	Estimated Properties at Risk
213	Shrewsbury	1600
383	Oswestry	820
457	Shifnal	660
577	Craven Arms	480
701	Wem	350
803	Ludlow	280
811	Church Stretton	270
1020	Bridgnorth	190
1198	Market Drayton	140
1201	Albrighton	140

Table 2-1 Top ten settlements at risk from surface water flooding in Shropshire, based on first generation AStSWF map (source Defra)

2.2 Partnerships

Preparation Phase; Establish Partnerships

The formation of partnerships has an important role in the undertaking of a SWMP, and is required under Defra's SWMP guidance documentation. The SWMP guidance details the identification of those partners / organisations that should be involved and what their roles and responsibilities should be.

It recommends the formation of an engagement plan, which should include objectives for the individual partners, and detail how and at what stages of the SWMP the engagement with stakeholders should take place.

The following sections describe the partners, their roles and responsibilities and their objectives as required by the SWMP guidance.

2.2.1 Partners

Partners are defined as those with responsibility for decisions or actions regarding surface water management. In Shropshire, these are:

- Shropshire Council (SC)
- Severn Trent Water (STW)
- Welsh Water Dwr Cymru (WW)
- Environment Agency (EA)

2.2.2 Roles and Responsibilities

The roles of the partner organisations are set out below.

SC, as the Lead Local Flood Authority has a number of specific responsibilities:

- to lead and co-ordinate the delivery of the relevant Pitt Review recommendations;
- to ensure a consistent approach in the management of current and future flood risk issues in the borough;
- to fulfil any new duties arising from the FWMA when enacted; and
- to coordinate the delivery of actions arising from the EU Floods Directive and FRR.

In conjunction with these, SC and the other partner organisations have further responsibilities to share relevant information and co-operate to facilitate the management of flood risk.

STW and WW are water and sewerage undertakers for the SC area and have a statutory obligation to supply water and wastewater services to their customers. STW currently has the responsibility to effectually drain the Craven Arms area and maintain the public sewerage network¹².

The EA is a non-departmental public body and has responsibilities for protecting and enhancing the environment as a whole (air, land and water) and contributing to the government's aim of achieving sustainable development in England and Wales. Following the Pitt review of the 2007 Floods and the Flood and Water Management Act 2010, the EA was given the strategic overview role for the management of all types of flooding, including the management of surface water.

2.2.3 Stakeholders

Stakeholders are defined as those affected by, or interested in, a problem or solution relating to surface water management. In Shropshire, it is anticipated at this stage that the following additional stakeholders are involved in, or will become involved in, the SWMP:

- Flood forums
- Residents
- Highways Agency
- Network Rail

As the SWMP develops, it is possible that other stakeholders will be identified and become involved; these organisations will be highlighted in future reports and outputs as required.

2.2.4 Public Engagement

Some members of the public have valuable information to contribute to the SWMP and to help improve the understanding and management of local flood risk within the study area and are currently engaged through the works included within the local Flood Forums lead by SC.

Public engagement provides significant benefits to local flood risk management including building trust, gaining access to additional local knowledge and increasing the probability of stakeholder acceptance of options and decisions proposed in future flood risk management plans.

However, it is also recognised that it is crucial to plan the level and timing of engagement with communities predicted to be at risk of flooding from surface water, groundwater and ordinary watercourses. This is to ensure that the potential for future management options and actions is adequately understood and costed without raising expectations before solutions can reasonably be implemented.

It is important to undertake some public engagement when formulating local flood risk management plans (including LFRM Strategies) as this will help to inform future levels of public engagement. It is recommended that SC follow the guidelines outlined in the Environment Agency's "Building Trust with Communities" which provides a useful process of how to communicate risk including the causes, probability and consequences to the general public and professional forums such as local resilience forums.

2.3 Data Collection

The collection and collation of strategic level data was undertaken during this Scoping/Screening study. Data was collected from each of the following organisations:

Shropshire Council

Natural England

Environment Agency

Severn Trent Water

Highways Agency

A list of the data provided by stakeholders to date is below.

Stakeholder	Information Provided Publicly Available	Not Publicly Available
Shropshire Council	Former South Shropshire District Council SFRA – Level 1 (2007); Shropshire Core Strategy Final Plan (2010), Outline Water Cycle Study (2010)	Ordinary watercourses, critical infrastructure (fire stations, schools etc), historical flooding locations, transport infrastructure, Administrative boundaries, OS 10k and 50k Mapping, OS Master Maps
Environment Agency	River Severn Catchment Flood Management Plan, River Severn River Basin Management Plan	National Receptor Databases, historical and modelled flood event outlines, main rivers, detailed river network, modelled flood outlines for surface and fluvial sources, LiDAR

Highways Agency		Drawings of drainage assets (where available) for several main highways across the county
Natural England	SACs, SSSIs, SPAs, Ancient woodland, LNRs, NNRs, RAMSARs, woodland, agricultural land classifications	
Severn Trent Water		Sewerage networks, asset information, DG 5 Register

Table 2-2 Stakeholders contacted and the information provided

The documents and anecdotal evidence provided by SC provided the main source of information on local flood risk used within this SWMP. The two SFRAs and the WCS were completed within the last 5 years and have been reviewed and approved by SC and the Environment Agency. This suggested that these were reliable sources to use to establish the main local flood risk areas across Craven Arms.

2.3.1 Data Review

The SWMP guidance highlights the importance in understanding the quality of the data in order to inform the later stages of the SWMP. Therefore, data incorporated into the data registers was assigned a quality score between one and four based on a high level assessment:

- 1 Best Possible
- 2 Data with known deficiencies
- 3 Gross assumptions
- 4 Heroic assumptions

2.3.2 Data Use & Licensing

A number of datasets used in the preparation of this SWMP are subject to licensing agreements and use restrictions.

The following national datasets provided by the Environment Agency are available to local authorities and their consultants for emergency planning and strategic planning purposes:

- Flood Map for Rivers and the Sea
- Areas Susceptible to Surface Water Flooding
- Flood Map for Surface Water
- National Receptor Database

A number of the data sources used are publicly available documents, such as:

- Strategic Flood Risk Assessments
- Catchment Flood Management Plan

The use of some of the datasets made available for this SWMP has been restricted and is time limited, licensed to SC for use under the Shropshire Towns project, which includes the production of this SWMP. The restricted datasets include records of property flooding held by the Council and by Severn Trent Water, and data licensed by the Environment Agency.

Necessary precautions must be taken to ensure that all information given to third parties is treated as confidential. The information must not be used for anything other than the purpose stated in the agreement. No information may be copied, reproduced or reduced to writing, other than what is necessary for the purpose stated in the agreement.

2.4 Much Wenlock Integrated Urban Drainage Management Plan

Shropshire Council in conjunction with the Environment Agency and STW, and supported by Much Wenlock Town Council and the Much Wenlock Flood Action Group, undertook a study into the flooding issues affecting Much Wenlock. The aim of the work was to provide a plan that will appropriately reflect the known flooding issues and suggest the most suitable ways to reduce their impact; the preferred options were then short listed. This work has resulted in the formation of working partnerships between stakeholders which can then be built upon.

2.5 Scope the SWMP

Preparation Phase; Scope the SWMP Study

2.5.1 Objectives

The objectives of the Craven Arms SWMP overall are to:

- Develop a robust understanding of surface water flood risk in and around the study area, taking into account the challenges of climate change, population and demographic change and the potential for increasing urbanisation in Craven Arms;
- Identify, define and prioritise 'wetspots' (areas considered to be at risk of flooding), including further definition of existing local flood risk zones and mapping new areas of potential flood risk;
- Establish and consolidate partnerships within Shropshire between key drainage stakeholders to facilitate a collaborative culture of data, skills, resource and learning sharing and exchange, and closer coordination to utilise cross boundary working opportunities;
- Make holistic and multifunctional recommendations for surface water management which improve emergency and land use planning, and enable better flood risk and drainage infrastructure investments in the study area;
- Undertake engagement with stakeholders to raise awareness of surface water flooding, identify flood risks and assets, and agree mitigation measures and actions; and
- Deliver outputs through a robust Action Plan and guidance that will help deliver change on the ground rather than just reports and models, whereby partners and stakeholders agree to commit to delivery and maintenance of the recommended measures and actions.

2.6 Phase 1 Summary

Phase 1 of the SWMP has:

- Engaged key stakeholders including the Environment Agency, Severn Trent Water, and Shropshire Council, to discuss and agree on local flood risk management within Craven Arms in the future;
- As part of the first phase of Shropshire Towns SWMPs, a local flood risk partnership working approach across Shropshire was engaged for managing local flood risk in the future, and;
- Collected and reviewed flood risk data and knowledge from key stakeholders and partner organisations.

3 Phase 2 – Risk Assessment

3.1 Strategic Level Assessment

The first stage of the SWMP risk assessment phase, as defined by Defra guidance, is the strategic assessment. A strategic level assessment identifies broad locations which are considered to be more or less vulnerable to surface water flooding and is valuable at the county level. This then informs the locations requiring an intermediate assessment.

The strategic assessment phase was undertaken by Shropshire Council, prior to the commissioning of this report, through the SFRA, WCS, national ranking from Defra and the likely level of future development. The SFRA and WCS reviewed available data and both highlighted the requirement to provide a SWMP for Craven Arms. Further discussion on these is given in Section 1.5.

3.1.1 Asset Register

The FWMA requires all LLFAs to maintain a register of structures or features which they consider have a significant effect on flood risk in their area. It is recommended that Shropshire Council is the custodian of this asset data and through this role is responsible for coordinating the maintenance of the databases / registers.

To ensure that the databases remain current and thus useful, all partners should be assigned the responsibility for providing updates to their assets in GIS format (at least on a yearly basis). There are two main options for keeping these databases current;

- 1 The data custodian at SC receives updated data and alters it on the local system
- 2 All partners have access to a web enabled interface which allows individual organisations to update their data

Currently SC have commenced works on collating information on assets into an internal GIS based Asset Register, which is aimed primarily at capturing all the 'readily available information'. With this information in place, SC will be able to identify what additional data is required to meet the current requirements under the FWMA. The information being collated currently and entered into the register includes:

- Received As Built information
- Historical Records
- Information collated during routine site inspections.

3.1.2 Flood Incident Register

Shropshire Council maintains a list of all flooding incidents as reported by residents. The register lists the date reported and the incident address, along with a source of the flooding from one of the following categories:

- Ditch blocked
- Drain blocked
- Flood
- Water standing

Those designated as "flood" have been used in the identification of wetspots, as discussed further below. In addition, anecdotal evidence from the local flood forum is also maintained in digital format.

A similar principle to the asset database can be applied to the incident database although a web based system would facilitate the entering of event data at the time thus making it a highly useful repository for historical flood information.

3.2 Intermediate Assessment

Risk Assessment Phase; Undertake Intermediate Assessment

3.2.1 Surface Water Flooding

Introduce the Introduce the local sources of flood risk being considered for past floods and possible future floods.

Assess past floods which had significant harmful consequences for human health, economic activity, cultural heritage and the environment.

This chapter sets out the evidence base used to inform the intermediate risk assessment and covers occurrences of historical flooding, work previously carried out to assess future flooding and existing maintenance regimes.

Overview

Surface water runoff occurs as a result of high intensity rainfall causing water to pond on or flow over the ground surface before entering the underground drainage network or watercourse, or when water cannot enter the network due to insufficient capacity.

In these conditions surface water builds up locally where ground terrain is flat and then would travel following prevailing terrain gradients. Surface water flooding then occurs at locations where surface water flow paths converge, at local dips in the ground and/or due to overland obstructions.

Surface water flooding may in some cases, be exacerbated by the misuse of the below ground infrastructure (for example partial of full blockages resulting from the accumulation of fats, oils and greases within the sewer network) or the failure of infrastructure.

No single organisation has overall responsibility for surface water flooding with responsibility for different aspects of the drainage systems (watercourses, drains and sewers) falling to the Highway Authority (in this case SC), Severn Trent Water and riparian owners.

Local Reports of Historical Flooding

The following sections outline the historical surface water flooding recorded in Craven Arms within the context of the definition given in Section 1.3 of this report. The following sources of flooding have been considered.

- Surface Water Flooding
- Groundwater Flooding
- Sewerage Incident Flooding (DG5 Register)
- Open Channel / Culverted Watercourse Flooding
- Flood Risk from the Urban Rural Fringe

Overland flows from Groundwater sources

This report is based on the information supplied by partners up to September 2010; the occurrence of surface water flooding is not static and thus this represents an understanding of the situation as of then. A data quality score was assigned in line with Table 3-1 of the SWMP guidance. In this case all data has been tagged as '2' which is data with known deficiencies, indicating that further work could be undertaken to improve the data set. Table 3-1 details the sources of historic flooding data.

Data	Source	Information Included	Data Quality Score
Historic Flooding Hotspots	EA, SC	Locations of flooding	2
Flood Forum Datasets	Data from SC Flood Forum meetings attended by Craven Arms Town Council	Locations of flooding and interpretations of cause and effects	2
SFRA Shape files	EA, SC	All sources of flooding available at SFRA publication (including Historical Fluvial events)	2
Floods Database	Severn Trent Water Limited	Sewer Flooding (to 2011)	2

Table 3-1 Summary of historic data set types received

Parts of Craven Arms are known to experience problems of surface water flooding. The sustainable management of surface water is therefore important through the use of SuDS.

The majority of flooding incidences reported in Craven Arms are classified as being as a result of blocked drains. In July 2008, reports of drain blockages were made at locations close to the railway line on Clun Road, and also on the corner of Market Street between the school and the hotel. Although these were noted as blockages, these drains are part of the open watercourse system though Craven Arms rather than highway or surface water drains.

It must be noted that, due to the nature, type and quantity of this data, it cannot be deemed to be overly comprehensive and as such it is impossible to verify its accuracy. It is suggested that this information is used as a guide only to areas that have suffered flooding from all sources, not as a surrogate for historical information being an indicator of vulnerability to flooding

Environment Agency Areas Susceptible to Surface Water Flooding (AStSWF) Maps

The Environment Agency produced the outputs of a simple surface water flood modelling exercise at a national scale. The modelling did not take into account underground sewerage and drainage systems or smaller over ground drainage systems. No buildings were included and a single rainfall event was applied. The model parameters used to produce the maps were:

- 0.5% AEP (1 in 200 chance of occurring in any given year)
- 240 minute storm duration
- 1km² resolution
- No allowance for underground pipe network
- No allowance for infiltration

The AStSWF map gives three bandings indicating areas which are 'less', 'intermediate' and 'more' susceptible to surface water flooding. The map is not suitable for identifying individual properties at risk of surface water flooding.

These maps were updated and republished in January 2009.

Environment Agency Flood Map for Surface Water (FMfSW)

Following on from the release of the Areas Susceptible to Surface Water Flooding, The Environment Agency updated the original mapping in order to produce the Flood Map for Surface Water (FMfSW), which was released in October 2010. The existing map was updated to take account of buildings and the underground drainage system, and more storm events were analysed. The model parameters used to create these new maps were:

- External Publication Scale 1:25,000
- 3.33% AEP (1 in 30 chance of occurring in any given year) and 0.5% AEP (1 in 200 chance of occurring in any given year)
- 66 minute storm duration
- 5m² resolution with country split into 5km squares
- Adjustment of 12mm/hr to take into account underground drainage network capacity
- In rural areas, rainfall was reduced to 39% to represent infiltration
- In urban areas, rainfall was reduced to 70% to represent infiltration
- Global use of Mannings 'n' of 0.1 for rural and 0.03 urban areas

The new maps have two bandings of "deep" or "shallow" and are produced for both 3.33 % AEP (1 in 30 chance of occurring in any given year) and 0.5% AEP (1 in 200 chance of occurring in any given year) events.

Summary of Results

As a result of National Surface Water modelling undertaken (ASTSWF and FMfSW) modelling the following mechanisms of flooding were identified:

- Ponding of flow in topographical depressions.
- Ponding upstream of structures with small underpasses/subways
- Overland flow along topographical lows and valley channels such as residential streets, gardens and through property

The surface water modelling was validated through a comparison of the FMfSW shallow and deep outlines, Areas Susceptible modelling and the historic flood incidents to establish if there was a correlation between the mapped areas identified at risk.

The mapping did not correspond with all of the historic flood incidents, however it may be that the source and location of the exact flood incident has not been accurately reported or recorded in the past.

3.2.2 Fluvial Flooding

Main rivers are designated by Defra and are generally larger rivers and streams, along with some smaller watercourses that have local significance, and are the only watercourses that the EA can provide flood warning for. Responsibility for the maintenance of all watercourses ultimately lies with the owner of the land through which they pass. There is no specific requirement for this SWMP to investigate flooding from Main Rivers, unless there is clear evidence of interactions with surface water.

Ordinary watercourses are all rivers, streams, ditches and drains that have not been designated as main rivers. Shropshire Council, as the Land Drainage Authority, is the managing authority for ordinary watercourses.

There have been a number of high rainfall events that have resulted in localised flooding from the watercourses. Landowners, particularly in urban areas, are often unaware of their responsibilities for the maintenance of watercourses as riparian owners. Additionally, encroachment of the channel can compromise the channel conveyance and operation. Of particular concern is blockage of the channels where they pass under roads or the railway at the bottom of the valley.

Flooding from both the open and culverted sections of Craven Arms' watercourses has occurred in the past. During the widespread flood events of summer 2007, flooding was reported at the culvert beneath the railway adjacent to Clun Road. The flood forum has also commented that this culvert has insufficient capacity due to the addition of a central strengthening pier. Network Rail, which inspects the culvert annually, has indicated that the strengthening pier was part of the original design and was installed at the time of the original construction. This incident was classified as 'floods', which suggests that the watercourse overtopped solely due to the volume of water being generated from rainfall in the catchment, rather than as a result of a blockage.

The modelling which was undertaken for this SWMP studied the impact of the flooding from the urban watercourse, and assumes that the whole drainage system is working efficiently and that there are no blockages at culverts or that the channels are overgrown and un-maintained. It was evident from site walkovers that this was not the case, particularly downstream of the railway culvert. Additionally, anecdotal evidence suggests that there are additional contributions to the flow within the culvert to that identified from traditional hydrological approaches, which include additional unknown but suspected drainage connections. The SWMP modelling undertaken highlights there to be sufficient capacity within the culvert to pass the natural upstream catchment flows safely, suggesting that the event in 2007 was exacerbated by local blockages and additional surface water flow in the culvert to that identified during the initial study phases.

In contrast, the summer 2008 flooding was specifically reported as resulting from blocked drains. Flooding has also been reported at locations where watercourses pass under Watling Street to the west of Craven Arms. It is not known if this is due to under sized culverts beneath the road which result in over-topping of the channel banks, or due to inadequate channel capacity close to the road. However, the local flood forum attributed the flooding due to a culvert blockage. This may be the sole reason for the flooding or it may contribute to a combined issue of under-sizing and blockages.

Although there are no flooding reports associated with the Onny Meadows watercourse, which passes alongside the Shropshire Hills Discovery Centre, the flood forum has recognised the need to improve maintenance of this watercourse. A site visit verified this, as the watercourse was poorly maintained.



Figure 3-1 Overgrown Un-named Tributary, Craven Arms, 2010

The culverts and bridge openings around the local school and hotel have also been observed as containing debris and being poorly maintained resulting in a reduction in capacity.

Although there are no flooding reports associated with the properties backing onto the watercourse along Clun Road west of the railway line, residents confirmed that some properties were flooded or close to being flooded in summer of 2007.

No incidents of urban flooding from the River Onny have been reported. This is not necessarily evidence that the river does not flood at this location, however, but it suggests that only rare events or infrastructure failure would cause the River Onny to flood and subsequently affect urban areas. Another relevant impact of the River Onny is its potential to cause flows from tributaries to 'back-up' in to the Craven Arms urban area, leading to increased urban flood risk.

3.2.3 Groundwater Flooding

Groundwater flooding occurs as a result of water rising up from an underlying aquifer or from water flowing from abnormal springs. This tends to occur after long periods of sustained heavy rainfall, and the areas at most risk are often low-lying where the water table is more likely to be at shallow depth. Groundwater flooding is known to occur in areas underlain by major aquifers, although increasingly it is also associated with more localised floodplain sands and gravels.

Groundwater flooding tends to occur sporadically in both location and time, and tends to last longer than fluvial, pluvial or sewer flooding. When groundwater flooding occurs, basements and tunnels can flood, buried services may be damaged, and storm sewers may become ineffective, exacerbating the risk of surface water flooding. Groundwater flooding can also lead to the inundation of farmland, roads, commercial, residential and amenity areas.

It is also important to consider the impact of groundwater level conditions on other types of flooding e.g. fluvial, pluvial and sewer. High groundwater level conditions may not lead to widespread groundwater flooding. However, they have the potential to exacerbate the risk of pluvial and fluvial flooding by reducing rainfall infiltration capacity, and to increase the risk of sewer flooding through sewer / groundwater interactions.

Groundwater may become elevated by a number of means: a) above average rainfall for a number of months in permeable outcrop areas; b) shorter period of above average rainfall in permeable superficial deposits, c) permeable superficial deposits in hydraulic continuity with

high water levels in the river, d) Interruption of groundwater flow paths; and e) cessation of groundwater abstraction causing groundwater rebound.

The management of groundwater flooding is responsibility of the LLFA. There are no reported incidences of flooding in Craven Arms due to groundwater. Although the soils of the western catchments feeding the watercourses are partly permeable, none of the flooding incidents recorded result from the water table rising above ground levels following prolonged rainfall.

BGS Groundwater Vulnerability Maps

Groundwater flood risk has been assessed by the British Geological Survey (BGS) for the whole country via national flood hazard maps. The groundwater flooding susceptibility data shows the degree to which areas of England, Scotland and Wales are susceptible to groundwater flooding on the basis of geological and hydro-geological conditions.

The dataset provided does not show the likelihood of groundwater flooding occurring, i.e. it is a hazard not risk-based dataset. The risks have been derived using set 'rules' in order to identify areas "based on geological considerations, where groundwater flooding could not occur, i.e. areas where non-aquifers are present at the ground surface" (BGS).

Areas susceptible to groundwater accumulation were then passed through a second set of rules in order to create a groundwater level surface (this was taken from groundwater contours, inferred river levels, borehole data and other BGS datasets). The final groundwater level was then compared to a DTM, and the resulting modelled depths of groundwater level above the surface were translated into associated risk categories 'Very High', 'High', 'Moderate' and 'Low'.

BGS note that "The susceptibility data is suitable...to establish relative, but not absolute, risk of groundwater flooding at a resolution of greater than a few hundred metres. In all cases it is strongly recommended that the confidence data is used in conjunction with the groundwater flooding susceptibility data". In addition, "the susceptibility data should not be used on its own to make planning decisions at any scale, and, in particular, should not be used to inform planning decisions at the site scale. The susceptibility data cannot be used on its own to indicate risk of groundwater flooding".

At this stage of the SWMP, these maps have been used only in a limited capacity, however, it is expected that during future stages, these maps will be used more extensively to inform the optioneering process.

3.2.4 Sewer Flooding

Introduction

Sewer flooding can be caused by excess surface water, blockages collapses or plant failure.

For public sewers, sewerage undertakers, in this case STW, are obliged under the Water Industry Act to provide, maintain and operate systems of public sewers and works for the purpose of effectually draining their area. There is no universal level of service associated with the sewer network. Table 3-2 details the sewer asset types.

Asset Type	Description
Public foul sewer	Maintained and operated by STW, these should carry only foul sewage but, through misconnections, often also carry surface water
Public surface water sewer	Maintained and operated by STW. They should carry only surface water. Highway drains are often connected to public surface water sewers.
Public combined sewer	Public combined sewers are maintained and operated by STWL. They carry both foul sewage and surface water, and include the recent transfer of private sewers and lateral drains, that are connected to the public sewerage system,

Table 3-2 Public Sewerage Systems

Since the publication of Sewers for Adoption in 1980, this document has become the standard for the design and construction of sewers to adoptable standards in England and Wales. Sewers for Adoption currently requires public surface water sewers to accommodate flows up to a 3.33% AEP (1 in 30 year chance in any given year) design storm.

It is highlighted however that this level of service will change if ever increasing area are connected to the sewers over time. The design standard also does not account for the capacity of connections such as gutters, gullies, highway drains and private drains which may limit the flow discharging to the sewer.

Severn Trent Water Data - DG5 Register

STWL maintains a register of confirmed internal and external sewer flooding locations due to hydraulic overloading. The Register only contains properties and areas at risk of internal and external flooding if they have suffered flooding from public sewers due to overloading of the system. A sewer is overloaded when the capacity of the pipe is exceeded by the flow.

The Register does not include properties or areas flooded due to temporary operational problems e.g. blockage, siltation, collapse, equipment failure or operational failure. The Register does not contain properties or areas that have been subject to a flood alleviation scheme (to a satisfactory level of protection) or if new information reveals that the property or area does not meet the criteria to be on the register. STWL has provided its DG5 database for the study area.

Around the railway bridge on Clun Road, two incidents have been reported which could be construed as sewer flooding. In summer 2007, flooding from a manhole cover at this location was reported. Previously, in August 2006, heavy rainfall has inundated the sewer system and lifted the drain cover approximately 100m from the Stokesay Hotel, again on Clun Road.

The fact that these two reported incidents occurred in summer suggests that intense thunderstorms may quickly inundate the sewer system in Craven Arms. If such events follow a period of prolonged rainfall, as experienced in the summer of 2007, when water levels in the local watercourses are high, the sewer system may be unable to discharge. This would mean that the sewer system will reach capacity more quickly, and flooding could result. Alternatively, the incidents may have been as a result of blockages.

Severn Trent Water Data - Sewer Network Location

STW also provided information on their drainage infrastructure including sewers, pumping stations and outfalls. This information has been overlain onto the OS mapping and flood mapping to help identify opportunities for collaboration to help reduce the risk across the area. Subject to their being sufficient cause, STWL is keen to work with Councils in order to manage flood risk and would assist in undertaking combined studies to help provide greater benefits from potential mitigation options.

The majority of Craven Arms is served by separate foul and surface water sewerage systems.

Sewer Flood Risk Summary

The risk of sewer flooding is perceived to be *low* across Craven Arms, however future urban growth plans should be undertaken in consultation and agreement with STWL and in line with SC Guidance on surface water management for new developments.

The below ground drainage systems often rely on gravity assisted dendritic systems, which convey water in trunk sewers located at the lower end of the catchment. Failure of these trunk sewers would have serious consequences, which are often exacerbated by topography, as water from surcharged manholes will flow into low-lying urban areas.

3.2.5 Maintenance Regimes

Maintenance regimes are critical to ensuring the continued and effective functioning of assets to manage surface water flood risk. Existing maintenance tasks and responsibilities have been reviewed as part of the SWMP where information is currently available and these are listed below. The SWMP will also assist in identifying and focussing needs in terms of future maintenance.

Shropshire Council

SC, as the highway authority, has responsibility for non trunk road highways and associated structures throughout the council area, and operates programmes of inspection and maintenance for the following:

- Bridges
- Retaining walls and highway structures (including large culverts)
- Carriageway and footway gully cleaning

Severn Trent Water

The majority of regular maintenance is carried out on foul / combined sewers since surface water sewers do not convey as many solids in comparison, and so are less prone to blockages. STWL have historically received fewer reports of blockages on surface water sewers. Where there is demonstrable benefit in regular maintenance, in line with the current Business Plan, STWL will undertake this work, regardless whether it is storm or foul.

STWL carry out a range of pro-active CCTV, predictive modelling and cleansing activities, as well as reacting to reports of operational issues as part of the annual maintenance activities, further details of which can be obtained from STWL, if required.

Environment Agency

The Environment Agency can carry out maintenance on those watercourses designated as main rivers. Details of the Environment Agency's maintenance programmes¹⁴ for the area are shown in Table 3-3

Maintenance Type	Watercourses included in Programme	
Critical Maintenance	River Onny	

Table 3-3 Environment Agency Maintenance Programme

3.2.6 Wetspot Selection and Prioritisation

The assessment of the possible harmful consequences of future floods from local sources of flood risk

Approach

The strategic assessment identified Craven Arms as a broad location susceptible to surface water flooding. The intermediate phase will now look in more detail at Craven Arms to identify

the higher risk areas within the town. This chapter describes the selection and prioritisation of the areas; these are:

- Identification of potential wetspot areas within Craven Arms using historical flooding incidences and / or future flood risk based on the FMfSW.
- Multi-Criteria Assessment (MCA) Methodology. This describes the MCA approach agreed with Shropshire Council.
- Prioritisation of wetspots within Craven Arms using the MCA methodology.

The objective of the MCA assessment and prioritisation is the identification wetspots to be taken forward to the intermediate assessment stage.

The first stage of the assessment was to identify those areas within Craven Arms where flooding had occurred historically, and to digitise a wetspot polygon that encompassed all flooding in the nearby vicinity.

The next stage was to incorporate the Environment Agency's National Receptor Database (NRD) property points into the wetspots. All the property points falling within the 0.5% AEP (1 in 200 year annual chance of flooding) deep or shallow FMfSW zones were identified. If these locations were within an existing wetspot, then no further action was taken. Those property points outside a wetspot were analysed to identify if an existing wetspot could be expanded to incorporate them. Finally, for areas where more than 10 properties in an area fell within the deep or shallow FMfSW, new wetspots were created if not previously included.

Some of the identified wetspots either only had main river flooding incidents within them, or a significant proportion of the properties in the FMfSW zones are also within fluvial flood zones 2 and 3. These factors indicate main river dominance or a high level of interaction between the main river and other surface water systems.

3.2.7 Flood Receptor Identification

A flood receptor is anything in the built or natural environment that can be affected by flooding, so can include property, infrastructure and environmental sites. The flood receptors within Craven Arms have been identified using a number of data sources, including those received from the Environment Agency, Shropshire Council and STW.

Once all flood receptors had been compiled, they were divided into a number of categories:

- Domestic Properties
- Critical Infrastructure
- Non-Domestic Properties
- Transportation
- Statutory Environmental Areas
- Cultural

3.2.8 Domestic and Non Domestic Properties and Critical Infrastructure Identification

Property point data was obtained from the Environment Agency for the whole of the county area. This National Receptor database contains information on all known properties/land features within the area and lists its usage, for instance dwelling, school, pond etc. This

database was interrogated to identify domestic properties, critical infrastructure and non-domestic properties for use during the Multi-Criteria Analysis stage.

Critical Infrastructure

Critical infrastructure properties are those properties identified as having a greater cost or impact on the community in the event of them being affected by flooding. This cost can be based on the number of people in a property, emergency services, utilities and the possibility of pollution. Those properties identified as critical infrastructure are listed below:

- Education Premises
- Hospital /Surgery / Health Centre / Residential Care Home
- Emergency Service Fire / Police / Ambulance / Response Centre
- Water / Wastewater Treatment Works
- Pumping Station
- Gas / Electrical Infrastructure Refinery / Power Station / Sub-station
- Telecommunications Infrastructure
- Landfill Site / Waste Licensed Site / Radioactive Site / Integrated Pollution Prevention and Control (IPPC)

Domestic Properties

All those properties listed as "dwelling" within the property point database were identified. All domestic properties were then divided into their property type (detached, semi-detached, terrace or flat) using the "house type" provided in the property point database.

Non-Domestic Properties

Property points not previously classified as domestic or critical were then analysed to identify non-domestic properties. These include shops, hotels, factories and playing fields etc. It should be noted that the NRD property database also contains locations such as ponds, farming or post-boxes but these have not been included within the strategic assessment.

Transportation Infrastructure

Transportation information was taken from the NRD which defines roads as A Roads, B Roads, Local Streets, Minor Roads, Motorways and Private Roads.

Land and Public Open Space

Land and public open space information was obtained from Natural England. This data lists all statutory areas, such as Sites of Special Scientific Interest (SSSIs), Special Areas of Conservation (SACs) and city and county wildlife sites. A full list is shown below:

- Special Area of Conservation (SAC)
- Special Area of Protection (SPA)
- RAMSAR Site
- Site of Special Scientific Interest (SSSI)
- County & City Wildlife Site
- County & City Nature Reserve
- RSPB Reserve

- Ancient Woodland, Fens & ESAs
- World Heritage Site
- English Heritage Site
- National Park
- County Park
- Parks and Gardens of Special Historical Interest
- Scheduled Ancient Monuments (SAMs)
- Agricultural Land Classes

Cultural Receptors

Listed buildings, conservation areas and Article 4 Definitions were obtained from the NRD.

3.2.9 Multi-Criteria Analysis (MCA) Methodology

Introduction

Multi-Criteria Analysis is a scoring and weighting methodology by which the impact of flooding on a wide range of receptors can be evaluated. It is frequently used in conjunction with benefit cost analysis to prioritise and determine investment strategies to mitigate the risk of flooding. MCA allows for the comparison of severity of flooding between regions based upon the perceived value of buildings, infrastructure, commercial enterprise and services. The receptor types discussed above have been used within the MCA.

Multi-criteria can be adapted through the adjustment of weightings as required to reflect changing needs. This may be of particular concern where there are social, amenity or environmental factors considered to be important but where it is difficult to assign an economic value. For the Craven Arms SWMP, MCA has been used as a high level decision making tool to compare and prioritise wetspots. The MCA calculations are based on a flood susceptibility weighting multiplied by a weighting for each receptor type. The general format of the formulae used for the Craven Arms SWMP is:

MC Score = Number x Type Weighting x Flood Susceptibility Weighting

Type Weighting - Domestic Properties

The multi-criteria scoring system for domestic properties is:

MC Score = Number of Properties x Type Weighting x Social Class x Flood Susceptibility Weighting

The Type weighting has been set to 2.34 to reflect the average occupancy rates within properties across the United Kingdom. The MCA in this case reflects the number of people affected by flooding. In addition, a social class weighting can be applied to each domestic property although this has not been used in this case.

Type Weighting - Commercial Properties

MC Score = Number of Properties x Type Weighting x Flood Susceptibility Weighting

The property types and associated weightings are based upon the Multi-Coloured Manual (MCM) and include a range of commercial categories which are shown in Appendix C.

Type Weighting - Critical Infrastructure

MC Score = Number of Items of Critical Infrastructure x Type Weighting x Flood Susceptibility
Weighting

The type weightings include a range of categories which are shown in Appendix C.

Type Weighting - Transport Infrastructure

The type weighting for the impacted roads has been based on their designation; the categories including weightings are shown in Appendix C.

It has been assumed that roads within the shallow zone only (depths up to 300mm) will remain passable to vehicular traffic; consequently these have been assigned a weighting equal to ¼ of the "deep" weighting. For example, an A-road within a deep zone will have a weighting of 400, but an A-road within the shallow zone will have a weighting of 100.

Type Weighting - Land and Public Open Space

The multi-criteria scoring system for Land and Public Open Space is:

MC Score = Area x Type Weighting x Flood Susceptibility Weighting

The type weightings include a range of categories which are given in Appendix C.

The score for land and public open space is based on the size of the area rather than the number of receptors within the wetspot.

Type Weighting - Cultural Receptors

MC Score = Number of Receptors x Type Weighting x Flood Susceptibility Weighting

Any building designated as a listed building is assigned a type weighting of 1.

3.2.10 Flood Susceptibility Weighting

The FMfSW was used to assign a surface water flood risk weighting score to each flood receptor described above. Any receptor falling within the 0.5% AEP (1 in 200 annual chance of flooding in any given year) shallow zone was assigned a susceptibility score of 1, while receptors in falling within the 0.5% AEP (1 in 200 annual chance of flooding in any given year) deep zone were assigned a susceptibility score of 2. Therefore, the higher the susceptibility score, the greater the risk of surface water flooding of that receptor.

3.2.11 Area Adjustment

The MCA score was divided by the area of the wetspot in order to provide an unbiased score.

3.2.12 Influence of Historic Incidents

In order to reflect the weight that historic events have on the prioritisation of wetspots, a rank score was assigned based on the number of flood incidents recorded in the wetspot. This was then used as a multiplier for the MCA rank to give an overall priority score.

3.2.13 Craven Arms Wetspots

Using the process outlined above, a total of 7 wetspots were identified. The definition of the wetspots was based upon historical flood records and the revised watercourse. Four of the wetspots relate specifically to the flooding of the local road network within Craven Arms. The wetspots are shown in Figure 3-2.

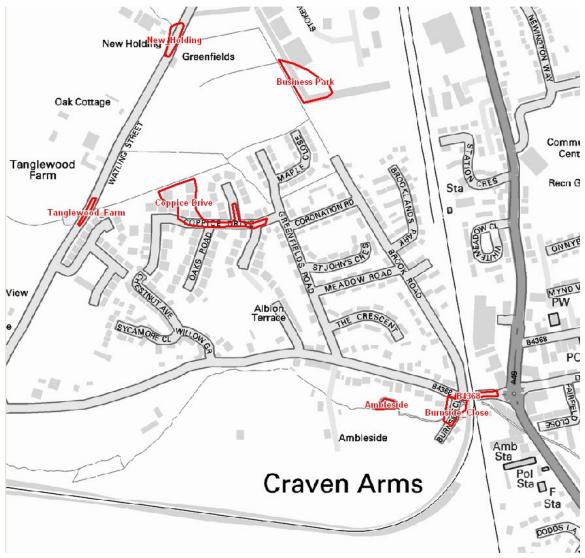


Figure 3-2 Identified Wetspots in Craven Arms

Following their identification, the MCA was then carried out to identify those wetspots with the highest score, and hence, highest vulnerability to surface water flooding. From these wetspots, three have been prioritised based on their MCA score and have been progressed for specific comment in the optioneering stage. These three are:

- Coppice Drive
- New Holding and Tanglewood Farm
- Burnside Close

3.3 Detailed Assessment

Risk Assessment Phase; Undertake detailed Assessment

3.3.1 Craven Arms Modelling

Background

Craven Arms is characterised by a series of tributaries which drain from the west, through the town and into the River Onny. The tributaries are all unnamed. These tributaries drain from the sloping hills to the west of the town, which are underlain by Jurassic Lias. Some of these tributaries connect with each other within the town before draining out to the River Onny.

To identify potential flood risk areas hydrodynamic models were developed of the tributaries and also for the section of the River Onny that runs north south parallel to the town. Hydrological inflows were developed using methods set out in the Flood Estimation Handbook and its subsequent updates. 1D hydraulic models based on topographic survey of the watercourse (inbank only) were constructed using ISIS. The models of individual tributaries were developed separately, and eventually combined with each other and with the model of the River Onny. Design events for the 1% AEP (1 in 100 chance of occurring in any given year) event were subsequently simulated using the hydraulic model.

The response time of the River Onny is much longer than that of its tributaries that drain through Craven Arms. Response times are dependent on the magnitude (return period) and duration of the storm event, as well as the wetness of the catchment at the commencement of the storm.

The FEH and ReFH methods provide estimates of the time-to-peak flow, which is a measure of catchment response. For a catchment wide event of duration 10 hours, the peak flow on the River Onny would occur after 11 hours whilst the tributaries would peak after approximately 8 hours. This duration gives the largest possible flow for that return period event on the Onny catchment i.e. it is the 'critical' duration. For a catchment wide event of 3 hours (the 'critical' duration on the tributaries) the peak flow on the River Onny would occur after 8 hours whilst the tributaries would peak after approximately 4 hours. This indicates that an expected 4 hour delay between the peak flow from the tributaries and the peak flow from the Onny would be expected regardless of storm duration.

However, as the flood hydrograph is routed through the tributaries, various hydraulic effects occur that mean the peak flow and peak level do not occur at the same time downstream. This is demonstrated by the hydraulic models. Thus, the Onny tributaries draining through Craven Arms actually peak in terms of level at the same time as the River Onny.

The 'watercourse identifier' code has been specifically generated for the purpose of the hydraulic modelling and reporting.

The Craven Arms model consisted of the Onny watercourse and five tributary watercourse sections. Table 3-5 summarises the modelled watercourses.

Watercourse Identifier	Name / Description	
ONNY01	Main River Onny watercourse	
ONNY02	Unnamed watercourse running west to east on the southern edge of the town, draining to the River Onny	

ONNY03	Unnamed watercourse branching from ONNY02 at Market Street, draining to the River Onny upstream of ONNY02
ONNY04	Unnamed watercourse running west to east on the northern edge of the town, draining to the River Onny
ONNY05	Unnamed watercourse running west to east just south of ONNY04, and connecting to ONNY04 at the northern end of Brook Road
ONNY06	Unnamed watercourse connecting to ONNY05 from the north at the northern edge of Maple Close

Table 3-5 Watercourse identifiers and descriptions associated

A seventh unnamed watercourse (ONNY07) was not modelled explicitly but was included as a direct inflow to the hydraulic model.

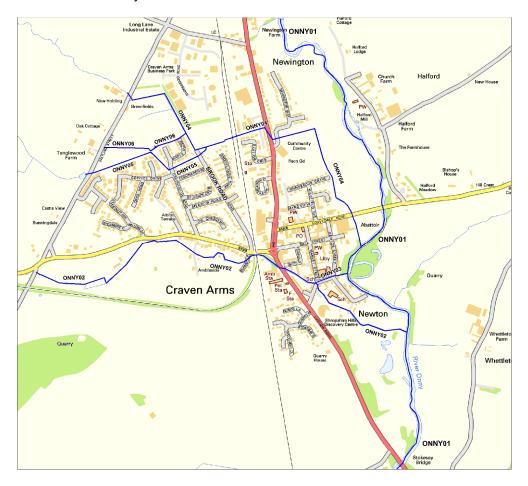


Figure 3-3 Watercourse Locations in Craven Arms

3.3.2 Hydrological Assessment

Design event inflows were generated using standard methods set out in the Flood Estimation Handbook and its subsequent updates. The estimation process involved two stages – the estimation of peak flows and the generation of a suitable hydrograph for each inflow boundary (which was scaled to the associated peak flow estimate).

Initially, the various sub-catchments draining the watercourses of Craven Arms were identified with the aid of the FEH CD-ROM. These sub-catchments in general corresponded with the watercourses identified in Table 3-6. However, some watercourses do not have selectable catchments on the FEH CD-ROM, and some watercourses do not have definable contributing catchments.

Peak flows for a range of return periods were estimated using the FEH Statistical Method at the upstream and downstream limit of the River Onny modelled section and at the upstream limits of three modelled tributaries. Peak flows for a fourth un-modelled tributary were also estimated at its downstream limit. The upstream limits were chosen as peak flow estimation points for the smaller tributaries since the FEH CD-ROM did not provide accurate representation of the drainage paths through the town (due to re-routing and culverting of its watercourses).

Since the River Onny was not gauged at the time of the study, data from donor gauges were used to develop the peak flow estimates. The QMED values for the tributaries were developed from a catchment descriptor regression equation, since the catchment areas were too small to apply any of the possible donor sites. Table 3-6 provides peak flow values at a range of return periods for the relevant flow estimation points (FEPs).

% Annual Exceedance	River Onny	River Onny	N/A	N/A	N/A	N/A
Probability (1 in x chance of flooding in any year)	ONNY01 - U/S	ONNY01 - D/S	ONNY02	ONNY04	ONNY05	ONNY07
50% (2)	27.9	28.6	0.41	0.16	0.16	0.16
20% (5)	39.3	40.3	0.59	0.22	0.24	0.23
10% (10)	48.0	49.2	0.73	0.28	0.29	0.28
5% (20)	n/a	n/a	0.89	0.34	0.36	0.34
4% (25)	60.8	62.4	0.94	0.36	0.38	0.37
2% (50)	72.2	74.0	1.14	0.44	0.46	0.44
1.33% (75)	79.7	81.7	1.27	0.49	0.51	0.49
1% (100)	85.4	87.6	1.38	0.53	0.55	0.53
0.5% (200)	100.9	103.4	1.66	0.63	0.66	0.64
0.2% (500)	n/a	n/a	2.12	0.81	0.85	0.82
0.1%(1000)	147.8	151.5	2.55	0.98	1.02	0.99

Table 3-6 Peak flow estimates for River Onny and tributaries

Hydrographs were generated using the Revitalised Flood Hydrograph (ReFH) rainfall-runoff method. This involved selecting the catchments for each tributary inflow using the FEH CD-

ROM, extracting the catchment descriptors, and importing these into the ReFH unit within ISIS in order to calculate the hydrograph.

The resulting hydrograph was subsequently scaled to the required peak flow. The storm duration was determined as the most appropriate for the tributary watercourses. In some cases, the tributary catchment was not selectable on the FEH CD-ROM due to its small size. Where this occurred, catchment descriptors were transferred from adjacent/similar catchments and the catchment area was determined from contour maps.

3.3.3 ISIS TUFLOW Model

Model Extents

Each hydraulic model was developed individually in the first instance. No structures were included, and initial conditions were generated with the minimum flow possible that allowed the hydraulic model to run. Due to the small design flows associated with the smaller tributaries, many of the minimum flows were in excess of the lower return period design flows. Once stable initial conditions had been generated, the various structures were added in sequence (the approach to modelling culverts and bridges was chosen based on the geometry, dimensions and expected hydraulic behaviour of the structure).

Once the in-bank model had been completed and was running in a reasonably stable state, it was connected to a 2D domain using TUFLOW. The connectivity between the 1D and 2D model was achieved by using the surveyed data to define bank heights and the linear spills between the channel and the floodplain.

The final ISIS-TUFLOW linked model was used to simulate the 1% AEP (1 in 100 chance of occurring in any given year) event, and to subsequently map and assess the flood risk throughout Craven Arms from fluvial flooding.

Modelling Issues

Since some of the watercourses draining through the town are culverted, it is difficult to determine the exact position of some of the connections. In particular, it was assumed in the hydraulic model that the connection between ONNY05 and ONNY04 occurs immediately downstream of the culvert inlet of ONNY04. It was also assumed that the ONNY04 culvert (from its inlet at the northern end of Brook Road to its outlet east of the recreation ground) followed the route as described by SC and STW databases. Furthermore, and due to incomplete CCTV survey of this culvert, the dimensions of the culvert were assumed to be constant, as was the gradient of the invert.

Model Verification

Flooding has occurred in Craven Arms. Although no historic outlines are available, anecdotal evidence of flooding was provided for a number of locations. No assessment of the rain event which generated flooding in these locations has been undertaken although the locations are within the modelled 1% AEP (1 in 100 chance of occurring in any given year) flood outline.

3.3.4 Model Results

There were no major flooding issues uncovered through the hydraulic modelling, and those that were highlighted had already been identified prior to the study. The most pertinent issues to note are:

Potential for blockages of debris screens/culvert inlets

- Siltation of watercourses, particularly in the lower reaches of the tributaries
- Back-flooding from the River Onny when levels are high, or backing up of tributaries due to closed flap valve

Flood depth and hazard maps for the modelled events are given in Appendix B.

3.4 Flood Hazard Maps

Risk Assessment Phase; Map and Communicate Risk

Flood depth, velocity and flood hazard information has been produced for Craven Arms based upon the ISIS TUFLOW models defined above.

Flood hazard is an important factor in the assessment of flood risk and evacuation of the general public. Three categories of flood hazard have been identified in the DEFRA / Environment Agency Documents: Flood Risk Assessment Guidance for New Development¹⁵, (DEFRA Report FD2320) and Flood Risks to People Methodology¹⁶ (DEFRA Report FD2321). These are "Danger for All", "Danger for Most" and "Danger to Some". The equation below gives the relationship between hazard, depth, velocity and debris:

 $H = (v+0.5) \times d + Df$

Where: H = hazard

v = velocity d = depth

Df = 0.5 for d < 0.25mDf = 1.0 for d > 0.25m

The mapping presented in the SWMP has been based upon the following thresholds, taken from DEFRA Report FD2320:

Danger to Some Category 1 H > 0.75
Danger to Most Category 2 H > 1.25
Danger to All Category 3 H > 2.00

It is noted that DEFRA Report FD2321 places a different hazard rating at the transition to Category 3; the change occurs at 2.0 in FD2320 and 2.5 in FD2321. This will have a significant impact on the interpretation of the results for the SWMP as the results presented are conservative. The information for each of the wet spots identified for the optioneering stage is:

Coppice Drive

Flooding is generated from over topping of the right bank of the watercourse in the field to the north of Coppice Drive. This low point in the bank allows flood waters to flow overland and onto Coppice Drive. The depth of flooding is less than 100mm.

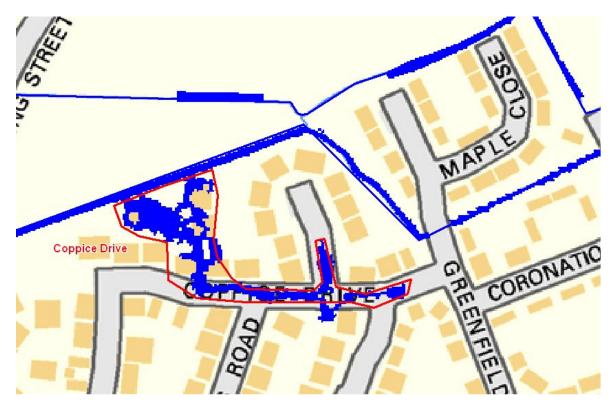


Figure 3-4 Flooding at Coppice Drive

New Holding and Tanglewood Farm

At these locations the culverts beneath Watling Street have insufficient capacity to convey the 1% AEP (1 in 100 chance of occurring in any given year) event. As a result the floodwaters build up and overtop Watling Street, and result in the road being flooded. The depth of flooding is less than 100mm.

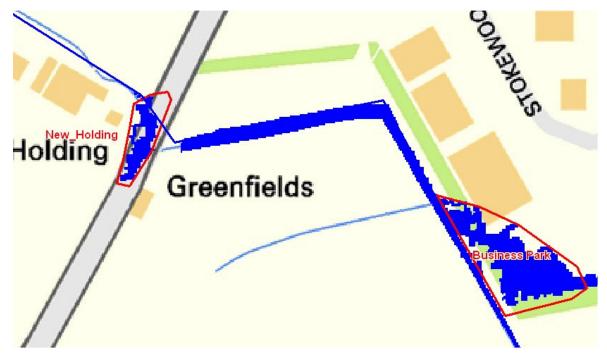


Figure 3-5 Flooding at New Holding

Burnside Close

The runoff from the natural catchment and the modelling of the watercourse undertaken does not indicate any flooding occurring at this location. However, residents confirmed that some properties were flooded or close to flooding in summer of 2007, although the capacity of the culvert appears to convey the 100 year storm event. Further investigation is required to ascertain what additional flows could be entering the system, particularly from the water off the Craven Centre.

4 Phase 3 – Options

4.1 Identify Measures

Options Phase; Identify Measures

4.1.1 Approach

The options that will be evaluated in this section are based upon employing the most appropriate techniques for the various sites. Where possible, the use of sustainable drainage systems (SuDS) and surface water reduction strategies has been promoted over hard infrastructure alternatives such as the upgrading of existing piped drainage systems. The key constraints associated with the implementation of all of the options are space and cost.

The street environment is also a constraint in terms of installing and improving drainage infrastructure. Within these areas techniques including permeable paving, filter drains, and road side rain gardens may be suitable; these methods are discussed further in the following sections.

4.1.2 Potential Mitigation Measures

The following sections discuss the potential measures that could be implemented in Craven Arms in order to mitigate surface water flooding.

Improved Maintenance

This measure involves increasing the level of maintenance of the existing drainage infrastructure to help ensure that any blockages, as a result of excess vegetation or deposition, will not reduce the hydraulic capacity. This will apply to the public drains, watercourses, highway gullies, storm and foul sewers.

Maintenance works include regular inspections of assets, cutting, mowing, pruning, jetting and clearance of debris, gravel and siltation where required. The objective of these works would be to reduce the amount debris available to block, constrain or otherwise impair the capacity surface water drainage assets.

Improved maintenance also assumes the enforcement of any notices served under the Land Drainage Act¹⁷. The advantages and disadvantages of improving the maintenance regime are given in Table 4-1.

Measure	Advantage	Disadvantage
	Clearance of drains will ensure that water drains optimally at the design capacity.	
Improved Maintenance	Regular and effective maintenance and record keeping could help to support flood defence funding decisions.	Increased inspection frequency and maintenance tasks will have increased cost and time
	Regular maintenance is more likely to result in local pride and ownership whereby communities want to look after their assets	implications

Table 4-1 Improved Maintenance Advantages and Disadvantages

Sustainable Drainage Systems (SuDS)

Attenuation Basins

An attenuation basin is a large area of ground laid to grass which is dry for the majority of the time and fills up with water during periods of heavy rainfall. Stored water is then released slowly. Permanent ponds may be incorporated towards inlets and outlets for visual amenity and settlement of silts. They can also act as offline storage structures when positioned alongside existing watercourses, which fill when river levels are high. This can help to alleviate pressure on the drainage network elsewhere in the catchment.

Swales

Swales are landscape elements designed to remove silt and pollution from surface runoff water. They consist of a drainage channel with gently sloped sides and filled with vegetation. The flow path along the wide and shallow ditch is designed to maximise the time water spends in the swale, which aids the trapping of pollutants and silt and reduces flood risk. A common application is around car parks or alongside roads, where substantial automotive pollution is collected by the paving and then flushed by rain. The swale can treat the runoff before discharging it.

Infiltration Basin

An infiltration basin is used to manage surface water runoff, prevent flooding and downstream erosion, and improve water quality. It is essentially a shallow artificial pond that is designed to infiltrate surface water though permeable soils into the groundwater aquifer. Infiltration basins do not discharge to a surface water body under most storm conditions, but can be designed with overflow structures (pipes, weirs, etc.) that operate during flood conditions.

Permeable Paving

Permeable paving systems are designed to allow water to infiltrate to the underlying granular sub-grade material and eventually provide local groundwater recharge. They provide significant benefits in relation to rainfall interception and the removal of surface water volume using the voids between the paving or infiltration through a permeable surface.

Road Side Rain Gardens

A road side rain garden system creates a chain of surface water storage areas each connected with a filter / French drain. Surface water is temporarily stored in the soil and granular layer at the base of the structure before being gradually released into the groundwater through infiltration into the ground below. Intentionally situated in roadside verges, they can provide areas of storm water infiltration and planting into the smallest of places. Road side rain gardens typically contain hydrophilic flowers, grasses, shrubs and trees.

Advantages and Disadvantages

The advantages and disadvantages of the above SuDS measures are summarised in Table 4-2.

Measure	Advantages	Disadvantages	
Attenuation Basins	Attenuation of storage of flood water Can manage the rate of runoff and reduce flooding caused by urbanisation. Encourage natural groundwater recharge	Potential health and safety implications of adding flood storage areas in and around urban areas and the need for warning requirements	
Swales	A decreased conveyance of overland flow of flood water toward an area with historical records of flooding. Can manage the rate of runoff and reduce flooding caused by urbanisation. Encourage natural groundwater recharge	Temporary closure of the areas during construction. Swales to route flow in to structures will need regular maintenance.	
Infiltration Basin	A decreased conveyance of overland flow of flood water toward an area with historical records of flooding. Manage the rate of runoff and reduce flooding caused by urbanisation. Encourage natural groundwater recharge	Temporary closure of the areas during construction. Usage dependent on underlying ground conditions / soil type Swales to route flow in to structures will need regular maintenance.	
Permeable Paving	Permeable paving surfaces have been demonstrated as effective in managing and reducing runoff from paved surfaces. Management of potential flooding at the source, 'upstream' of any high risk areas. Sustainable alternative to creating a larger capacity sewer network. Encourage natural groundwater recharge. Water treatment by pollutant removal. Reduces net volume required by the storm sewer system.	Construction within the road will lead to temporary road closures. High associated construction cost Can only be constructed on highways with low traffic volumes where speed restrictions not exceeding 30mph are present. Annual inspection of permeable pavement will be required.	
Roadside Rain Garden	Road side rain gardens have been demonstrated as effective in managing and reducing runoff conveyed by highway surfaces. Sustainable alternative to creating a larger capacity sewer network. Encourage natural groundwater recharge. Reduces net volume required by the storm sewer system. Contribution to aesthetic appeal and habitat in urbanised areas. Flexible for use in areas of various shapes and sizes.	Regular maintenance of vegetation, such as weeding, soil replacement and watering during dry periods. Inspection following large rainfall events. This includes clearing of the access channel from the road to the soil. Periodic replacement of planting is required.	

Table 4-2 Advantages and Disadvantages of SuDS Measures

4.1.3 Sub-Surface Drainage Network Improvements

Improvements to the drainage network could involve the upsizing of sewers / culverts, construction of off or on-line storage tanks etc. Their advantages and disadvantages are listed in Table 4-3.

Measure	Advantage	Disadvantage
Improve Sewer Network	Storage tanks control volume / rate of surface water entry into the network. Reduce surcharge risk of system. Increase capacity	Temporary closure of roads during construction causing disruption. Network improvements are generally expensive to carry out. Below ground constructions more costly in comparison with above ground works
		Problems passed downstream

Table 4-3 Advantages / Disadvantages of Network Drainage Improvements

4.1.4 Watercourse and Culvert Improvements

Watercourse improvements can involve bank raising, building of walls and increasing channel size, etc. Associated with watercourse improvements is the replacement of inadequate culverts. Their advantages and disadvantages are listed in Table 4-4.

Measure	Advantage	Disadvantage
Watercourse/ Culvert Improvements	Increases conveyance.	Can be expensive to carry out. Problems passed downstream

Table 4-4 Advantages / Disadvantages of Watercourse and Culvert Improvements

4.1.5 Property Level Protection

Property level protection incorporates resistance and resilience measures. Examples of resistance measures at a property level include flood boards for property access points, air brick covers, threshold raising and building 'skirt' systems. Property level resilience measures include replacing timber floors with waterproofed concrete, raising electricity points, replacing gypsum plaster with lime plaster and the use of metal and plastic fittings rather than chipboard or similar. The advantages and disadvantages of these systems are shown in Table 4-5.

Measure	Advantage	Disadvantage
Property Level	Will keep water wholly out of a property up to a given depth	Can be expensive, especially for prolonged flooding.
Resistance	Directly protects property therefore benefits are simple to determine	Can be complicated to fund and assign responsibility
Property Level Resilience Damage to the property is limited and residents remain out of their properties for less time		Measures can be more expensive than like for like non flood resilient products

Table 4-5 Advantages / Disadvantages of Property Level Protection

4.1.6 Planning Policy and Development Control

Planning policies can be used to set out a framework for best practice and also where work has shown that deviation from national guidance would be appropriate. Further detail and recommendations are set out in Sections 4.2.10 - 4.2.12.

Interim Guidance for Developers

Shropshire Council has produced a guidance document for developers setting out the Council's requirements for surface water management. Consultation on this document was closed in March 2011. It is the aspiration that this document will eventually be replaced by the proposed Water Management SPD.

Supplementary Planning Documents (SPDs)

Supplementary planning documents provide guidance on local planning matters. As they are not required to be listed in the Local Development Scheme, they can be brought forward as circumstances change. An SPD is subject to a process of consultation and engagement with relevant parties. They will take the form of:

- Masterplans
- Development briefs
- Issue based documents (provides additional information on a specific theme)
- Design Guides

Development Management Polices

Development Management Policies set out local authority detailed policies for managing development in the unitary area and support the core strategy.

Development Control

The role of development control is important in ensuring that planning regulations are followed correctly. For example, in certain circumstances, the paving over of areas greater than 5m² without planning consent is not permitted.

4.1.7 Campaigns and Communication

Raising awareness of surface water flooding and efficient communication of the associated risks and responsibilities are important elements in managing surface water flood risk. Further detail and recommendations are set out in Chapter 4.7

4.1.8 Measures Review

Table 4-6 sets out the applicability of the measures listed above for specific use within Craven Arms wetspots.

Action	Measure	Applicability in Craven Arms	Suitable Wetspots
CA1	Improved Maintenance	The 5 tributaries of the River Onny River Onny	All
CA2	Watercourse Improvements	Tributaries of River Onny	Coppice Drive New Holding and Tanglewood Farm Burnside Close

CA3	Improve Drainage Network	Requirement for further information on these potential assets and their current capacity/performance	All
CA4	Attenuation Basins	Not Applicable	
CA5	Swales	Green margins besides roads All where space is available.	
CA6	Infiltration Basin	Not Applicable.	
CA7	Permeable Paving	Not Applicable.	
CA8	Roadside Rain Garden	Many roads in Craven Arms have existing green space between the carriageway and property curtilages.	Majority, at least partially.

Table 4-6 Applicability of Measures in Craven Arms

4.2 Assess Options

Options Phase; Assess Options

This section of the report identifies the options available for the mitigation of surface water flooding in Craven Arms.

4.2.1 Priority Wetspots – Capital Works

Table 4-7 gives a description of the options identified. The nature, feasibility and benefits associated with each of the options are discussed in subsequent sections.

Option Reference	Option Name	Wetspot	Description	Justification
CA-1	Improve Maintenance	All	Implement effective maintenance regime for all existing drainage systems. Maintenance would include regular inspection, cutting / mowing / vegetation and clearance of debris as required.	This will reduce the potential for blockages by vegetation or deposition which could result in reduced hydraulic capacity.
CA-2	Watercourse Improvements	Coppice Drive	Raise land levels or reprofile the right bank of the channel	This will reduce the potential for flow entering Coppice Drive and adjacent areas during higher rainfall events, keeping flow within the channel and away from the urban area.

	Option Reference	Option Name	Wetspot	Description	Justification
	CA-3a	Culvert improvements	New Holding and Tanglewood Farm	Improve the conveyance and capacity of culverts to prevent flooding of Watling Street.	To assess the current capacity of the culvert to ensure ability to pass flow forward without flooding road.
	CA-3b	Culvert improvements	Burnside Close	Improve the conveyance and capacity of culverts to prevent flooding.	To assess the current capacity of the culvert to ensure ability to pass flow forward without flooding properties
	CA-9	Planning Policy & Development Control	All	Develop and implement planning policies and development control for any proposed developments.	Planning policy has a key role in guiding the principles of surface water management and ensuring that they are sustainable, appropriate and enforceable. Development control is important in ensuring that planning regulations are followed correctly.

Table 4-7 Craven Arms Wetspot Options

4.2.2 Non Priority Wetspots

For the wetspots which were not selected as top priority, the wider principles and non capital options set out in Sections 4.2.8 - 4.2.15 should be followed.

4.2.3 Assessment of Options - Non-Modelled Options

CA1 Improved Maintenance

Improved maintenance has not been modelled explicitly as to do this would require additional details on the extent and condition of the drainage network, and also the condition of the watercourses in order to assess the benefits in quantifiable terms

CA3b - Culvert Improvements – Burnside Close

The runoff from the natural catchment and the modelling of the watercourse undertaken does not indicate any flooding occurring at this location. However, residents confirmed that some properties were flooded or close to flooding in summer of 2007, although the capacity of the culvert appears to convey the 100 year storm event. Further investigation is required to ascertain what additional flows could be entering the system, particularly from the water off the Craven Centre.

4.2.4 Assessment of Options - Modelled Options

Methodology

In order to assess the technical viability of the options presented, the ISIS TUFLOW models were altered accordingly.

CA2 Watercourse Improvements – Coppice Drive

The modelling indicates that the flooding is generated from over topping of the right bank of the watercourse in the field to the north of Coppice Drive. This low point in the bank allows flood waters to flow overland and onto Coppice Drive and only occurs for return periods in excess of 1.33% AEP (1 in 75 chance of occurring in any given year). The depth of flooding is less than 100mm for the 1% AEP (1 in 100 chance of occurring in any given year) event.

Raising the level of the low point in the bank would keep the 1% AEP (1 in 100 chance of occurring in any given year) event in the channel and reduce flood risk to 5 properties and Coppice Drive. However, a detailed survey of the bank levels is required to fully determine the length of bank raising required.

The model has been re-run and indicates that if the flooding was prevented in this location the risk of flooding would not significantly increase, (< 100mm) to existing properties in other locations.

CA3a - Culvert Improvements - New Holding and Tanglewood Farm

At these locations the culverts beneath Watling Street have insufficient capacity to convey the 1% AEP (1 in 100 chance of occurring in any given year) event. As a result the floodwaters build up and overtop Watling Street, and result in the road being flooded. The depth of flooding is less than 100mm for the 1% AEP (1 in 100 chance of occurring in any given year) event.

Increasing the capacity of the culvert could reduce the flooding to Watling Street. However, the 100mm of flooding only occurs for events close to the 1% AEP (1 in 100 chance of occurring in any given year) and does not cause any disruption.

At New Holding minor flooding can be experienced to the outside of properties in the vicinity of the culvert.

4.2.5 Environmental Assessment

At this stage, an assessment of the impacts of each option on the environmental, amenity and cultural receptors has not been undertaken. As part of a pre-feasibility study, a review of the potential impacts, positive and negative, on these receptors must be carried out.

4.2.6 Economic Assessment

In order to justify and present a business case for a proposed scheme, an economic assessment is required. In line with the latest Defra guidance¹⁸ funding levels for a given scheme will relate directly to the number of households protected, level of damage prevented and the other benefits afforded by the scheme.

In a change from previous protocol, grants for surface water management and property level protection schemes will also be available. Where full funding for a scheme is not available, this new approach clarifies how much additional funding need be sourced or by how much the project costs need to be reduced. This contributes to meeting the recommendation from the Pitt Review which states that 'government should allow and encourage communities to invest in measures to protect them, so that more can be done whilst giving communities a bigger say'.

Further work will be required to undertake this economic assessment which will determine the costs and benefits associated with each proposed option.

Costs

The costs of providing the options have been estimated from industry standard pricing methods and are for indicative purposes only to be compared with the potential benefits derived. The costs are a guide as to the potential capital costs for implementation of the scheme only. As a result, costs have been provided as cost bands, reflecting the strategic nature of the SWMP study and options identification:

- Costs do not include provisions for consultancy, design, supervision, planning process, permits, environmental assessment or optimum bias.
- No provision is made for weather (e.g. winter working).
- No provision is made for access constraints
- Where required, it will be stated if costs include approximate land acquisition components.
- No operational or maintenance costs are included.
- No provision is made for disposal of materials (e.g. for flood storage or soakaway clearance).

Benefits

The benefits for any option have been derived by using the strategy level project appraisal method of calculation property damages in the DEFRA multicoloured manual.

4.2.7 Results

CA2 Watercourse Improvements – Coppice Drive

Assuming the bank needs to be raised by 0.45m over a length of 500m with a 2m crest width the estimated cost would be about £25,000.

In addition to the above capital cost the raised bank will need to be maintained for the 100 year lifetime. Assuming £100/year = £10,000

Total costs = approximately £35,000

The annual average damages based on moving the flooding from a 75 year flood to a 100 year flood for 20 properties would be approximately £60,000.

The benefit to cost ratio is therefore 1:1.6

With the above positive ratio it is recommended that this option is taken forward.

CA3a - Culvert Improvements - New Holding and Tanglewood Farm

With the costs of replacing a culvert under a main road and the compared to the marginal benefits it is recommended that this option is not taken forward.

CA3b - Culvert Improvements - Burnside Close

The runoff from the natural catchment and the modelling of the watercourse undertaken does not indicate any flooding occurring at this location. It is recommended that further investigation is undertaken to ascertain the condition of the culvert to identify the likelihood that blockages could occur and a connectivity survey to identify the anecdotal evidence that additional surface water flows could be entering the system. It is estimated at this time that the CCTV, condition and connectivity survey and subsequent model amendments and reporting could be undertaken for about £10,000.

The above modelling will show the extent of flooding and therefore the damages which could be prevented.

4.2.8 Non Capital Options

This chapter considers the non capital options that could be implemented in Craven Arms. They are discussed under the following headings:

- Data and Asset Management (Section 4. 2.9)
- Planning Policy (Sections 4.2.10 4.2.12)
- Development Control (Section 4.2.13)
- Campaigns and Communication (Section 4.2.14)
- Emergency Planning (Section 4.2.15)

4.2.9 Data and Asset Management

Shropshire Council should ensure that it keeps up to date with current guidance concerning the development and maintenance of asset registers. Shropshire Council is currently using GIS to assimilate existing information and this should be continued. As the database develops, Shropshire Council will be in a position to identify those assets which they consider critical.

In addition, opportunities should be sought to obtain additional data on the drainage network to improve understanding. This may include new surveys, condition assessments and capacity analysis for example.

4.2.10 Planning Policy - Existing

Planning policy has a key role in guiding the principles of surface water management and ensuring that they are sustainable, appropriate and enforceable. There is one key document locally which discusses surface water management in relation to planning policy.

Core Strategy

The Shropshire Council Core Strategy¹⁹, published in February 2010 includes Policy CS18 Sustainable Water Management which states in relation to surface water management, that:

All development within local surface water drainage areas, as identified by the Water Cycle Study, and any major development proposals, demonstrate that surface water will be managed in a sustainable and coordinated way. Proposals should be supported by either a Surface Water Management Statement or Plan, depending on the scale of the development;

All developments, including changes to existing buildings, include appropriate sustainable drainage systems (SuDS) to manage surface water. All developments should aim to achieve a reduction in the existing runoff rate, but must not result in an increase in runoff

Further guidance on designing safe developments, surface water management and water efficiency will be provided in a Water Management SPD.

4.2.11 Planning Policy - Future

It is recommended that the policy CS18 from the Core Strategy is pursued.

SPD

The proposed future Water Management SPD should be used to communicate local solutions for mitigating any increases in surface water flood risk as well as adapting to the existing risks. The SPD should make use of the wide evidence base collected as part of the Local Development Framework and consequently share this with planning applicants, the development industry and the community. The Planning Advisory Service²⁰ notes the following benefits to addressing sustainable development through SPDs:

Sustainability SPDs can address sustainable development and climate change by:

- Providing more detail on policies in the core strategy;
- Giving local evidence and guidance to applicants on the requirements and opportunities in an area;
- Being flexible enough to account for changing local, regional and national policies;
- Helping development management officers implement strategic policies;
- Forming the basis for collaboration and internal training with officers, councillors and external partners; and
- Making the case for sustainable development by outlining the benefits to developers and the community.

Local Flood Risk Management Strategy (LFRMS)

The FWMA states that a LFRMS must contain certain information and draft guidance was produced by the Local Government Association (LGA) in February to assist LLFAs in producing the first round of local FRM strategies²¹. The local FRM strategy will specify the following:

- The risk management authorities in the LLFA area and what flood and coastal erosion risk management functions they may exercise in relation to the area. It will be important for the local strategy to identify any special arrangements agreed in the area where functions normally carried out by one authority are done by another.
- The objectives for managing local flood risk. These should be relevant to the circumstances of the local area and reflect the level of local risk. The Regulations have a narrow scope focussing on identifying and addressing 'significant' flood risk. The scope of the local FRM strategy is not specified in FWMA and can be much wider to reflect the local circumstances.
- The measures proposed to achieve the objectives.
- How and when the measures are expected to be implemented.
- The costs and benefits of those measures and how they are to be paid for.
- The assessment of local flood risk for the purpose of the strategy. In the first instance it is likely that the LLFA will use the findings from the PFRA and any other studies that are available, such as Catchment Flood Management Plans and Strategic Flood Risk Assessments. The strategy can identify gaps in understanding of the local flood risk and specify what actions need to be taken to close these gaps.

- How and when the strategy is to be reviewed. A review cycle is not specified, so it is up to the LLFA to decide what is appropriate. It may be advisable to link it to the cycles for the Flood Risk Regulations outputs.
- How the strategy contributes to the achievement of wider environmental objectives

The LFRMS must consider a full range of measures including resilience and other approaches which minimise the impact of flooding. It must also interact with the National Flood and Coastal Erosion Risk Management strategy (published May 2011)²² whilst maintain distinct objectives relevant to the local community.

The National strategy sets out long-term objectives for flood and coastal erosion risk management and how these will be achieved. The LGA draft LFRMS guidance is to be updated in line with this recent publication. In guiding the LFRMS, the national strategy aims to improve the communities who are at greatest risk. The strategy should also aim to encourage more effective risk management by enabling people, communities, business and the public sector to work together to:

- Ensure a clear understanding of national and local flood and erosion risks in order to effectively prioritise investment in risk management;
- Make clear and consistent risk management plans for risk management so that communities and businesses can make informed decisions;
- Encourage innovative management of flood and coastal erosion risks taking account of the needs of communities and the environment;
- Support communities in their response to flood warnings whilst also ensuring that emergency responses to flood incidents are effective;
- Assisting communities with rapid and effective recovery post flooding.

The LLFA has a duty to maintain and monitor the LFRMS.

4.2.12 Planning Policy - Specific

The following specific policies for Craven Arms should be considered as part of the SPD or future Development Management Policies:

Definition and maintenance of blue and green corridors

Efforts should be made and opportunities taken to create additional and protect the existing blue and green corridors. This will incorporate de-culverting of watercourses, protection of the natural floodplain and seeking ways to link existing areas.

Regular and effective maintenance of watercourses

All watercourses should be inspected and maintained regularly to ensure that they are free of debris. Any structures on or in the watercourse should also be regularly inspected and maintained. Any known restrictive points in the system should be proactively inspected prior to significant rainfall events.

4.2.13 Development Control

Planned New Development

Although the level of planned development at present appears low, due attention should be paid to that which is planned and also to the potential for windfall sites. It is also highlighted that the cumulative impacts of piecemeal development can also be significant.

Existing Shropshire Council Guidance

Shropshire Council has produced an interim guidance document for developers setting out the Council's requirements for surface water management. Consultation on this document was closed in March 2011. This document will eventually be replaced by the proposed water management SPD. Shropshire Council should be consulted with reference to the key guidance points from this document which fall under the heading of:

- Runoff Rates; considering new development and re-development
- Surface water drainage; disposal methods, network requirements, ownerships and responsibilities
- SuDS; location, capacity, maintenance and responsibilities
- Designing for exceedance: principles and assessment of routes
- Role of river corridors

Proposed Additional Guidance

It is recommended that the following additional development guidance is provided:

- Information should be provided on any contributions required for strategic measures or local schemes. Refer to Section 4.2.6 (economic assessment) for information on funding protocol.
- Information on any planned deviation from national guidance, permitted development rights or Article 4 Directions.
- Who should be consulted on new development and links to the asset register required under the FWMA in order to clarify ownership and responsibility.
- Use of the wetspots identified in this SWMP to further guide site specific flood risk assessments.
- How to generate / where to find information on SuDS suitability and proposals. For example CIRIA guidance, Buildings Regulations, ground investigations.

SuDS Specific Guidance

As well as the interim guidance produced by Shropshire Council, the following should be consulted and adhered to where necessary.

Standards and Regulations

The existing CIRIA SuDS guidance (SuDS Manual²³, Preliminary Rainfall Runoff Management for New Development²⁴, Model Agreements and Interim Code of Practice for SuDS²⁵) are referenced in the Shropshire Council guidance and provide a useful starting point for promoting SuDS uptake in Craven Arms.

Following the Flood and Water Management Act, Defra is developing national standards for the design, operation and maintenance of SuDS which will set out the criteria on which the type of drainage appropriate to any given site or development can be determined. These national

standards will, however, make allowance for local conditions and take into account the costs and benefits of SuDS. These standards will be consulted on prior to their publication; consultation. Following this, the requirements of the Flood and Water Management Act relating to sustainable drainage are not expected to come into effect before October 2012.²⁶

Adoption

The Flood and Water Management Act introduces the concept of a SuDS Approving Body (SAB), to be constituted by unitary authorities or county councils.

The role of a local SAB will be to approve local SuDS applications where construction work will have implications for a drainage system. They will apply strict standards that will achieve benefits for water quality as well as flood risk management. The SAB also has a duty to adopt SuDS providing they are constructed in accordance with the approved proposals and the system functions accordingly. As part of the approval process, the SAB can require a non-performance bond to be paid which would be refunded in full once the work was completed to the satisfaction of the approving body.

The Act also enables SABs to devolve the responsibility of SuDS adoption to other organisations such as land owners on the condition that all partners are in agreement.

This will ensure that the proposed ownership responsibilities are suitable and, in particular, that the responsibility for SuDS serving more than one property rests with an organisation that is both durable and accountable.

4.2.14 Campaigns and Communication

Alongside any capital schemes and proposed planning policies, there is a need to engage communities with the concept of surface water flood risk. Education is key to achieving this and, therefore, it is recommended that Shropshire Council, in conjunction with Craven Arms Town Council where appropriate, consider the following:

Raising awareness of the impacts of increased impermeable areas

Educate residents and businesses with regard to the impacts of increasing impermeable areas within their properties. Use this opportunity to encourage the minimisation of impermeable areas. In conjunction with this raise awareness of the STWL scheme for reduced sewerage charges which gives a 36% reduction if a property owner can demonstrate that no surface water drains to the public sewer system²⁷. Shropshire Council should also look for opportunities to provide subsidies for permeable materials and any national schemes to this effect.

The responsibilities of riparian owners

Raising awareness of the duties of riparian owners, who are the riparian owners and how failure to meet the requirements of riparian ownership will impact on the immediate and wider area.

Supporting community groups

Continued support of community groups and forums as well as looking to broaden their understanding of surface water flooding. Engage these groups to assist Shropshire Council by monitoring the local area for littering of assets, rising water levels etc.

Community flood plans

A community flood plan helps community members and groups plan how they can work together to respond quickly in the event of a flood. The Environment Agency has a guidance document for communities which is available on their website²⁸. A flood plan will:

- Improve communication and ensure the most appropriate people are involved at each stage
- Optimise resources
- Help share knowledge
- Clarify responsibilities
- Encourage involvement of volunteers
- Reduce damage and distress

Developer forums

Facilitate developer forums where necessary to consider cumulative impacts and strategic solutions, as well as opportunities to reduce local flood risk.

Cumulative benefits of individual actions

Increase the uptake of water butts by householders and businesses either by raising awareness of existing subsidy schemes or by developing a Shropshire specific scheme. This will, cumulatively, help slow runoff into the surface water system.

Encourage residents to 'green' their gardens and cartilages, again to slow the entry of water into the surface water network.

4.2.15 Emergency Planning

Multi Agency Flood Plan

The information provided in the SWMP, including outputs from the FMfSW, AStSWF and modelling should be used to assist in the future development and revisions of the Shropshire Multi Agency Flood Plan (MAFP) which Category 1 Responders (SC in this case) are required to produce²⁹. Specifically this will include identifying safe evacuation routes, meeting points, traffic management arrangements, shelters and reception centres, vulnerable people, critical infrastructure as listed in the MAFP checklist³⁰.

Environment Agency Flood Warning

Craven Arms is not currently within an Environment Agency flood warning area. The Environment Agency is, however, constantly upgrading its warning service and new areas are added regularly.

5 Phase 4 – Implementation & Review

5.1 Action Plan

Implementation & Review Phase; Prepare Action Plan

The final output from a SWMP is an action plan which sets out the tasks identified, the responsibility for leadership and the timescales. The tasks below are a summary of the actions developed throughout this SWMP report and therefore previous chapters should be consulted for further details. The Craven Arms action plan is set out in Table 5-1.

ID	Action	Lead Responsibility	Timescale
CA1	Implement an effective maintenance regime for all existing council-owned drainage systems. Maintenance would include regular inspection, cutting / mowing / vegetation and clearance of debris/de-silting.	Shropshire Council	Continuous
CA2	Investigate the viability of raising land levels against re-profiling the right bank of Coppice Drive. Includes a detailed design of watercourse improvements.	Shropshire Council	Medium Term
CA3a	Investigate the opportunity to improve the conveyance and capacity of culverts to prevent flooding of Watling Street.	Shropshire Council	Medium Term
CA3b	Investigate condition of culvert downstream to east of Burnside Close and verify anecdotal evidence of possible additional flows entering the watercourse to further determine risks along this watercourse.	Shropshire Council	Short Term
CA9a	Support and actively encourage Core Strategy Policy CS18	Shropshire Council	Immediate
CA9b	Ensure that any proposed actions, guidance and policies make appropriate links to the Craven Arms Place Plan.	Shropshire Council	Continuous
CA9c	Publish the proposed Water Management SPD	Shropshire Council	Short Term
CA9d	Write LFRMS ensuring consistency with the principles of the national strategy. Consider the need for scrutiny and consultation.	Shropshire Council	Short Term
CA9e	Review the most appropriate vehicle for implementing surface water drainage policies, noting that SPDs can only provide guidance rather than setting policy.	Shropshire Council	Short Term
CA9f	Monitor and maintain the Shropshire Council Interim Guidance	Shropshire Council	Immediate

CA10	All parties to understand the location of and status of their assets, so as to assist in the derivation of 'Critical' Assets.	Shropshire Council Severn Trent Water Environment Agency	Medium Term
CA11	Ensure duties of the SAB, when they arrive, are maintained either by Shropshire Council or by devolving the responsibility to an appropriate third party	Shropshire Council	Short Term
CA12	Enhance communication with communities to develop the notion of responsibility for and ownership of flood risk management.	Shropshire Council / Craven Arms Town Council	Short Term
CA13	Continue to develop and maintain the Shropshire Multi Agency Flood Plan (MAFP)	Shropshire Council	Immediate
CA14	Investigate feasibility and economics of property level protection in identified wetspots	Shropshire Council	Medium Term
CA15	Encourage the Environment Agency Flood to establish a flood warning area.	Shropshire Council / Craven Arms Town Council / Environment Agency	Immediate

Table 5-1 Craven Arms Action Plan

5.1.1 Additional Hydraulic Modelling

In future, if further flooding occurs, Shropshire Council should consider whether additional hydraulic modelling would be beneficial in assessing solutions and quantifying flood risk. This could include more detailed 2D rainfall modelling or modelling of the surface water drainage system including private and highway drains.

6 Conclusions and Recommendations

The key findings from this report are summarised below:

- A Surface Water Management Plan has been written for the market town of Craven Arms in Shropshire. This report presents the findings from all four phases of the SWMP process.
- The partners identified as part of the Craven Arms SWMP are Shropshire Council, Severn Trent Water and the Environment Agency. Data sharing and licensing agreements were put in place to facilitate data sharing between partners

Strategic Level Assessment

- A strategic level assessment was carried out using existing information concerning flood risk for the whole of Shropshire:
 - Craven Arms was ranked fourth in Shropshire by DEFRA in terms of susceptibility to surface water flooding
 - Craven Arms was identified in the former Shropshire Districts Level 1 SFRA, whereby the Environment Agency's national flood maps showed the extent of flooding from the River Onny which was mainly confined to the natural undeveloped flood plain.
 - The SFRA identified a concern with regard to a tributary discharging to the Onny downstream of the town centre, which was showing excessive flooding for the size of the channel indicated and causing a large area of Craven Arms to be defined as being at risk.
 - The Shropshire Water Cycle Study identified Craven Arms as highly susceptible to surface water flooding. Flood risk from the River Onny is a constraint to development planned to the east.
 - Shropshire Council has also received communication from local residents highlighting their concerns about flooding in Craven Arms
- Craven Arms was therefore progressed to the intermediate assessment phase.

Intermediate Assessment

- The intermediate assessment phase looked at flood risk in Craven Arms:
 - The majority of the reports attribute flooding to blockages of the surface water drains.
 - In July 2008, reports of drain blockages were made at locations close to the railway line on Clun Road, and also on the corner of Market Street between the school and the hotel. Although these were noted as blockages, these drains are part of the open watercourse system though Craven Arms rather than highway or surface water drains.
 - Fluvial flooding has also been reported at locations where watercourses pass under Watling Street to the west of Craven Arms.
 - The flood forum has also commented that the culvert underneath the railway has insufficient capacity and the problem has been compounded by the addition of a central strengthening pier. Network Rail, who inspect the culvert annually, has indicated that the strengthening pier was part of the original design and installed at the time of the original construction.

- There are no flooding reports associated with the Onny Meadows watercourse, which passes alongside the Shropshire Discovery Centre; the flood forum has recognised the need to improve maintenance of this watercourse.
- The culverts and bridge openings around the local school and hotel have also been observed as containing debris and being overgrown, which reduces the capacity of the watercourse.
- Residents confirmed that some properties were flooded or close to flooding in summer of 2007.
- No incidents of flooding from the River Onny have been reported.
- Around the railway bridge on Clun Road, two incidents have been reported which could be construed as sewer flooding. In summer 2007, flooding from a manhole cover at this location was reported. Previously, in August 2006, heavy rainfall has inundated the sewer system and lifted the drain cover approximately 100m from the Stokesay Hotel, again on Clun Road. The fact that these two reported incidents occurred in summer suggests that intense thunderstorms can quickly inundate the sewer system in Craven Arms. If such events follow a period of prolonged rainfall, as experienced in the summer of 2007, when water levels in the local watercourses are high, the sewer system may be unable to discharge. This would mean that the sewer system will reach capacity sooner, and sewer flooding could be a risk. Alternatively, the incidents may have resulted from blockages within the system.
- There are no reported incidences of flooding in Craven Arms due to groundwater.
- Surface water flood risk is highlighted in Craven Arms by both the AStSWF and FMfSW maps.
- The intermediate phase identified areas of higher risk, termed wetspots, within Craven Arms based on historical flood records and future flood risk to properties and infrastructure.
- A type weighting and flood susceptibility weighting were applied to each receptor group as part of a 'multi criteria analysis' (MCA). The MCA score was divided by the area of the wetspot in order to provide an unbiased score. A rank score was then assigned based on the number of flood incidents recorded in the wetspot which was used as a multiplier for the MCA rank to give an overall priority score.
- In total, seven wetspots were identified; nine due to historical flooding, and a further four with a likely future flood risk based on the FMfSW. Eight of these were progressed for detailed assessment:
 - Coppice Drive
 - New Holding and Tanglewood Farm
 - B4368
 - Business Park
 - Ambleside
 - Burnside Close
 - Tanglewood Farm
- From these wetspots, three have been progressed for specific comment in the optioneering stage. The three are:
 - Coppice Drive

- New Holding and Tanglewood Farm
- Burnside Close

Options Review

- The following potential high level mitigation measures were identified for further assessment:
 - Improved maintenance for all existing drainage systems. Maintenance would include regular inspection, cutting / mowing of vegetation and clearance of debris.
 - SuDS including attenuation basins, swales, infiltration basins, permeable paving, road side rain gardens
 - Raise land levels or re-profile the right bank of the channel along Coppice Drive
 - Improve the conveyance and capacity of culverts to prevent flooding of Watling Street and Burnside Close.
 - Planning Policy and Development Control employed for potential developments in Craven Arms.
- An ISIS TUFLOW model was developed for Craven Arms and used to identify baseline flood risk and subsequently used to assess the attenuation options:
 - There were no major flooding issues uncovered through the hydraulic modelling, and those that were highlighted had already been identified prior to the study.
 - Potential for blockages of debris screens/culvert inlets.
 - Siltation of watercourses, particularly in the lower reaches of the tributaries.
 - Back-flooding from the River Onny when levels are high, or backing up of tributaries due to closed flap valve.
 - Flooding is generated from over topping of the right bank of the watercourse in the field to the north of Coppice Drive. This low point in the bank allows flood waters to flow through the houses and onto Coppice Drive. The depth of flooding is less than 100mm.
 - At New Holding and Tanglewood Farm there are undersized culverts under Watling Street that have insufficient capacity to convey the 1% AEP (1 in 100 chance of occurring in any given year) event downstream. As a result the floodwaters build up and overtop Watling Street, and result in the road being flooded. The depth of flooding is less than 100mm.
 - At Burnside Close, the culvert is shown to have sufficient capacity for the natural upstream catchment; however, flooding was experienced in this location during 2007. The SWMP has identified the requirement to undertake a condition survey to identify the likelihood that the culvert could become blocked and a connectivity survey to confirm the anecdotal information that several large urban areas of southern Craven Arms contribute to flows experienced at the railway bridge. This new information would then be included within the existing model to derive an updated picture of the risk at this location and to derive options to reduce the risk.
- Both the Core Strategy and Craven Arms Place Plan indicate that surface water management is on the local agenda and further work should be done to consolidate this.
- The proposed Water Management SPD should be used to communicate local solutions for mitigating any increases in surface water flood risk as well as adapting to the existing risks.

- Shropshire Council has produced an interim developer guidance document for the management of surface water; this should be implemented as a specific SPD and Section 4.2 suggests some further points that could be incorporated.
- Section 4.2 also sets out a series of recommendations in respect of campaigns and communication including responsibilities and ownership, community flood plans and groups and developer forums.
- The existing Multi Agency Flood Plan should be kept live.
- A Local Flood Risk Management Strategy (LFRMS) for Shropshire should be prepared that is informed by national guidance and includes for the specific elements identified within this SWMP report and Shropshire's PFRA.
- Shropshire Council should keep informed of the developing SuDS guidance and protocols and ensure that all duties both for internally and for third parties are complied with.

7 References

¹ Sir Michel Pitt (2008) Learning Lessons from the 2007 Floods

² Department for Communities and Local Government (2010) Planning Policy Statement 25 Development and Flood Risk

³ Defra (2010) Surface Water Management Plan Technical Guidance

⁴ Making Space for Water; Taking for a new Government strategy for flood and coastal erosion risk management in England (2005)

⁵ West Midlands Regional Assembly (2007) – Regional Flood Risk Appraisal

⁶ West Midlands Regional Assembly (2009) - Regional Flood Risk Appraisal Update

⁷ Bridgnorth District Council (2007) Shropshire Districts Level 1 Strategic Flood Risk Assessment

⁸ Shropshire Council (2010) - Outline Water Cycle Study - Final Report

⁹ http://www.communities.gov.uk/planningandbuilding/planningsystem/planningpolicy/planningpolicyframework/

¹⁰ Environment Agency (2010) Preliminary Flood Risk Assessment (PFRA) Final Guidance. GEHO1210BTGH-E-E

¹¹ www.ciria.org.uk

¹² Water Industry Act 1991

¹³ The Water Industry (Schemes for Adoption of Private Sewers) Regulations 2011 - http://www.legislation.gov.uk/uksi/2011/1566/pdfs/uksi 20111566 en.pdf

¹⁴ Environment Agency Maintenance Programme 2010/2011

¹⁵ Defra and Agency (2005) Framework and Guidance for Assessing and Managing Flood Risk for New Development, Flood Risk Assessment Guidance for New Development, FD2320 Technical Report 2

¹⁶ Defra and Agency (2006) The Flood Risks to People Methodology, Flood Risks to People Phase 2, FD2321 Technical Report 1

¹⁷ Land Drainage Act 1991

¹⁸ Defra (2011) Flood and Coastal Resilience Partnership Funding – An Introductory Guide

¹⁹ Shropshire Council Core Strategy: Final Plan Publication. February 2010.

²⁰ Planning Advisory Service (2010) Using Supplementary Planning Documents to Address Climate Change Locally available at http://www.pas.gov.uk/pas/aio/553457. Accessed July 2011.

²¹ Environment Agency Guidance, available at http://learning.environment-agency.gov.uk/courses/FCRM/capacity/legal/responsibility 206.html. Accessed May 2011.

²² Defra and Environment Agency (23rd May 2011) The National Flood and Coastal Erosion Risk Management Strategy for England

²³ CIRIA SuDS Manual

²⁴ Preliminary Rainfall Runoff Management for New Development

²⁵ SuDS ICOP and model agreements CIRIA 2004 now superseded by SuDS Manual

²⁶ Local Government Group Alert 109/10 - Flood and Water Management Act (22 September 2010)

²⁷ http://www.stwater.co.uk/server.php?show=nav.6284

²⁸ http://publications.environment-agency.gov.uk/PDF/GEHO0111BTJK-E-E.pdf

²⁹ DEFRA, Civil Contingencies Secretariat and Environment Agency (2010) The National Flood Emergency Framework for England

³⁰ DEFRA, Civil Contingencies Secretariat and Environment Agency (2010) Checklist for Multi Agency Flood Plans

Appendix A Data Register

Document Reference	Source of Data	Data Flag (See Section 5.1)	Data Quality Score (See Section 5.1.2)	Incoming Data Supplied
INC001	Environment Agency	EA Local Data	2	EA Geostore – flood zones and defences, main rivers, historic flood maps, areas susceptible to SW flooding, detailed river network, railways, roads, designated sites, LiDAR files, Threshold & Wrackmarks, E-planning tool dataset
INC002	Severn Trent Water	Partner Organisation	2	GIS datasets of STW assets across Shropshire Towns study area
INC003	Environment Agency	EA Local Data	2	EA Geostore – National Receptor Database DatasetsVersion 1.0
INC004	Shropshire Council	Local Authority	2	Historical Flooding Data – GIS data from Shropshire Flood Forums
INC005	Severn Trent Water	Partner Organisation	2	AMP3 GIS datasets on CSOs, Pumping Stations and Balancing Ponds
INC006	Cambridgeshire County Council	Local Authority	1	Extract from glian Water LAMPS database 2003.
INC007	Environment Agency	EA Local Data	1	GIS dataset of the Detailed River Network and inspection reports for structures and bridges in three Shropshire Towns study area
INC008	Shropshire Council	Local Authority	1	Mapping including 50k, address point, aerial photography, historic mapping, Land use, mastermap and streetview mapping (in various forms for 3 Shropshire Towns)
INC009	Shropshire Council	Local Authority	1	GIS dataset of the six Shropshire Flood Forum Areas
INC010	Shropshire Council	Local Authority	1	GIS dataset of all Shropshire watercourses
INC011	Shropshire Council	Local Authority	1	Shropshire – historic flooding records
INC012	Shropshire Council	Local Authority	1	GPS data collated of Gully cleansing Activity
INC013	Shropshire Council	Local Authority	1	GIS Dataset of Points of Interest (crossing on rivers, etc)
INC014	Shropshire Council	Local Authority	3	Asset dataset of SC Assets as of October 2010 – limited entries
INC015	Shropshire Council	Local Authority	1	GIS datsets of Geological maps from Water Cycle Strategy Report
INC016	Shropshire Council	Local Authority	2	GIS datsets of areas at risk of SW flooding maps from Water Cycle Strategy Report
INC017	Environment Agency	Partner Organisation	1	Severn CFMP Policy Unit GIS files
INC018	Environment Agency	Partner Organisation	2	GIS dataset - Reservoirs in and near Shropshire

Source of Data	Data Flag (See Section 5.1)	Data Quality Score (See Section 5.1.2)	Incoming Data Supplied
Environment Agency	EA National Dataset	1	GIS dataset – Shropshire catchments.
Environment Agency	EA National Dataset	1	GIS dataset - Source Protection Zones – 50k
Environment Agency	EA National Dataset	1	GIS datasets of US Water Management
Highways Agency	External Data Provider	3	Available asset Data for the three Towns – including the M50 near Shifnal
Severn Trent Water	Partner Organisation	2	GIS dataset – further
Shropshire Council	Local Authority	2	Consultation document for Shifnal and Sheriffhales Area Site Allocations
Shropshire Council	Local Authority	2	Consultation document for Church Stretton Area Site Allocations
Shropshire Council	Local Authority	2	Former Bridgnorth DC – Level 1 SFRA
Telford & Wrekin Council	Local Authority	2	Level 2 SFRA
Shropshire Council	Local Authority	2	Map of flood forum areas
Shropshire Council	Local Authority	2	Former South Shropshire DC – Level 1 SFRA
Shropshire Council	Local Authority	2	Photos and drawing of culvert dimensions for Clun Road Railway Bridge
Shropshire Council	Local Authority	2	Photos and drawing of culvert dimensions for Clun Road Railway Bridge
Shropshire Council			
Shropshire Council	Local Authority	2	Comments on Report template
Shropshire Council	Local Authority	2	GIS dataset of Local Property Gazetteer for Shropshire - extract
Shropshire Council	Local Authority	2	GIS dataset of SC freehold in Shropshire
Shropshire Council	Local Authority	2	GIS dataset of substations within Shropshire Towns study areas.
Environment Agency	Partner Organisation	2	Revised LiDAR (Flown JUNE 2010) for Shifnal
Environment Agency	Partner Organisation	1	MORECS datasets Square 124 data from 1961 - 2010
	Environment Agency Environment Agency Environment Agency Highways Agency Severn Trent Water Shropshire Council Shropshire Council Telford & Wrekin Council Shropshire Council	Environment Agency EA National Dataset Highways Agency External Data Provider Severn Trent Water Partner Organisation Shropshire Council Local Authority Shropshire Council Local Authority Telford & Wrekin Council Local Authority Shropshire Council Local Authority	Environment Agency EA National Dataset 1 Highways Agency External Data Provider 3 Severn Trent Water Partner Organisation 2 Shropshire Council Local Authority 2 Shropshire Council Local Authority 2 Shropshire Council Local Authority 2 Telford & Wrekin Council Local Authority 2 Shropshire Council Local Authority 2

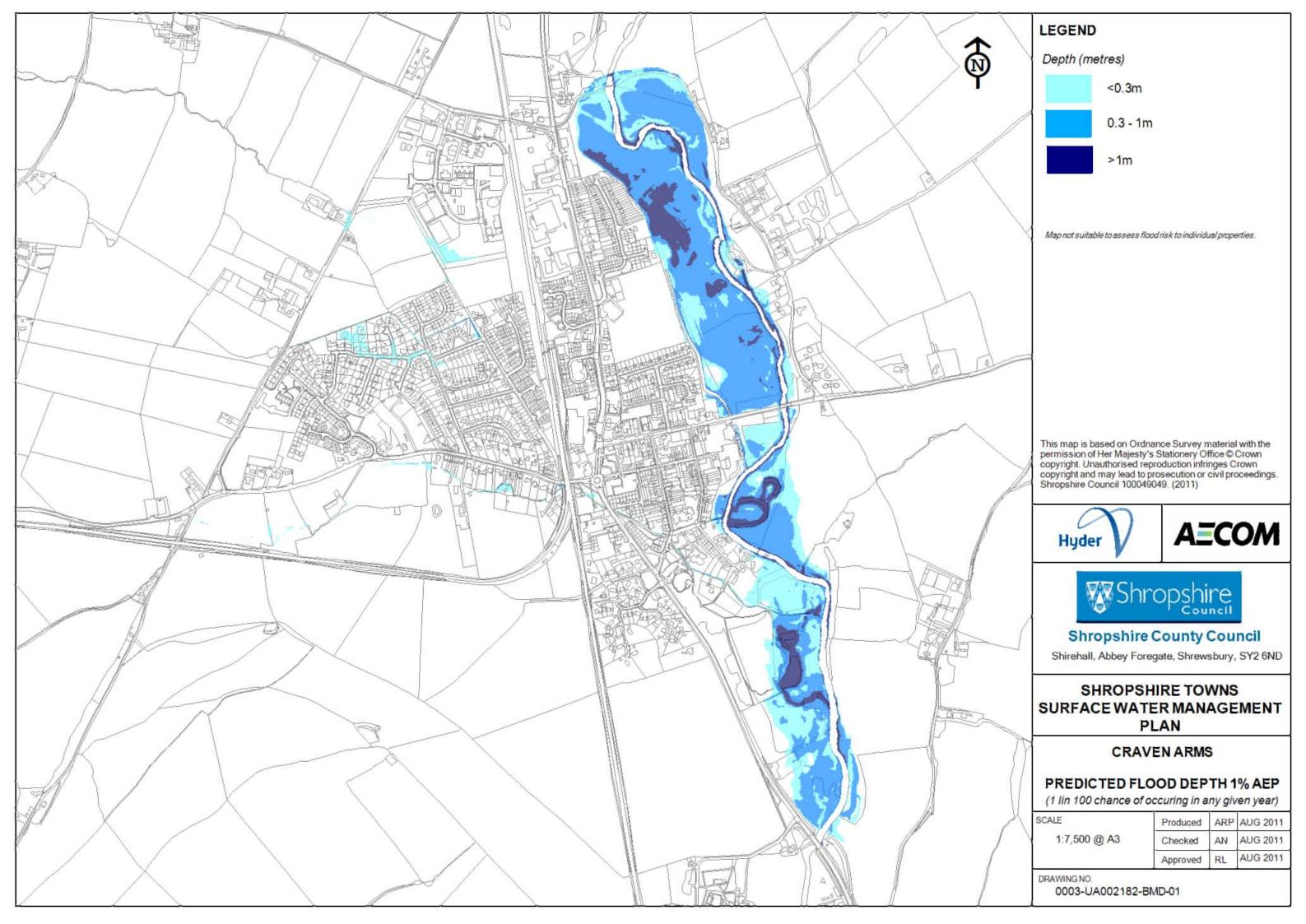
Document Reference	Source of Data	Data Flag (See Section 5.1)	Data Quality Score (See Section 5.1.2)	Incoming Data Supplied
INC040	Environment Agency	Partner Organisation	2	2 nd Generation Surface Water Maps (FRMfSW – 30 return period maps)
INC041	Environment Agency	Partner Organisation	1	2 nd Generation Surface Water Maps (FRMfSW – 200 return period maps)
INC042	Severn Trent Water	Partner Organisation	2	Hydrological & Hydraulic Study of Priorslee Reservoir – October 2010
INC043	Shropshire Council	Local Authority	2	Drawing & Photos of Church Stretton Town Culvert from archives
INC044	Surveyors	External Data Provider	1	Survey of Wesley Brook and Silvermere lake (2010 – 2011)
INC045	Surveyors	External Data Provider	1	CCTV survey of culverts in the Three Towns (2010 – 2011)
INC046	Surveyors	External Data Provider	1	Survey of watercourses in Church Stretton (2010 – 2011)
INC047	Surveyors	External Data Provider	1	Survey of watercourses in Craven Arms (2010 – 2011)
INC048	Natural England	External Data Provider	1	GIS mapping of the Environmental Sites & Receptors
INC049	Environment Agency	Partner Organisation	2	Planned improvements to Flood Warning Services in Midlands West area – Including the Wesley Brook in Shifnal
INC050	Shropshire Council	Local Authority	2	Drawing of new Silvermere Pond high level outfall and culvert
INC051	Shropshire Council	Local Authority	2	Additional topographic and channel survey of watercourse around Park Lane, Shifnal
INC052	Shropshire Council	Local Authority	2	Additional topographic and channel survey of watercourse around Aston Road, Shifnal
INC053	Shropshire Council	Local Authority	2	Details of current sewer re-lining being undertaken in Church Stretton
INC054	Shropshire Council	Local Authority	2	Update of Flood forum information (February 2011)
INC055	Shropshire Council	Local Authority	2	CCTV of Ludlow Road culverts from the EA
INC056	Shropshire Council	Local Authority	2	South West Shropshire Flood Forum Notes of meeting 16/09/10
INC057	Shropshire Council	Local Authority	2	Shifnal and Albrighton Flood Forum Notes of meeting 16/10/10

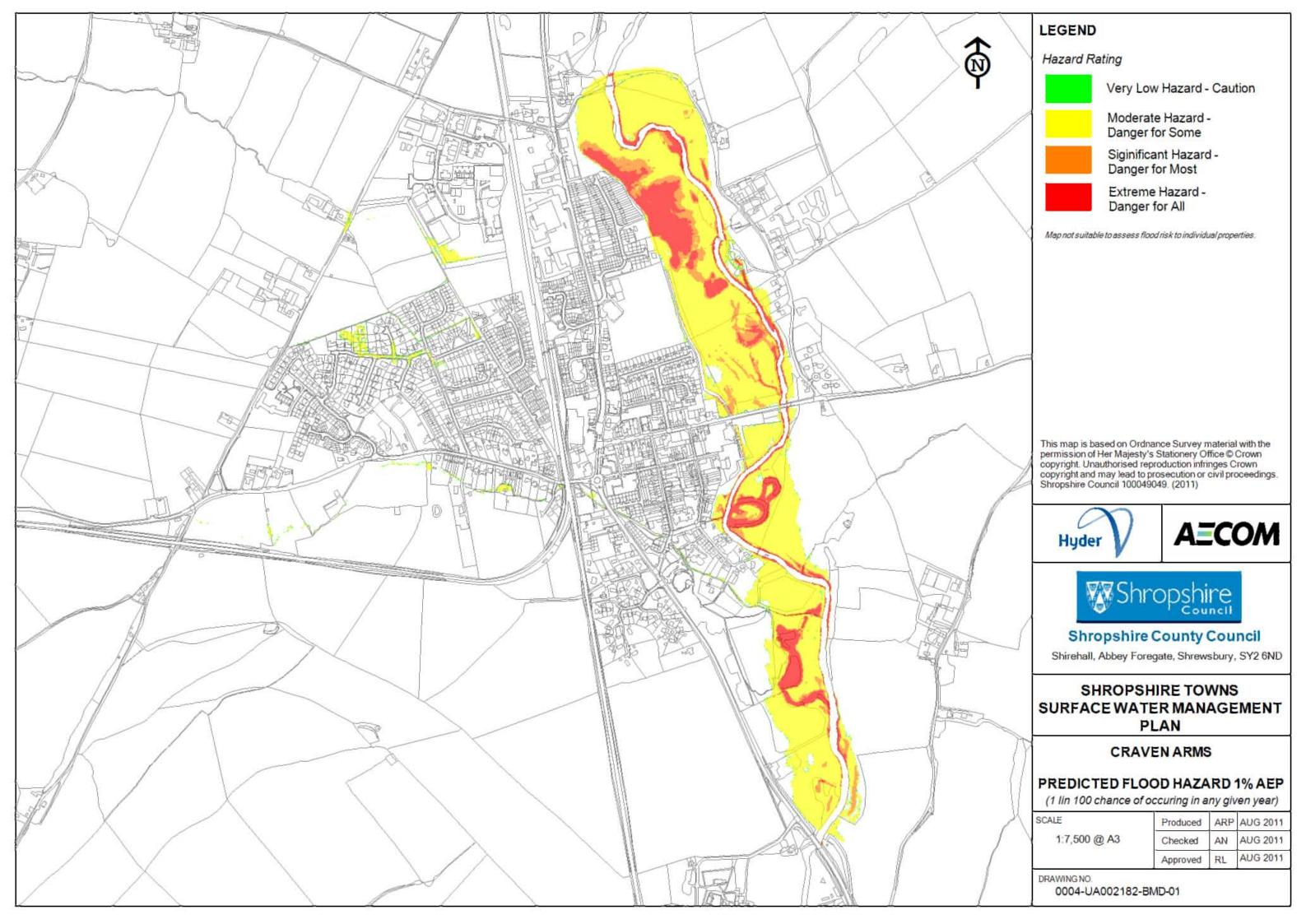
Document	Source of Data	Data Flag	Data Quality Score	Incoming Data Supplied
Reference		(See Section 5.1)	(See Section 5.1.2)	
INC058	Shropshire Council	Local Authority	2	National Order for Surface Water Risk – taken from Envrionment Agency datasets based on Areas Susceptible to Surface water flooding.

Appendix B

Drawings

Flood Depth and Hazard Maps – Baseline





Appendix C Multi Criteria Analysis Data

C1 Type Weightings

Wesley Crescent Total Wet Spot Score 0 Flood Susceptibility Weighting Number in Suggested Multi Maiority MCM Cod Type of use Wetspot Criteria Weighting Social Clas Unity) Basis of weighting Domestic Properties The overall multi-criteria score is ommensurate with an approximation of the number of household units inundated. Detached Semi-Detached AB 1 Flat AB Upper middle and middle class Weighting used in the Multi-Coloured Manual. (Relatively easy to apply and can also be applied separately) Lower middle class Skilled working class Working class and those at the lowest level of subsistence Flood Susceptibility Suggested Multi Criteria Weighting Total Scor Shallow 610 School/College/University/Nursery 620 Surgery/Health Centre - Urban Surgery/Health Centre - Rural Residential / Care Home Fire/Ambulance station Fire (Regional HQ) Fire station (District) Fire station (Local/Retained)
Ambulance station (Regional HQ)
Ambulance Station Police Station (Constabulary HQ) Based upon estimate of relative importance. Police Station (District HQ) Police Station (Local) Hospitals
Large Regional Hospital (>1000 beds) with A&E
Large Regional Hospital (>1000 beds)
Medium Sized Hospital (500 to 1000 beds) with A&E
Large Regional Hospital (500 to 1000 beds) with A&E 660 Based upon approximate number of beds within hospital. Small Hospital (200 to 500 beds) with A&E Small Hospital (200 to 500 beds) Cottage Hospital (Up to 200 beds) with A&E Cottage Hospital (Up to 200 beds) Emergency Response Centre Integrated Pollution Prevention Control IPPC (Active) 911 912 913 914 Waste Licence REGIS Site
Historic Landfill Site
Radioactive RAS Sites (Active Licence) 915 Radioactive RAS Sites (Active Disposal)
921/922 Pumping Station (Foul/SW) - Inline 921/922 Pumping Station (Foul/SW) - Inline
921/922 Pumping Station (Foul/SW) - Small TPS
921/922 Pumping Station (Foul/SW) - Trunk TPS
931 Pumping Station (Potable Water)
840 Wastewater Treatment Works
932 Water Treatment 932 Water Treatment Works Oil & Gas Refineries 933 934 935 936 Power Stations Telephone Exchange (High Street) Shop 211 Superstore/Hypermarket Retail Warehouse 213 214 215 216 217 Showroom Kiosk Outdoor market Indoor Market
Vehicle Repair Garage
Petrol Filling Station
Car Showroom 218 221 222 223 224 231 Plant Hire Hairdressing Salon 232 233 234 235 Betting Shop Laundrette
Pub/Social club/wine bar
Restaurant 236 Café/Food Court Post Office Post Office
Garden Centre
Offices (non specific)
Computer Centres (Hi-Tech)
Bank
Warehouse (including store) 238 310 311 320 410 411 Warehouse Electrica Warehouse Non Frozen
Warehouse Frozen
Land Used for Storage
Road Haulage 412 413 420 430 Hotel 511 512 513 514 515 516 Boarding House Caravan Mobile Caravan Static Self catering Unit Hostel (including prisons) 517 518 519 Bingo hall Theatre/Cinema Beach Hut 521 522 523 Sports Grounds and Playing Fields Sports and Leisure centres 524 525 526 527 Amusement Arcade/Park Football Ground and Stadia Mooring/Wharf/Marina

Swimming Pool

Workshop Factory/Works/Mill

Community Centres/Halls

Extractive/heavy Industry Sewage treatment works Laboratory Dock hereditament Electricity Hereditament

General Commercial National Trust Site English Heritage Listed Buildings Site

630

999

CADW Listed Buildings Site Article 4 Designations		1			0	0	
Article 4 Designations		1	Flood Su	sceptibility	U	U	
	Number in	Suggested Multi	Flood 3d	sceptibility			
	Wetspot	Criteria Weighting	Shallow	Deep	Total Score	MC Score	
Motorway	wetspot	500	Sitatiow	Беер	0	0	
Trunk Road		400			0	0	The MCA for Transport
County Highway		100			0	0	infrastructure is based upon
Priority Route (to Emergency Services Centres or rural communities)		500			0	0	length affected multiplied by
Railway		600			0	0	weighting. The MCA for 50
Metro / Underground Railway		1			0	0	flooding on the M11 flooded
					0	0	depth of between 0.1 and 0
Tramway		1				_	would therefore be 100
National (Footpath or Cycle) Trail		1			0	0	
			Flood Su	sceptibility			
	Number in	Suggested Multi		_			
	Wetspot	Criteria Weighting	Shallow	Deep	Total Score		
Special Area of Conservation (SAC)		25			0	0	
Special Areas of Protection (SPA)		25			0	0	
RAMSAR Site		25			0	0	
Site of Special Scientific Interest (SSSI)		25			0	0	The MCA for Land and Open S
Area of Outstanding Natural Beauty (AONB)		15			0	0	based upon the area affec
National Nature Reserves (NNR)		15			0		multiplied by the weighting. T
County & City Wildlife Site		10			0	0	of weightings has to be consi
County & City Nature Reserve		10			0	0	carefully for this group. For ex
RSBP Reserve		10			0	0	the impact of Surface Wa
WWF Reserve		10			0	0	"Flooding" to wetlands such
Woodland		10			0	0	Norfolk Broads and Wicken Fe
Ancient Woodland, Fens & ESAs (Natural England)		10			0	0	not be consider to be a proble
World Heritage Site		10			0	0	a higher weighting which in
Heritage Coast		10			0	0	that it is detrimental may
English Heritage Battlefield Site		10			0	0	necessarily be valid. SACs, S
National Park		10			0	0	RAMSAR sites may all fall with
County Park		10			0	0	category and if flooding is
Parks and Gardens of Special Historical Interest		10			0	0	consider detrimental they m
Scheduled Ancient Monuments (SAMs)		10			0	0	excluded from the analysis
Grade 1 Agricultural Land		5			0	0	assigning a flood susceptib
Grade 2 Agricultural Land		4			0	0	weighting of 0 if appropria
Grade 3 Agricultural Land		2			0	0	
Grade 4 Agricultural Land		0			0	0	
Grade 5 Agricultural Land		0			0	0	
Non-Agricultural Land		0			0	0	